WILDLIFE AND COUNTRYSIDE ACT 1981

CITY OF BATH DEFINITIVE MAP AND STATEMENT

BATH AND NORTH EAST SOMERSET COUNCIL CITY OF BATH DEFINITIVE MAP AND STATEMENT MODIFICATION ORDER (No. 20 – MOORLANDS, OLDFIELD PARK AND WESTMORELAND) 2023

This Order is made by Bath and North East Somerset Council under section 53(2)(b) of the Wildlife and Countryside Act 1981 ('the Act') because it appears to that authority that the City of Bath Definitive Map and Statement require modification in consequence of the occurrence of an event specified in section 53(3)(c)(i), namely, the discovery by the authority of evidence which (when considered with all other relevant evidence available to them) shows that rights of way which are not shown in the map and statement subsist or are reasonably alleged to subsist over land in the area to which the map relates, being rights of way such that the land over which the rights subsist are public paths and an event specified in section 53(3)(c)(iii) namely, the discovery by the authority of evidence which (when considered with all other relevant evidence available to them) shows that any other particulars contained in the map and statement require modification.

The authority has consulted with every local authority whose area includes the land to which the Order relates. The Bath and North East Somerset Council hereby order that:

- 1. For the purposes of this Order the relevant date is 12th January 2023.
- 2. The City of Bath Definitive Map and Statement shall be modified as described in Part I and Part II of the Schedule and shown on the maps attached to the Order.
- 3. This Order shall take effect on the date it is confirmed and may be cited as the Bath and North East Somerset Council City of Bath Definitive Map and Statement Modification Order (No. 20 Moorlands, Oldfield Park and Westmoreland) 2023.

Given under the Common Seal of the Bath and North East Somerset Council on the 9th day of March 2023.

13127

The COMMON SEAL of the BATH AND NORTH EAST SOMERSET COUNCIL was hereunto affixed in the presence of:-

Authorised signatory

In pursuance of its powers conferred by Schedule 15 to the Wildlife and Countryside Act 1981, the authority hereby confirms the foregoing order

The COMMON SEAL of the BATH AND NORTH EAST SOMERSET COUNCIL was hereunto affixed this just day of May 2023 in the presence of:-



SCHEDULE

PART I

Modification of Definitive Map

Description of paths or ways to be added

BC33/10

A public footpath commencing at a junction with Ashford Road at Grid Reference ST 7379 6368 (Point A on the Map, numbered Part 1, attached to this Order) and proceeding in a generally east-north-easterly direction for approximately 36 metres to steps at Grid Reference ST 7383 6370 (Point B on the Order Map). The footpath continues down the steps for approximately 1 metre to Cotswold Road at Grid Reference ST 7383 6370 (Point C on the Order Map).

BC33/11

A public footpath commencing at a junction with Moorfields Road at Grid Reference ST 7397 6356 (Point A on the Map, numbered Part 2, attached to this Order) and proceeding in a generally north-north-easterly direction for approximately 2 metres to bollards at Grid Reference ST 7397 6356 (Point B on the Order Map). The footpath continues for approximately 85 metres to bollards at Grid Reference ST 7401 6364 (Point C on the Order Map). The footpath continues for approximately 3 metres to Cotswold Road at Grid Reference ST 7401 6364 (Point D on the Order Map).

BC33/12

A public footpath commencing at a junction with Hazel Grove at Grid Reference ST 7359 6364 (Point A on the Map, numbered Part 3, attached to this Order) and proceeding in a generally easterly direction for approximately 23 metres to Grid Reference ST 7361 6364 (Point B on the Map) and turning in a generally south-easterly direction. The footpath continues for approximately 14 metres to a junction with public footpath BC33/13 at Grid Reference ST 7363 6363 (Point C on the Order Map). The footpath continues for approximately 20 metres to a junction with public footpath BC33/14 at Grid Reference ST 7364 6361 (Point D on the Order Map). The footpath continues for approximately 29 metres to a junction with public footpath BC33/15 at Grid Reference ST 7365 6359 (Point E on the Order Map). The footpath continues for approximately 1 metre to Grid Reference ST 7365 6359 (Point F on the Order Map) and turning in a generally southerly direction. The footpath continues for approximately 65 metres to Moorfields Road at Grid Reference ST 7365 6352 (Point G on the Order Map).

BC33/13

A public footpath commencing at a junction with Hazel Grove at Grid Reference ST 7356 6363 (Point A on the Order Map, numbered Part 4, attached to this Order) and proceeding in a generally south-south-easterly direction for approximately 17 metres through Grid Reference ST 7357 6362 (Point B on the Order Map). The footpath proceeds for approximately 21 metres to Grid Reference ST 7358 6360 (Point C on the Order Map), turning in a generally north-easterly direction. The footpath continues for approximately 50 metres through Grid Reference ST 7362 6363 (Point D

on the Order Map) and continues for approximately 7 metres to public footpath BC33/12 at Grid Reference ST 7363 6363 (Point E on the Order Map).

BC33/14

A public footpath commencing at a junction with public footpath BC33/12 at Grid Reference ST 7364 6361 (Point A on the Order Map, numbered Part 5, attached to this Order) and proceeding in a generally easterly direction for approximately 27 metres to public footpath BC33/15 at Grid Reference ST 7366 6361 (Point B on the Order Map).

BC33/15

A public footpath commencing at a junction with public footpath BC33/12 at Grid Reference ST 7365 6359 (Point A on the Order Map, numbered Part 6, attached to this Order) and proceeding in a generally north-north-easterly direction for approximately 29 metres to a junction with public footpath BC33/14 at Grid Reference ST 7366 6361 (Point B on the Order Map). The footpath continues for approximately 8 metres to Poplar Close at Grid Reference ST 7367 6362 (Point C on the Order Map).

BC33/16

A public footpath commencing at bollards at a junction with The Oval at Grid Reference

ST 7345 6362 (Point A on the Order Map, numbered Part 7, attached to this Order) and proceeding in a generally southerly direction for approximately 36 metres to a barrier at Grid Reference ST 7345 6358 (Point B on the Order Map). The footpath continues for approximately 50 metres to a junction with public footpath BC33/17 at Grid Reference ST 7344 6353 (Point C on the Order Map) and continues for approximately 40 metres to a barrier at Grid Reference ST 7344 6349 (Point D on the Order Map). The footpath continues for approximately 37 metres to The Oval at Grid Reference ST 7344 6346 (Point E on the Order Map).

BC33/17

A public footpath commencing at a junction with Ash Grove at Grid Reference ST 7339 6354 (Point A on the Order Map, numbered Part 8, attached to this Order) and proceeding in a generally easterly direction for approximately 7 metres to a barrier at Grid Reference ST 7340 6354 (Point B on the Order Map). The footpath continues for approximately 43 metres to a junction with public footpath BC33/16 at Grid Reference ST 7344 6353 (Point C on the Order Map) and continues for approximately 42 metres to a barrier at Grid Reference ST 7349 6353 (Point D on the Order Map). The footpath continues for approximately 10 metres to Beech Grove at Grid Reference ST 7350 6353 (Point E on the Order Map).

BC33/18

A public footpath commencing at a junction with Moorfields Road at Grid Reference ST 7371 6345 (Point A on the Order Map, numbered Part 9, attached to this Order) and proceeding in a generally northerly direction for approximately 38 metres to steps at Grid Reference ST 7372 6349 (Point B on the Order Map). The footpath continues down the steps for approximately 2 metres to Grid Reference ST 7372 6349 (Point C on the Order Map). The footpath continues for approximately 34 metres to Moorfields Road at Grid Reference ST 7372 6352 (Point D on the Order Map).

BC33/19

A public footpath commencing at a junction with public footpath BC33/2 at Grid Reference ST 7372 6331 (Point A on the Order Map, numbered Part 10, attached to this Order) and proceeding in a generally northerly direction for approximately 141 metres to Grid Reference ST 7375 6345 (Point B on the Order Map) and turning in a generally westerly direction. The footpath continues for approximately 12 metres to Moorfields Road at Grid Reference ST 7374 6345 (Point C on the Order Map).

BC33/20

A public footpath commencing at barriers at a junction with Elm Grove at Grid Reference ST 7339 6366 (Point A on the Order Map, numbered Part 11, attached to this Order) and proceeding in a generally southerly direction for approximately 31 metres to The Oval at Grid Reference ST 7340 6363 (Point B on the Order Map).

BC33/21

A public footpath commencing at a junction with Monksdale Road at Grid Reference ST 7348 6366 (Point A on the Order Map, numbered Part 12, attached to this Order) and proceeding in a generally easterly direction for approximately 18 metres to Grid Reference ST 7350 6366 (Point B on the Order Map) and turning in a generally northerly direction. The footpath continues for approximately 3 metres to Grid Reference ST 7350 6366 (Point C on the Order Map) and turning in a generally easterly direction. The footpath continues for approximately 9 metres to Grid Reference ST 7351 6366 (Point D on the Order Map) and turning in a generally south-easterly direction. The footpath continues for approximately 50 metres to Hazel Grove at Grid Reference ST 7354 6363 (Point E on the Order Map).

BC33/22

A public footpath commencing at a junction with Poplar Close at Grid Reference ST 7373 6359 and (Point A on the Order Map, numbered Part 13, attached to this Order) proceeding in a generally east-south-easterly direction for approximately 27 metres to a barrier at Grid Reference ST 7376 6359 (Point B on the Order Map) and turning in a generally south-easterly direction. The footpath continues for approximately 17 metres to Grid Reference ST 7377 6357 (Point C on the Order Map) and turning in a generally easterly direction. The footpath continues for approximately 8 metres to Grid Reference ST 7378 6357 (Point D on the Order Map). The footpath continues for approximately 25 metres to Ashford Road at Grid Reference ST 7380 6358 (Point E on the Order Map).

BC34/17

A public footpath commencing at bollards at a junction with Third Avenue at Grid Reference ST 7384 6424 (Point A on the Map, numbered Part 14 attached to this Order) and proceeding in a generally east-north-easterly direction for approximately 22 metres to Grid Reference ST 7386 6424 (Point B on the Order Map) and turning in a generally northerly direction. The footpath continues for approximately 3 metres to Grid Reference ST 7386 6425 (Point C on the Order Map) and turning in a generally east-north-easterly direction. The footpath continues for approximately 17 metres to bollards at Grid Reference ST 7387 6425 (Point D on the Order Map). The footpath continues for approximately 2 metres to Canterbury Road at Grid Reference ST 7388 6425 (Point E on the Order Map).

BC34/18

A public footpath commencing at a junction with Third Avenue at Grid Reference ST 7386 6417 (Point A on the Map, numbered Part 15, attached to this Order) and proceeding in a generally east-north-easterly direction for approximately 33 metres to Canterbury Road at Grid Reference ST 7389 6418. (Point B on the Order Map).

BC34/19

A public footpath commencing at a junction with Canterbury Road at Grid Reference ST 7390 6417 (Point A on the Map, numbered Part 16, attached to this Order) and proceeding in a generally southerly direction for approximately 27 metres to Grid Reference ST 7391 6415 (Point B on the Order Map) and turning in a generally east-south-easterly direction. The footpath continues for approximately 73 metres to a junction with Second Avenue at Grid Reference ST 7398 6412 (Point D on the Order Map).

BC34/20

A public footpath commencing at a junction with Beckhampton Road at Grid Reference ST 7381 6413 (Point A on the Map, numbered Part 17, attached to this Order) and proceeding in a generally east-north-easterly direction for approximately 23 metres to Grid Reference ST 7383 6413 (Point B on the Map) and turning in a generally north-easterly direction. The footpath continues for approximately 3 metres to Grid Reference ST 7383 6413 (Point C on the Map) and turning in a generally east-north-easterly direction. The footpath continues for approximately 31 metres to a junction with Third Avenue at Grid Reference ST 7386 6414 (Point D on the Map).

BC43/11

A public footpath commencing at a junction with public footpath BC43/9 at Grid Reference ST 7420 6381 (Point A on the Map, numbered Part 18, attached to this Order) and proceeding in a generally easterly direction for approximately 6 metres to Grid Reference ST 7420 6381 (Point B on the Order Map) and turning in a generally north-north-easterly direction. The footpath continues for approximately 61 metres to Bloomfield Avenue at Grid Reference ST 7424 6386 (Point C on the Order Map).

BC43/12

A public footpath commencing at a junction with Egerton Road at Grid Reference ST 7423 6358 (Point A on the Map, numbered Part 19, attached to this Order) and proceeding in a generally north-north-easterly direction for approximately 43 metres to bollards at Grid Reference ST 7425 6324 (Point B on the Order Map). The footpath continues for approximately 30 metres to bollards at Maple Grove at Grid Reference ST 7426 6365 (Point C on the Order Map).

BC43/13

A public footpath commencing at bollards at a junction with Moorfields Road at Grid Reference ST 7401 6355 (Point A on the Map, numbered Part 20, attached to this Order) and proceeding in a generally north-north-easterly direction for approximately 92 metres to bollards at Grid Reference ST 7404 6364 (Point B on the Order Map). The footpath continues for approximately 3 metres to Cotswold Road at Grid Reference ST 7404 6364 (Point C on the Order Map).

BC43/14

A public footpath commencing at a junction with Westfield Close at Grid Reference ST 7425 6318 (Point A on the Order Map, numbered Part 21, attached to this Order) and proceeding in a generally north-easterly direction for approximately 10 metres to Grid Reference ST 7426 6318 (Point B on the Order Map) and turning in a generally south-easterly direction. The footpath continues for approximately 3 metres to barriers at Grid Reference ST 7426 6318 (Point C on the Order Map). The footpath continues for approximately 55 metres to Bloomfield Road at Grid Reference ST 7430 6314 (Point D on the Order Map).

Variation of particulars of path or way

A new statement for BC33/10 shall be recorded as follows:

Status: Footpath

Length: Approximately 37 metres

Ward / Parish: Moorlands

Width: Varies between 1.8 metres – 2.3 metres, as shown shaded grey on the map numbered Part 1 included in the Bath and

North East Somerset Council, City of Bath Definitive Map and Statement Modification Order

(No.20 – Moorlands, Oldfield Park and Westmoreland) 2023.

Limitations: None

Description of Route				
From General Direction To				
County Road or Right of Way	Grid Reference		County Road or Right of Way	Grid Reference
Ashford Road	ST 7379 6368	ENE	Cotswold Road	ST 7383 6370

General Description:

A public footpath commencing at a junction with Ashford Road at Grid Reference ST 7379 6368 and proceeding in a generally east-north-easterly direction for approximately 36 metres to steps at Grid Reference ST 7383 6370. The footpath continues down the steps for approximately 1 metre to Cotswold Road at Grid Reference ST 7383 6370.

Variation of particulars of path or way

A new statement for BC33/11 shall be recorded as follows:

Status: Footpath

Length: Approximately 90 metres

Ward / Parish: Moorlands

Width: Varies between 3.0 metres – 5.5 metres, as shown shaded grey on the map numbered Part 2 included in the Bath and

North East Somerset Council, City of Bath Definitive Map and Statement Modification Order

(No.20 – Moorlands, Oldfield Park and Westmoreland) 2023.

Limitations: The right of the landowner to erect and maintain bollards at Grid Reference ST 7397 6356 and at Grid Reference

ST 7401 6364.

Description of Route				
From General Direction To				
County Road or Right of Way	Grid Reference		County Road or Right of Way	Grid Reference
Moorfields Road	ST 7397 6356	NNE	Cotswold Road	ST 7401 6364

General Description:

A public footpath commencing at a junction with Moorfields Road at Grid Reference ST 7397 6356 and proceeding in a generally north-north-easterly direction for approximately 2 metres to bollards at Grid Reference ST 7397 6356. The footpath continues for approximately 85 metres to bollards at Grid Reference ST 7401 6364. The footpath continues for approximately 3 metres to Cotswold Road at Grid Reference ST 7401 6364.

Variation of particulars of path or way

A new statement for BC33/12 shall be recorded as follows:

Status: Footpath

Length: Approximately 152 metres

Ward / Parish: Moorlands

Width: 1.8 metres, as shown on the map numbered Part 3 included in the Bath and North East Somerset Council, City of Bath

Definitive Map and Statement Modification Order (No.20 – Moorlands, Oldfield Park and Westmoreland) 2023.

Limitations: None

Description of Route				
From General Direction To				
County Road or Right of Way	Grid Reference		County Road or Right of Way	Grid Reference
Hazel Grove	ST 7359 6364	SSE	Moorfields Road	ST 7365 6352

General Description:

A public footpath commencing at a junction with Hazel Grove at Grid Reference ST 7359 6364 and proceeding in a generally easterly direction for approximately 23 metres to Grid Reference ST 7361 6364 and turning in a generally south-easterly direction. The footpath continues for approximately 14 metres to a junction with public footpath BC33/13 at Grid Reference ST 7363 6363. The footpath continues for approximately 20 metres to a junction with public footpath BC33/14 at Grid Reference ST 7364 6361. The footpath continues for approximately 29 metres to a junction with public footpath BC33/15 at Grid Reference ST 7365 6359. The footpath continues for approximately 1 metre to Grid Reference ST 7365 6359 and turning in a generally southerly direction. The footpath continues for approximately 65 metres to Moorfields Road at Grid Reference ST 7365 6352.

Variation of particulars of path or way

A new statement for BC33/13 shall be recorded as follows:

Status: Footpath

Length: Approximately 95 metres

Ward / Parish: Moorlands

Width: 1.8 metres between Grid References ST 7356 6363 and ST 7357 6362 and between Grid References

ST 7362 6363 and ST 7363 6363. Varies between 1.3 metres – 1.6 metres, as shown shaded grey on the map

numbered Part 4 included in the Bath and North East Somerset Council, City of Bath Definitive Map and Statement

Modification Order (No.20 – Moorlands, Oldfield Park and Westmoreland) 2023.

Limitations: None

Description of Route				
From General Direction To				
County Road or Right of Way	Grid Reference		County Road or Right of Way	Grid Reference
Hazel Grove	ST 7356 6363	E	Public footpath BC33/12	ST 7363 6363

General Description:

A public footpath commencing at a junction with Hazel Grove at Grid Reference ST 7356 6363 and proceeding in a generally south-south-easterly direction for approximately 17 metres through Grid Reference ST 7357 6362. The footpath proceeds for approximately 21 metres to Grid Reference ST 7358 6360, turning in a generally north-easterly direction. The footpath continues for approximately 50 metres through Grid Reference ST 7362 6363 and continues for approximately 7 metres to public footpath BC33/12 at Grid Reference ST 7363 6363.

Variation of particulars of path or way

A new statement for BC33/14 shall be recorded as follows:

Status: Footpath

Length: Approximately 27 metres

Ward / Parish: Moorlands

Width: 1.8 metres between Grid References ST 7364 6361 and ST 7366 6361 as shown on the map numbered Part 5 included

in the Bath and North East Somerset Council, City of Bath Definitive Map and Statement Modification Order

(No.20 – Moorlands, Oldfield Park and Westmoreland) 2023.

Limitations: None

Description of Route				
From General Direction To				
County Road or Right of Way	Grid Reference		County Road or Right of Way	Grid Reference
Public footpath BC33/12	ST 7364 6361	E	Public footpath BC33/15	ST 7366 6361

General Description:

A public footpath commencing at a junction with public footpath BC33/12 at Grid Reference ST 7364 6361 and proceeding in a generally easterly direction for approximately 27 metres to public footpath BC33/15 at Grid Reference ST 7366 6361.

Variation of particulars of path or way

A new statement for BC33/15 shall be recorded as follows:

Status: Footpath

Length: Approximately 37 metres

Ward / Parish: Moorlands

Width: 1.8 metres between Grid References ST 7365 6359 and ST 7367 6362 as shown on the map numbered Part 6 included

in the Bath and North East Somerset Council, City of Bath Definitive Map and Statement Modification Order

(No.20 - Moorlands, Oldfield Park and Westmoreland) 2023.

Limitations: None

Description of Route				
From General Direction To				
County Road or Right of Way	Grid Reference		County Road or Right of Way	Grid Reference
Public footpath BC33/12	ST 7365 6359	NNE	Poplar Close	ST 7367 6362

General Description:

A public footpath commencing at a junction with public footpath BC33/12 at Grid Reference ST 7365 6359 and proceeding in a generally north-north-easterly direction for approximately 29 metres to a junction with public footpath BC33/14 at Grid Reference ST 7366 6361. The footpath continues for approximately 8 metres to Poplar Close at Grid Reference ST 7367 6362.

Variation of particulars of path or way

A new statement for BC33/16 shall be recorded as follows:

Status: Footpath

Length: Approximately 163 metres

Ward / Parish: Moorlands

Width: Varies between 1.6 metres – 1.8 metres, as shown shaded grey on the map numbered Part 7 included in the Bath and

North East Somerset Council, City of Bath Definitive Map and Statement Modification Order (No.20 – Moorlands, Oldfield Park and Westmoreland) 2023. 1.8 metres between Grid References ST 7345 6358

and ST 7344 6346.

Limitations: The right of the landowner to erect and maintain bollards at Grid Reference ST 7345 6362. The right of the landowner to

erect and maintain barriers at Grid Reference ST 7345 6358 and at Grid Reference ST 7344 6349.

Description of Route				
From General Direction To				
County Road or Right of Way	Grid Reference		County Road or Right of Way	Grid Reference
The Oval	ST 7345 6362	S	The Oval	ST 7344 6346

General Description:

A public footpath commencing at bollards at a junction with The Oval at Grid Reference ST 7345 6362 and proceeding in a generally southerly direction for approximately 36 metres to a barrier at Grid Reference ST 7345 6358. The footpath continues for approximately 50 metres to a junction with Public footpath BC33/17 at Grid Reference ST 7344 6353 and continues for approximately 40 metres to a barrier at Grid Reference ST 7344 6349. The footpath continues for approximately 37 metres to The Oval at Grid Reference ST 7344 6346.

Variation of particulars of path or way

A new statement for BC33/17 shall be recorded as follows:

Status: Footpath

Length: Approximately 102 metres

Ward / Parish: Moorlands

Width: 1.8 metres between Grid References ST 7339 6354 and ST 7350 6353; 2.2 metres between Grid References

ST 7350 6353 and ST 7350 6353, as shown on the map numbered Part 8 included in the Bath and North East Somerset

Council, City of Bath Definitive Map and Statement Modification Order (No.20 - Moorlands, Oldfield Park and

Westmoreland) 2023.

Limitations: The right of the landowner to erect and maintain barriers at Grid Reference ST 7340 6354 and at Grid Reference

ST 7349 6353.

Description of Route				
From		General Direction	То	
County Road or Right of Way	Grid Reference		County Road or Right of Way	Grid Reference
Ash Grove	ST 7339 6354	E	Beech Grove	ST 7350 6353

General Description:

A public footpath commencing at a junction with Ash Grove at Grid Reference ST 7339 6354 and proceeding in a generally easterly direction for approximately 7 metres to a barrier at Grid Reference ST 7340 6354. The footpath continues for approximately 43 metres to a junction with public footpath BC33/16 at Grid Reference ST 7344 6353 and continues for approximately 42 metres to a barrier at Grid Reference ST 7349 6353. The footpath continues for approximately 10 metres to Beech Grove at Grid Reference ST 7350 6353.

Variation of particulars of path or way

A new statement for BC33/18 shall be recorded as follows:

Status: Footpath

Length: Approximately 74 metres

Ward / Parish: Moorlands

Width: Varies between 1.4 metres – 3.8 metres, as shown shaded grey on the map numbered Part 9 included in the Bath and

North East Somerset Council, City of Bath Definitive Map and Statement Modification Order

(No.20 - Moorlands, Oldfield Park and Westmoreland) 2023.

Limitations: None

Description of Route				
From General Direction To				
County Road or Right of Way	Grid Reference		County Road or Right of Way	Grid Reference
Moorfields Road	ST 7371 6345	N	Moorfields Road	ST 7372 6352

General Description:

A public footpath commencing at a junction with Moorfields Road at Grid Reference ST 7371 6345 and proceeding in a generally northerly direction for approximately 38 metres to steps at Grid Reference ST 7372 6349. The footpath continues down the steps for approximately 2 metres to Grid Reference ST 7372 6349. The footpath continues for approximately 34 metres to Moorfields Road at Grid Reference ST 7372 6352.

Variation of particulars of path or way

A new statement for BC33/19 shall be recorded as follows:

Status: Footpath

Length: Approximately 153 metres

Ward / Parish: Moorlands

Width: 1.8 metres between Grid References ST 7372 6331 and ST 7375 6345 and 2.2 metres between Grid References

ST 7375 6345 and ST 7374 6345, as shown on the map numbered Part 10 included in the Bath and North East

Somerset Council, City of Bath Definitive Map and Statement Modification Order

(No.20 - Moorlands, Oldfield Park and Westmoreland) 2023.

Limitations: None

Description of Route					
From General Direction To					
County Road or Right of Way	Grid Reference		County Road or Right of Way	Grid Reference	
Public footpath BC33/2	ST 7372 6331	N	Moorfields Road	ST 7374 6345	

General Description:

A public footpath commencing at a junction with public footpath BC33/2 at Grid Reference ST 7372 6331 and proceeding in a generally northerly direction for approximately 141 metres to Grid Reference ST 7375 6345 and turning in a generally westerly direction. The footpath continues for approximately 12 metres to Moorfields Road at Grid Reference ST 7374 6345.

Variation of particulars of path or way

A new statement for BC33/20 shall be recorded as follows:

Status: Footpath

Length: Approximately 31 metres

Ward / Parish: Moorlands

Width: Varies between 1.5 metres – 2.0 metres, as shown shaded grey on the map numbered Part 11 included in the Bath and

North East Somerset Council, City of Bath Definitive Map and Statement Modification Order

(No.20 – Moorlands, Oldfield Park and Westmoreland) 2023.

Limitations: The right of the landowner to erect and maintain barriers at Grid Reference ST 7339 6366.

Description of Route				
From General Direction To				
County Road or Right of Way	Grid Reference		County Road or Right of Way	Grid Reference
Elm Grove	ST 7339 6366	S	The Oval	ST 7340 6363

General Description:

A public footpath commencing at barriers at a junction with Elm Grove at Grid Reference ST 7339 6366 and proceeding in a generally southerly direction for approximately 31 metres to The Oval at Grid Reference ST 7340 6363.

Variation of particulars of path or way

A new statement for BC33/21 shall be recorded as follows:

Status: Footpath

Length: Approximately 80 metres

Ward / Parish: Moorlands

Width: Varies between 1.3 metres and 1.8 metres, as shown shaded on the map numbered Part 12 included in the Bath and

North East Somerset Council, City of Bath Definitive Map and Statement Modification Order

(No.20 - Moorlands, Oldfield Park and Westmoreland) 2023.

Limitations: None

Description of Route				
From General Direction To				
County Road or Right of Way	Grid Reference		County Road or Right of Way	Grid Reference
Monksdale Road	ST 7348 6366	ESE	Hazel Grove	ST 7354 6363

General Description:

A public footpath commencing at a junction with Monksdale Road at Grid Reference ST 7348 6366 and proceeding in a generally easterly direction for approximately 18 metres to Grid Reference ST 7350 6366 and turning in a generally northerly direction. The footpath continues for approximately 3 metres to Grid Reference ST 7350 6366 and turning in a generally easterly direction. The footpath continues for approximately 9 metres to Grid Reference ST 7351 6366 and turning in a generally south-easterly direction. The footpath continues for approximately 50 metres to Hazel Grove at Grid Reference ST 7354 6363.

Variation of particulars of path or way

A new statement for BC33/22 shall be recorded as follows:

Status: Footpath

Length: Approximately 77 metres

Ward / Parish: Moorlands

Width: Varies between 1.5 metres and 2.6 metres, as shown shaded grey on the map numbered Part 13 included in the Bath

and North East Somerset Council, City of Bath Definitive Map and Statement Modification Order (No.20 – Moorlands, Oldfield Park and Westmoreland) 2023. 1.8 metres between Grid References ST 7376 6359

and ST 7380 6358

Limitations: The right of the landowner to erect and maintain barriers at Grid Reference ST 7376 6359.

Description of Route				
From General Direction To				
County Road or Right of Way	Grid Reference		County Road or Right of Way	Grid Reference
Poplar Close	ST 7373 6359	ESE	Ashford Road	ST 7380 6358

General Description:

A public footpath commencing at a junction with Poplar Close at Grid Reference ST 7373 6359 and proceeding in a generally east-south-easterly direction for approximately 27 metres to a barrier at Grid Reference ST 7376 6359 and turning in a generally south-easterly direction. The footpath continues for approximately 17 metres to Grid Reference ST 7377 6357 and turning in a generally easterly direction. The footpath continues for approximately 8 metres to Grid Reference ST 7378 6357. The footpath continues for approximately 25 metres to Ashford Road at Grid Reference ST 7380 6358.

Variation of particulars of path or way

A new statement for BC34/17 shall be recorded as follows:

Status: Footpath

Length: Approximately 44 metres

Ward / Parish: Oldfield Park

Width: Varies between 3.0 metres – 3.4 metres, as shown shaded grey on the map numbered Part 14 included in the Bath and

North East Somerset Council, City of Bath Definitive Map and Statement Modification Order

(No.20 - Moorlands, Oldfield Park and Westmoreland) 2023.

Limitations: The right of the landowner to erect and maintain bollards at Grid Reference ST 7384 6424 and at Grid Reference

ST 7387 6425.

Description of Route				
From General Direction To				
County Road or Right of Way	Grid Reference		County Road or Right of Way	Grid Reference
Third Avenue	ST 7384 6424	ENE	Canterbury Road	ST 7388 6425

General Description:

A public footpath commencing at bollards at a junction with Third Avenue at Grid Reference ST 7384 6424 and proceeding in a generally east-north-easterly direction for approximately 22 metres to Grid Reference ST 7386 6424 and turning in a generally northerly direction. The footpath continues for approximately 3 metres to Grid Reference ST 7386 6425 and turning in a generally east-north-easterly direction. The footpath continues for approximately 17 metres to bollards at Grid Reference ST 7387 6425. The footpath continues for approximately 2 metres to Canterbury Road at Grid Reference ST 7388 6425.

Variation of particulars of path or way

A new statement for BC34/18 shall be recorded as follows:

Status: Footpath

Length: Approximately 33 metres

Ward / Parish: Oldfield Park

Width: 1.8 metres between Grid References ST 7386 6417 and ST 7389 6418, as shown on the map numbered

Part 15 included in the Bath and North East Somerset Council, City of Bath Definitive Map and Statement Modification

Order (No.20 – Moorlands, Oldfield Park and Westmoreland) 2023.

Limitations: None

Description of Route				
From General Direction To				
County Road or Right of Way	Grid Reference		County Road or Right of Grid Referen Way	
Third Avenue	ST 7386 6417	ENE	Canterbury Road	ST 7389 6418

General Description:

A public footpath commencing at a junction with Third Avenue at Grid Reference ST 7386 6417 and proceeding in a generally east-north-easterly direction for approximately 33 metres to Canterbury Road at Grid Reference ST 7389 6418.

Variation of particulars of path or way

A new statement for BC34/19 shall be recorded as follows:

Status: Footpath

Length: Approximately 100 metres

Ward / Parish: Oldfield Park

Width: Varies between 2.1 metres – 3.2 metres, as shown shaded grey on the map numbered Part 16 included in the Bath and

North East Somerset Council, City of Bath Definitive Map and Statement Modification Order (No.20 – Moorlands, Oldfield Park and Westmoreland) 2023. 1.8 metres between Grid References ST 7390 6417 and

ST 7391 6415.

Limitations: None

Description of Route				
From General Direction To				
County Road or Right of Way	Grid Reference		County Road or Right of Way	Grid Reference
Canterbury Road	ST 7390 6417	SE	Second Avenue	ST 7398 6412

General Description:

A public footpath commencing at a junction with Canterbury Road at Grid Reference ST 7390 6417 and proceeding in a generally southerly direction for approximately 27 metres to Grid Reference ST 7391 6415 and turning in a generally east-south-easterly direction. The footpath continues for approximately 73 metres to a junction with Second Avenue at Grid Reference ST 7398 6412.

Variation of particulars of path or way

A new statement for BC34/20 shall be recorded as follows:

Status: Footpath

Length: Approximately 57 metres
Ward / Parish: Westmoreland & Oldfield Park

Width: Varies between 0.9 metres – 3.4 metres, as shown shaded grey on the map numbered Part 17 included in the Bath and

North East Somerset Council, City of Bath Definitive Map and Statement Modification Order

(No.20 - Moorlands, Oldfield Park and Westmoreland) 2023.

Limitations: None

Description of Route				
From General Direction To				
County Road or Right of Way	Grid Reference		County Road or Right of Grid Reference Way	
Beckhampton Road	ST 7381 6413	ENE	Third Avenue	ST 7386 6414

General Description:

A public footpath commencing at a junction with Beckhampton Road at Grid Reference ST 7381 6413 and proceeding in a generally east-north-easterly direction for approximately 23 metres to Grid Reference ST 7383 6413 and turning in a generally north-easterly direction. The footpath continues for approximately 3 metres to Grid Reference ST 7383 6413 and turning in a generally east-north-easterly direction. The footpath continues for approximately 31 metres to a junction with Third Avenue at Grid Reference ST 7386 6414.

Variation of particulars of path or way

A new statement for BC43/11 shall be recorded as follows:

Status: Footpath

Length: Approximately 67 metres

Ward / Parish: Moorlands

Width: Varies between 2.2 metres – 4.9 metres, as shown shaded grey on the map numbered Part 18 included in the Bath and

North East Somerset Council, City of Bath Definitive Map and Statement Modification Order

(No.20 - Moorlands, Oldfield Park and Westmoreland) 2023.

Limitations: None

Description of Route				
From General Direction To				
County Road or Right of Way	Grid Reference		County Road or Right of Grid Reference Way	
Public footpath BC43/9	ST 7420 6381	NNE	Bloomfield Avenue	ST 7424 6386

General Description:

A public footpath commencing at a junction with public footpath BC43/9 at Grid Reference ST 7420 6381 and proceeding in a generally easterly direction for approximately 6 metres to Grid Reference ST 7420 6381 and turning in a generally north-north-easterly direction. The footpath continues for approximately 61 metres to Bloomfield Avenue at Grid Reference ST 7424 6386.

Variation of particulars of path or way

A new statement for BC43/12 shall be recorded as follows:

Status: Footpath

Length: Approximately 73 metres

Ward / Parish: Moorlands

Width: Varies between 2.0 metres – 3.8 metres, as shown shaded grey on the map numbered Part 19 included in the Bath and

North East Somerset Council, City of Bath Definitive Map and Statement Modification Order

(No.20 – Moorlands, Oldfield Park and Westmoreland) 2023.

Limitations: The right of the landowner to erect and maintain bollards at Grid Reference ST 7425 6324 and at Grid Reference

ST 7426 6365.

Description of Route				
From General Direction To				
County Road or Right of Way	Grid Reference		County Road or Right of Way	Grid Reference
Egerton Road	ST 7423 6358	NNE	Maple Grove	ST 7426 6365

General Description:

A public footpath commencing at a junction with Egerton Road at Grid Reference ST 7423 6358 and proceeding in a generally north-north-easterly direction for approximately 43 metres to bollards at Grid Reference ST 7425 6324. The footpath continues for approximately 30 metres to bollards at Maple Grove at Grid Reference ST 7426 6365.

Variation of particulars of path or way

A new statement for BC43/13 shall be recorded as follows:

Status: Footpath

Length: Approximately 95 metres

Ward / Parish: Moorlands

Width: Varies between 3.0 metres – 5.5 metres, as shown shaded grey on the map numbered Part 20 included in the Bath and

North East Somerset Council, City of Bath Definitive Map and Statement Modification Order

(No.20 – Moorlands, Oldfield Park and Westmoreland) 2023.

Limitations: The right of the landowner to erect and maintain bollards at Grid Reference ST 7401 6355 and at Grid Reference

ST 7404 6364.

Description of Route				
From General Direction To				
County Road or Right of Way	Grid Reference		County Road or Right of Way	Grid Reference
Moorfields Road	ST 7401 6355	NNE	Cotswold Road	ST 7404 6364

General Description:

A public footpath commencing at bollards at a junction with Moorfields Road at Grid Reference ST 7401 6355 and proceeding in a generally north-north-easterly direction for approximately 92 metres to bollards at Grid Reference ST 7404 6364. The footpath continues for approximately 3 metres to Cotswold Road at Grid Reference ST 7404 6364.

Variation of particulars of path or way

A new statement for BC43/14 shall be recorded as follows:

Status: Footpath

Length: Approximately 68 metres

Ward / Parish: Moorlands

Width: Varies between 1.5 metres and 6.0 metres, as shown shaded on the map numbered Part 21 included in the Bath and

North East Somerset Council, City of Bath Definitive Map and Statement Modification Order

(No.20 - Moorlands, Oldfield Park and Westmoreland) 2023.

Limitations: The right of the landowner to erect and maintain barriers at Grid Reference ST 7426 6318.

Description of Route				
From General Direction To				
County Road or Right of Way	Grid Reference	e County Road or Right of Grid Re		Grid Reference
Westfield Close	ST 7425 6318	SE	Bloomfield Road	ST 7430 6314

General Description:

A public footpath commencing at a junction with Westfield Close at Grid Reference ST 7425 6318 and proceeding in a generally north-easterly direction for approximately 10 metres to Grid Reference ST 7426 6318 and turning in a generally south-easterly direction. The footpath continues for approximately 3 metres to barriers at Grid Reference ST 7426 6318. The footpath continues for approximately 55 metres to Bloomfield Road at Grid Reference ST 7430 6314.

Variation of particulars of path or way

The statement for BC33/2 shall be amended to read as follows:

Path Number: BC33/2

Status: Footpath

Length: Approximately 260m

Ward / Parish: Moorlands

Width: Varies between 1.8m – 3.9m between Grid Reference ST 7367 6328 and Grid Reference ST 7368 6329.

1.8m between Grid Reference ST 7368 6329 and Grid Reference ST 7382 6337.

Varies between 1.8m – 3.5m between Grid Reference ST 7383 6337 and Grid Reference ST 7383 6345.

As shown on Plan number 4 accompanying the Bath & North East Somerset Council (City of Bath) Legal Event Modification

Order 2011.

Description of Route				
From General Direction To				
County Road or Right of Grid Reference Way			County Road or Right of Way	Grid Reference
Englishcombe Lane	ST 7367 6328	NE	Public footpath BC33/3	ST 7383 6345

General Description:

A public footpath running from Englishcombe Lane at Grid Reference ST 7367 6328 in a NNE direction for a distance of approx. 7m to Grid Reference ST 7368 6329 and continuing in a NE direction for a distance of approx. 55m to a junction with public footpath BC33/19 at Grid Reference ST 7372 6331 and continuing for a distance of approx. 107m to the access road at Grid Reference ST 7382 6337. The footpath continues from Grid Reference ST 7383 6337 in a generally N direction for a distance of approx. 91m to where it finishes at a junction with public footpath BC33/3 at Grid Reference ST 7383 6345.

Non Conclusive Evidence	Conclusive Evidential Provisions	
Survey Date : 10/06/04	Conditions and Limitations	Position
Previous Path Number: BQ3 & AQ500	None	
Reason for inclusion:		
<u>Definitive Map Modification Order</u> to be made		
under s53(3)(a)(iii) Wildlife and Countryside Act		
1981. Bath and North East Somerset Council (City		
of Bath) Legal Event Modification Order 2011.		

Variation of particulars of path or way

The statement for BC43/9 shall be amended to read as follows:

Status: Footpath

Length: Approximately 141 metres

Ward / Parish: Moorlands

Width:

Limitations: None

Description of Route				
From General Direction To				
County Road or Right of Way	Grid Reference		County Road or Right of Way	Grid Reference
Durley Park ST 7415 6381 S Durley Park ST 7415 6379				

General Description:

A public footpath commencing at a junction with Durley Park at Grid Reference ST 7415 6381 and proceeding in a generally easterly direction for approximately 28 metres to a junction with public footpath BC43/10 at Grid Reference ST 7417 6381. The footpath continues for approximately 22 metres to Grid Reference ST 7420 6381 and turning in a generally east-south-easterly direction. The footpath continues for approximately 4 metres to a junction with public footpath BC43/11 at Grid Reference ST 7420 6381 and turning in a generally southerly direction. The footpath continues for approximately 25 metres to Grid Reference ST 7420 6379 and turning in a generally westerly direction. The footpath continues for approximately 2 metres to Grid Reference ST 7420 6378 and turning in a generally westerly direction. The footpath continues for approximately 18 metres to Grid Reference ST 7416 6378 and turning in a generally northerly direction. The footpath continues for approximately 13 metres to Grid Reference ST 7416 6379 and turning in a generally direction. The footpath continues for approximately 13 metres to Grid Reference ST 7416 6379 and turning in a generally direction. The footpath continues for approximately 13 metres to Grid Reference ST 7415 6379.

Previous Path Number: AQ508

Wildlife & Countryside Act 1981

Part 1

Bath & North East Somerset Council

Public Footpath BC33/10 at Moorlands Ward, Bath. City of Bath Definitive Map and Statement Modification Order (No.20 - Moorlands, Oldfield Park and Westmoreland) 2023

Key Footpath to be added to the Definitive Map and Statement.

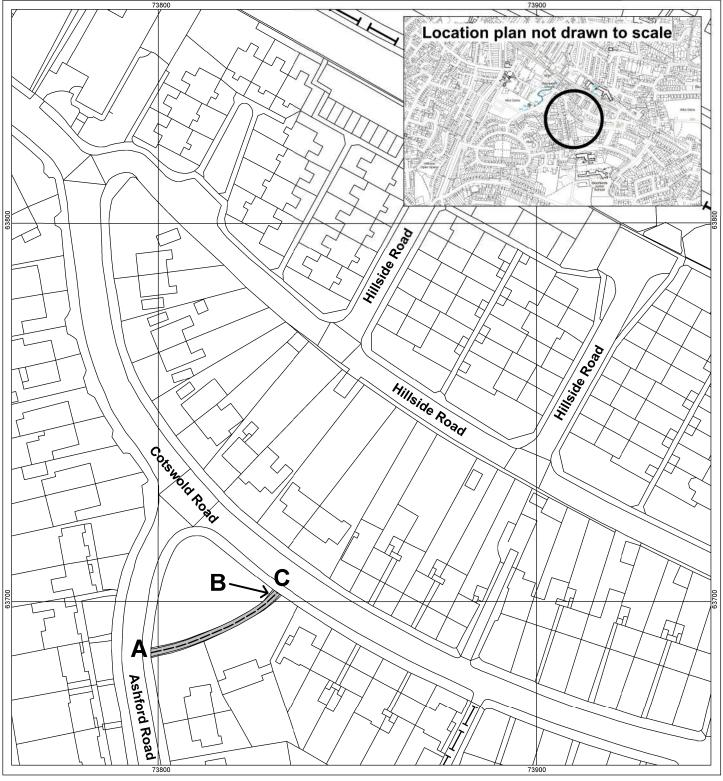
Order Map



The width of the footpath to be recorded is shown shaded and varies between 1.8 metres - 2.3 metres

Scale 1:1000

— — — — — — Unaffected other path



Wildlife & Countryside Act 1981 Part 2

Bath & North East Somerset Council

Public Footpath BC33/11 at Moorlands Ward, Bath. City of Bath Definitive Map and Statement Modification Order (No.20 - Moorlands, Oldfield Park and Westmoreland) 2023

Key Footpath to be added to the Definitive Map and Statement.

Order Map



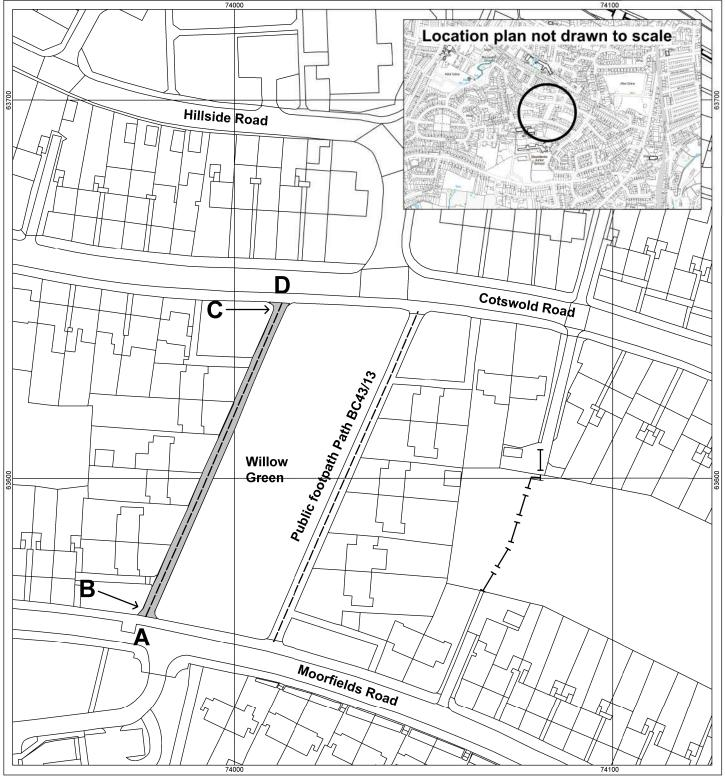
A B C D
ST 7397 6356 ST 7401 6364

The width of the footpath to be recorded is shown shaded and varies between 3.0 metres - 5.5 metres

Scale 1:1000

Other footpaths included in this Order

Unaffected other path



Wildlife & Countryside Act 1981

Part 3

Bath & North East Somerset Council

E

Public Footpath BC33/12 at Moorlands Ward, Bath. City of Bath Definitive Map and Statement Modification Order (No.20 - Moorlands, Oldfield Park and Westmoreland) 2023

Key Footpath to be added to the Definitive Map and Statement.

G

Order Map

N

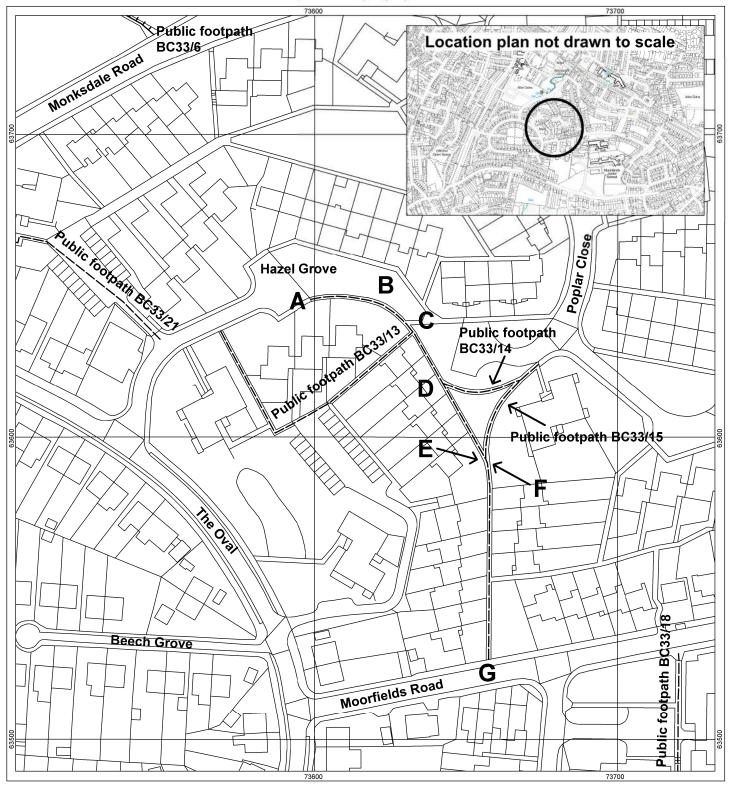
ST 7359 6364 ST 7365 6352

D

The width of the footpath to be recorded is 1.8 metres

Scale 1:1250

Other footpaths included in this Order Public footpath already legally recorded



Wildlife & Countryside Act 1981 Part 4

Bath & North East Somerset Council

Public Footpath BC33/13 at Moorlands Ward, Bath. City of Bath Definitive Map and Statement Modification Order (No.20 - Moorlands, Oldfield Park and Westmoreland) 2023

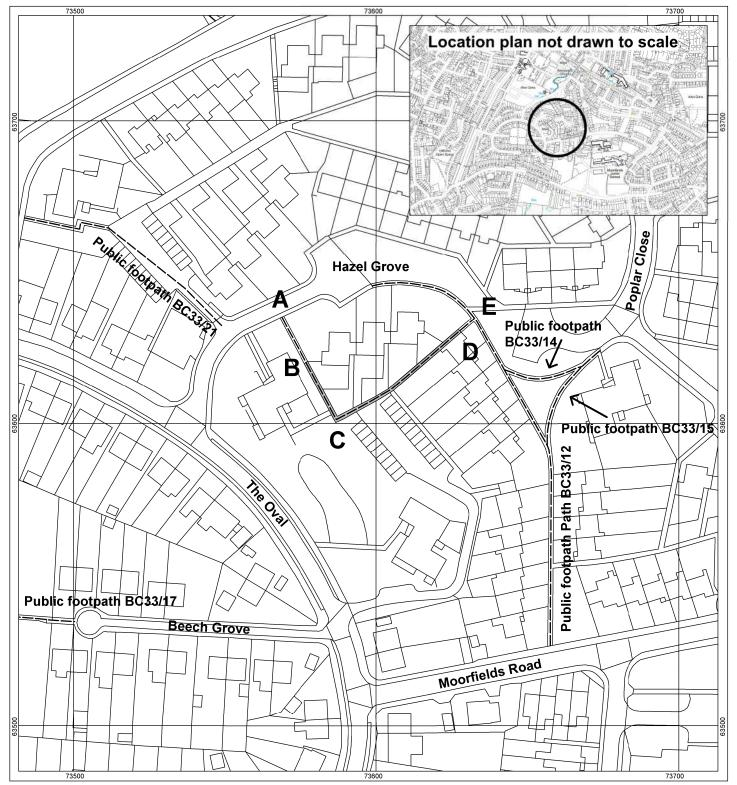
Key Footpath to be added to the Definitive Map and Statement.

Order Map

A B C D E ST 7356 6363 ST 7363 6363 The width of the footpath to be recorded is shown shaded and varies between 1.3 metres - 1.6 metres
Between Points A & B and D & E, the width of the footpath is 1.8 metres

Scale 1:1250

———————— Other footpaths included in this Order



Wildlife & Countryside Act 1981

Part 5

Bath & North East Somerset Council

Public Footpath BC33/14 at Moorlands Ward, Bath. City of Bath Definitive Map and Statement Modification Order (No.20 - Moorlands, Oldfield Park and Westmoreland) 2023

Key Footpath to be added to the Definitive Map and Statement.

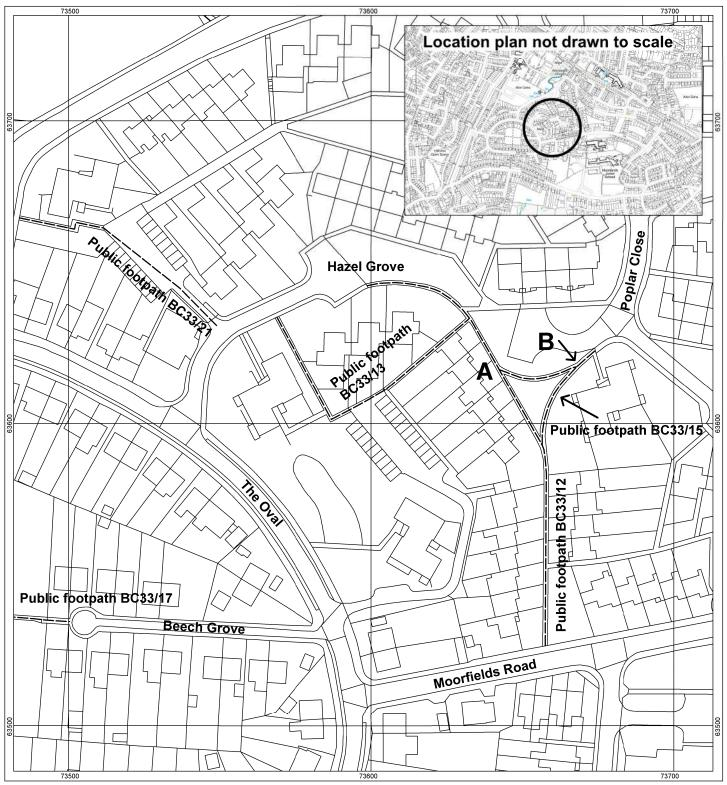
Order Map

В ST 7364 6361 ST 7366 6361

The width of the footpath to be recorded is 1.8 metres between Points A to B

Scale 1:1250

Other footpaths included in this Order



Wildlife & Countryside Act 1981

Part 6

Bath & North East Somerset Council

Public Footpath BC33/15 at Moorlands Ward, Bath. City of Bath Definitive Map and Statement Modification Order (No.20 - Moorlands, Oldfield Park and Westmoreland) 2023

Key Footpath to be added to the Definitive Map and Statement.

C

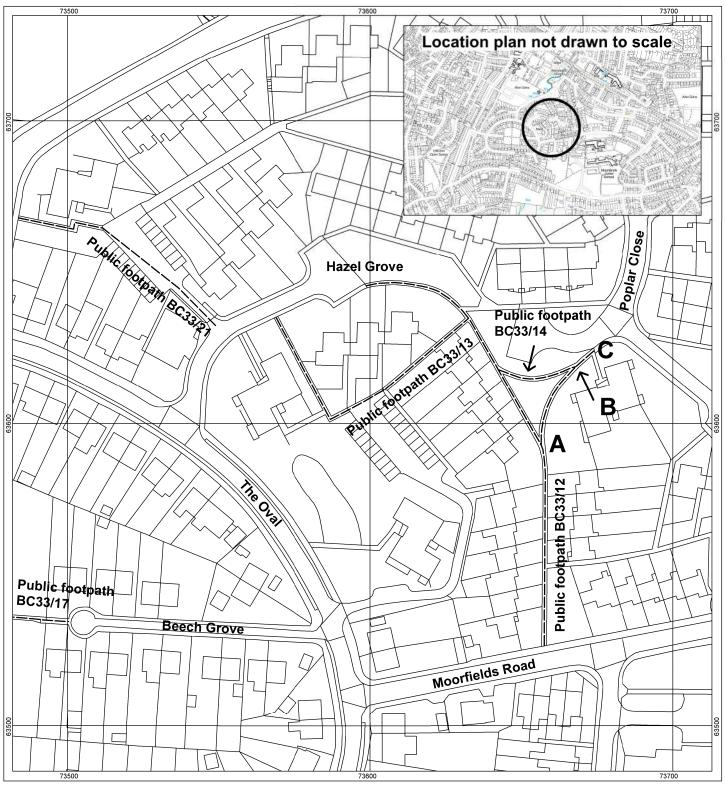
Order Map

В ST 7365 6359 ST 7367 6362

The width of the footpath to be recorded is 1.8 metres between Points A to C

Scale 1:1250

Other footpaths included in this Order

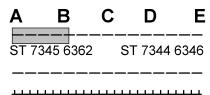


Bath & North East Somerset Council

Public Footpath BC33/16 at Moorlands Ward, Bath. City of Bath Definitive Map and Statement Modification Order (No.20 - Moorldands, Oldfield Park and Westmoreland) 2023

Key Footpath to be added to the Definitive Map and Statement.

Order Map

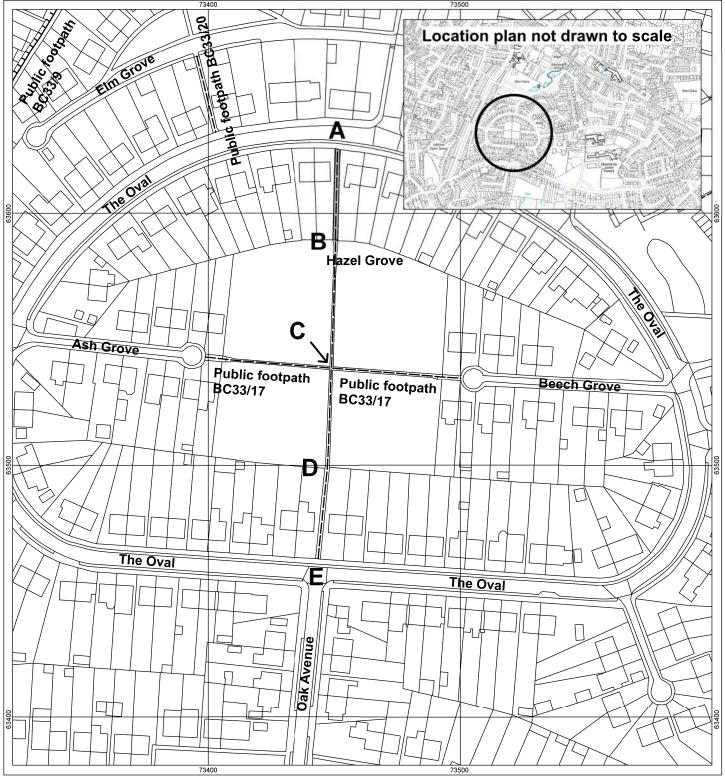


The width of the footpath to be recorded is shown shaded and varies between 1.6 metres to 1.8 metres

Between Points B and E the width of the footpath is 1.8 metres

Scale 1:1500

Other footpaths included in this Order



Part 8

Bath & North East Somerset Council

Public Footpath BC33/17 at Moorlands Ward, Bath. City of Bath Definitive Map and Statement Modification Order (No.20 - Moorlands, Oldfield Park and Westmoreland) 2023

Key Footpath to be added to the Definitive Map and Statement.

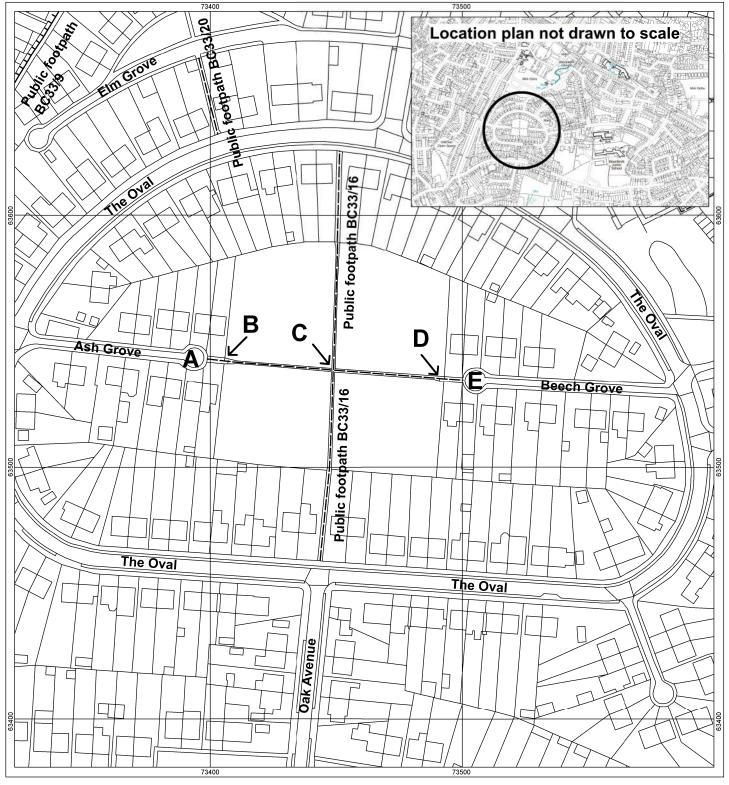
Order Map

A B C D E----ST 7339 6354 ST 7350 6353

Between Points A and B the width of the footpath is 2.2 metres Between Points B and E the width of the footpath is 1.8 metres

Scale 1:1500

Other footpaths included in this Order



Part 9

Bath & North East Somerset Council

Public Footpath BC33/18 at Moorlands Ward, Bath. City of Bath Definitive Map and Statement Modification Order (No.20 - Moorlands, Oldfield Park and Westmoreland) 2023

Key Footpath to be added to the Definitive Map and Statement.

Order Map

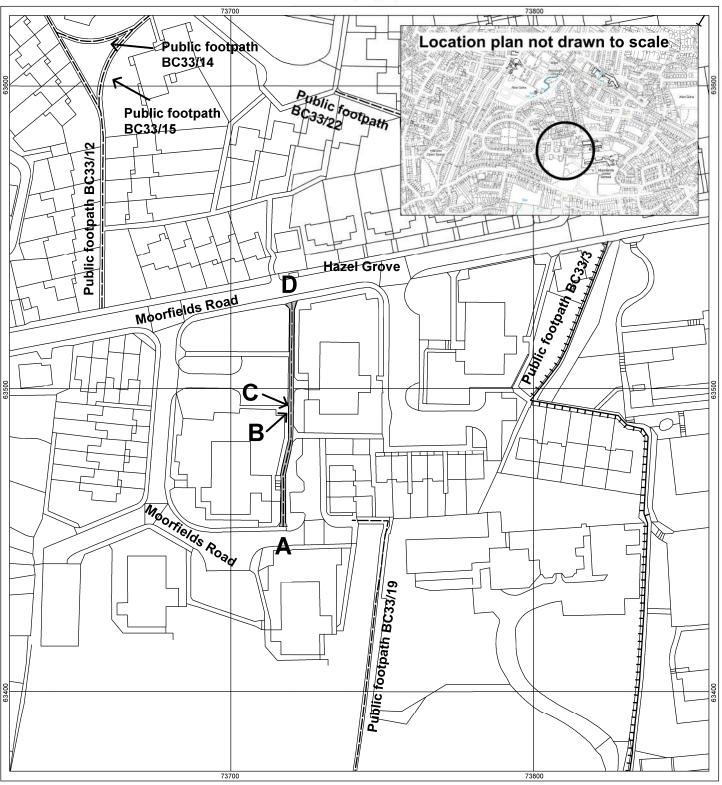


A B C D
ST 7371 6345 ST 7372 6352

The width of the footpath to be recorded is shown shaded and varies between 1.4 metres - 3.8 metres

Scale 1:1250

Other footpaths included in this Order



Bath & North East Somerset Council

Public Footpath BC33/19 at Moorlands Ward, Bath. City of Bath Definitive Map and Statement Modification Order (No.20 - Moorlands, Oldfield Park and Westmoreland) 2023

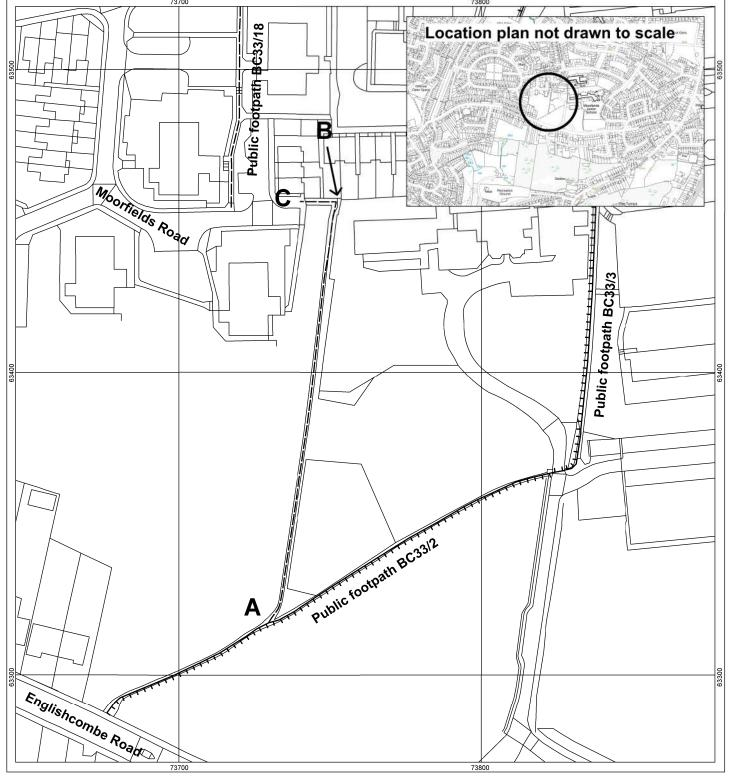
Key Footpath to be added to the Definitive Map and Statement.

Order Map

B C The width of the footpath to be recorded is 1.8 metres between Points A and B and 2.2 metres between Points B and C Scale 1:1250

Other footpaths included in this Order

Public footpath already legally recorded

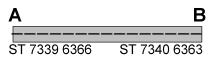


Bath & North East Somerset Council

Public Footpath BC33/20 at Moorlands Ward, Bath. City of Bath Definitive Map and Statement Modification Order (No.20 - Moorlands, Oldfield Park and Westmoreland) 2023

Key Footpath to be added to the Definitive Map and Statement.

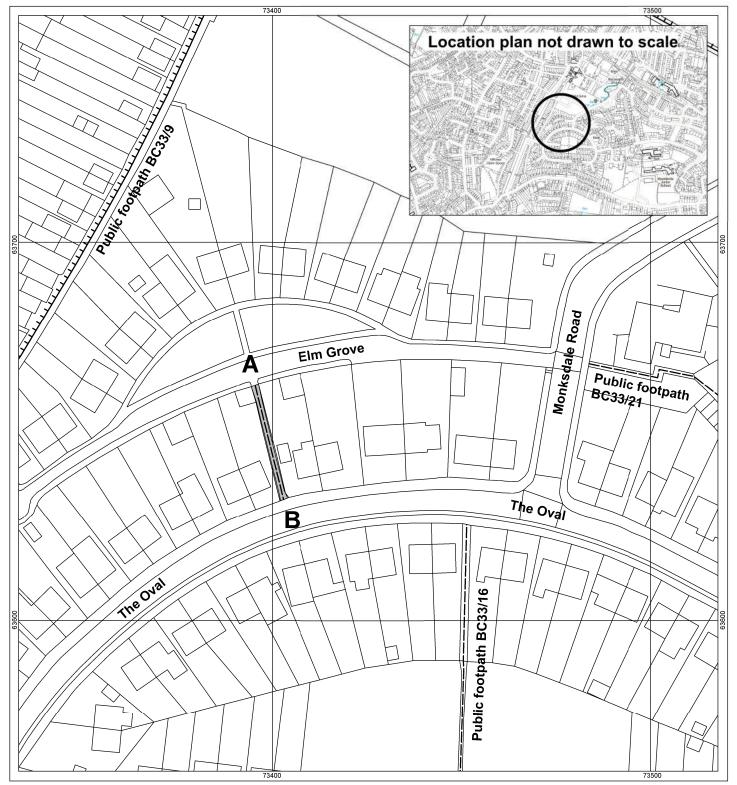
Order Map



The width of the footpath to be recorded is shown shaded and varies between 1.5 metres - 2.0 metres

Scale 1:1000

Other footpaths included in this Order




Part 12

Bath & North East Somerset Council

Public Footpath BC33/21 at Moorlands Ward, Bath. City of Bath Definitive Map and Statement Modification Order (No.20 - Moorlands, Oldfield Park and Westmoreland) 2023

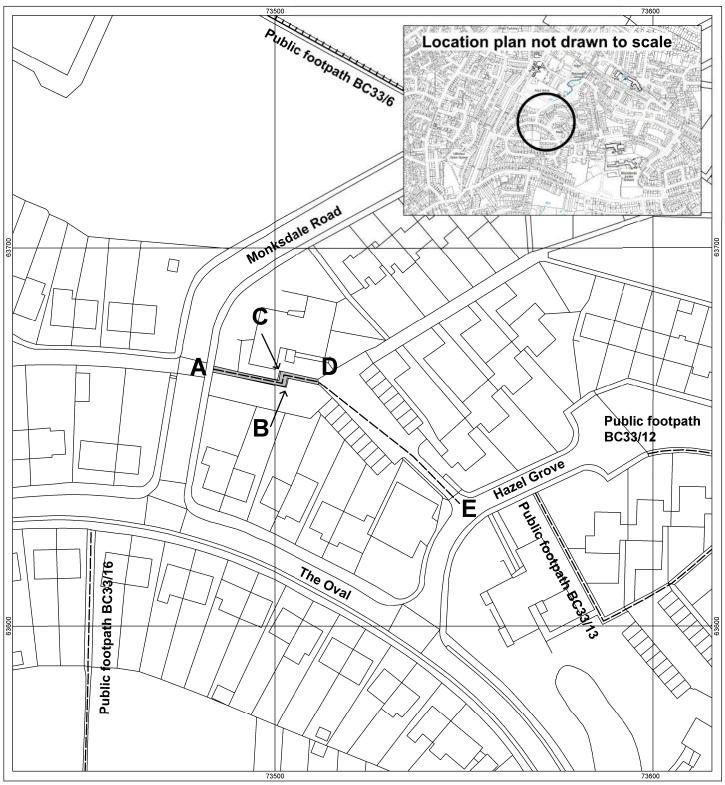
Key Footpath to be added to the Definitive Map and Statement.

Order Map



The width of the footpath to be recorded is shown shaded and varies between 1.3 metres - 2.0 metres Between Points D and E the width of the footpath is 1.8 metres Scale 1:1000

Other footpaths included in this Order



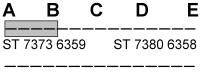
Part 13 Wildlife & Countryside Act 1981

Bath & North East Somerset Council

Public Footpath BC33/22 at Moorlands Ward, Bath. City of Bath Definitive Map and Statement Modification Order (No.20 - Moorlands, Oldfield Park and Westmoreland) 2023

Key Footpath to be added to the Definitive Map and Statement.

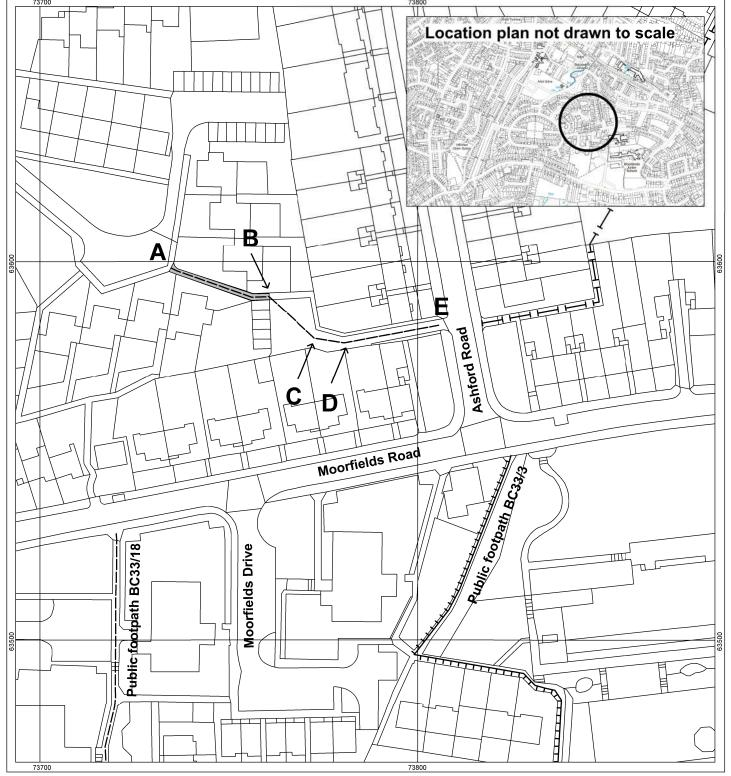
Order Map



The width of the footpath to be recorded is shown shaded and varies between 1.5 metres - 2.6 metres

Between Points B and E the width of the footpath is 1.8 metres Scale 1:1000

Other footpaths included in this Order



Part 14

Bath & North East Somerset Council

Public Footpath BC34/17 at Oldfield Park Ward, Bath. City of Bath Definitive Map and Statement Modification Order (No.20 - Moorlands, Oldfield Park and Westmoreland) 2023

Key Footpath to be added to the Definitive Map and Statement.

Order Map



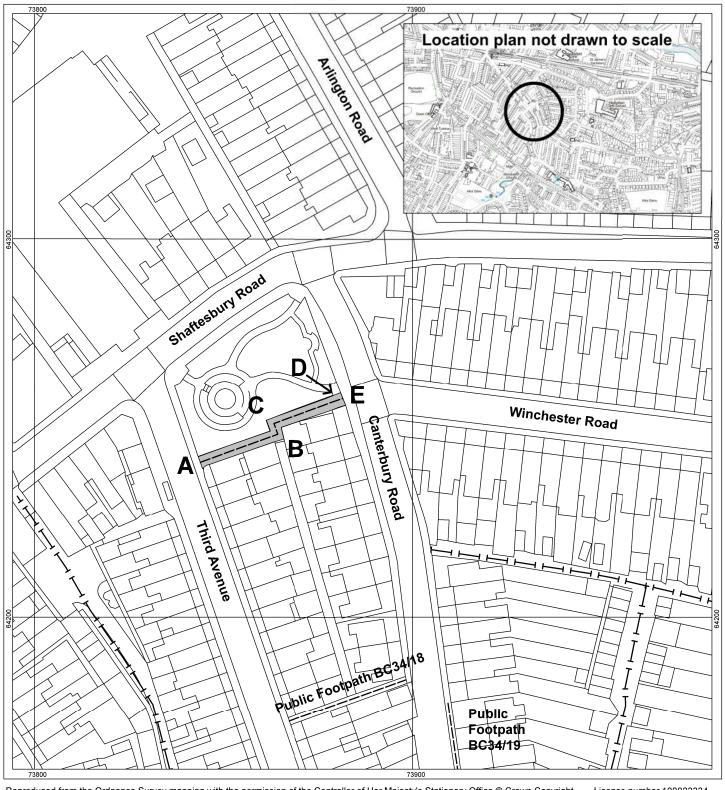
ST 7384 6424 ST 7388 6425

The width of the footpath to be recorded is shown shaded and varies between 3.0 metres - 3.4 metres

Scale 1:1000

Other footpaths included in this Order

— — — — Unaffected other path



Part 15

Bath & North East Somerset Council

Public Footpath BC34/18 at Oldfield Park Ward, Bath. City of Bath Definitive Map and Statement Modification Order (No.20 - Moorlands, Oldfield Park and Westmoreland) 2023

Key Footpath to be added to the Definitive Map and Statement.

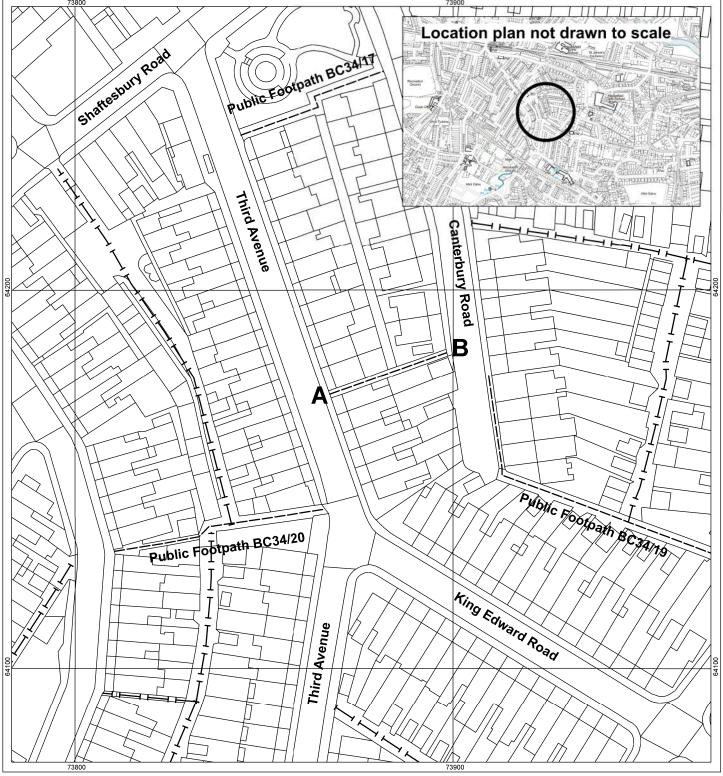
Order Map

B
The width of the footpath to be recorded is 1.8 metres between Points A to B

Scale 1:1000

Other footpaths included in this Order

Unaffected other path



Bath & North East Somerset Council

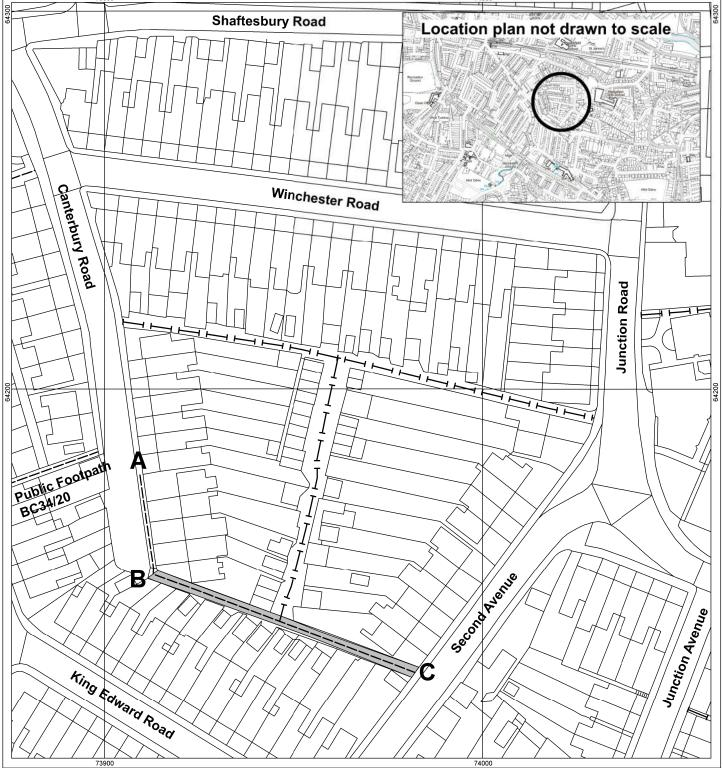
Public Footpath BC34/19 at Oldfield Park Ward, Bath. City of Bath Definitive Map and Statement Modification Order (No.20 - Moorlands, Oldfield Park and Westmoreland) 2023

Key Footpath to be added to the Definitive Map and Statement.

Order Map

B
C
The width of the footpath to be recorded is shown shaded and varies between 2.1 metres - 3.2 metres
Between Points A and B the width of the footpath is 1.8 metres

Order Map



Part 17

Bath & North East Somerset Council

Public Footpath BC34/20 at Westmoreland and Oldfield Park Wards, Bath. City of Bath Definitive Map and Statement Modification Order (No.20 - Moorlands, Oldfield Park and Westmoreland) 2023

Key Footpath to be added to the Definitive Map and Statement.

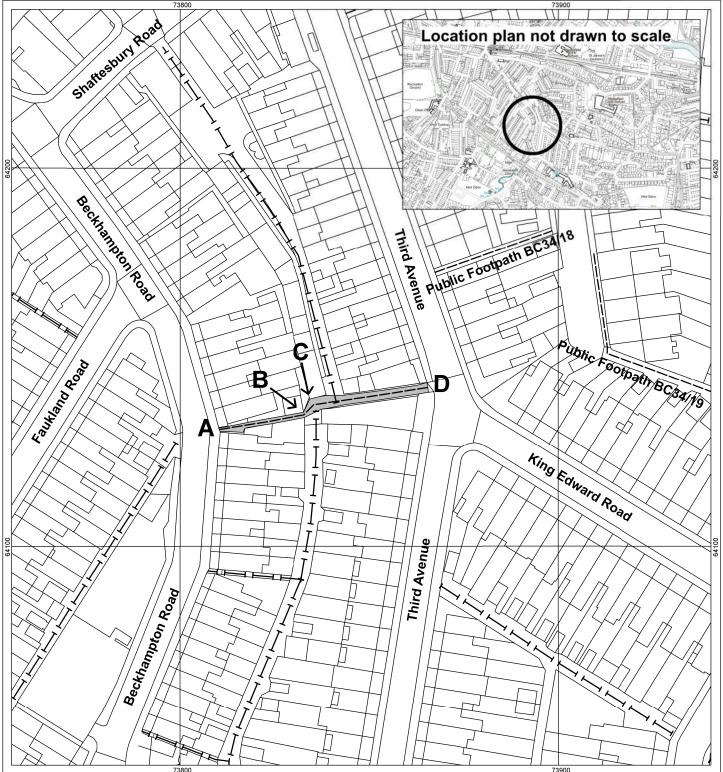
A B C D
The width of the footpath to be recorded is shown shaded and varies between 0.9 metres - 3.4 metres

ST 7381 6413 ST 7386 6414

Order Map

Scale 1:1000

Other footpaths included in this Order
Unaffected other path



Part 18

Bath & North East Somerset Council

Public Footpath BC43/11 at Moorlands Ward, Bath. City of Bath Definitive Map and Statement Modification Order (No.20 - Moorlands, Oldfield Park and Westmoreland) 2023

Key Footpath to be added to the Definitive Map and Statement.

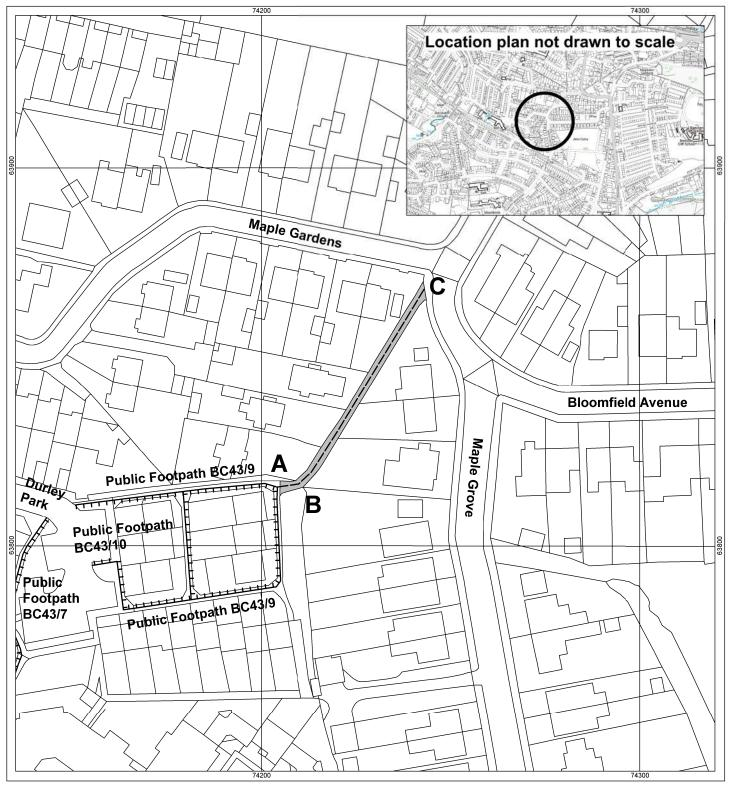
Order Map



A B C
ST 7420 6381 ST 7424 6386

The width of the footpath to be recorded is shown shaded and varies between 2.2 metres - 4.9 metres

Scale 1:1000



Part 19

Bath & North East Somerset Council

Public Footpath BC43/12 at Moorlands Ward, Bath. City of Bath Definitive Map and Statement Modification Order (No.20 - Moorlands, Oldfield Park and Westmoreland) 2023

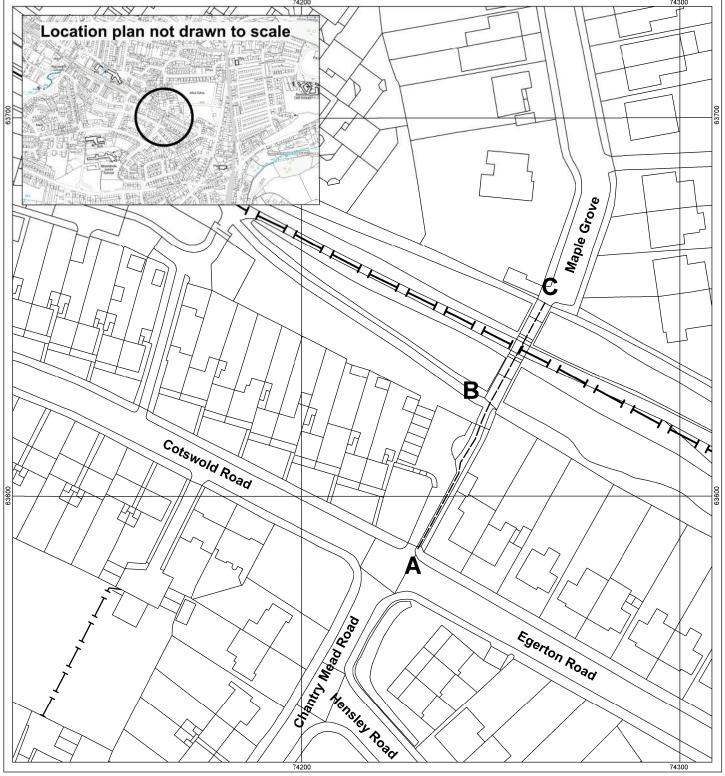
Key Footpath to be added to the Definitive Map and Statement.

Order Map

The width of the footpath to be recorded is 2.0 metres between Points A and B and 3.8 metres between Points B and C

Other footpaths included in this Order

Unaffected other path



Bath & North East Somerset Council

Public Footpath BC43/13 at Moorlands Ward, Bath. City of Bath Definitive Map and Statement Modification Order (No.20 - Moorlands, Oldfield Park and Westmoreland) 2023

Key Footpath to be added to the Definitive Map and Statement.

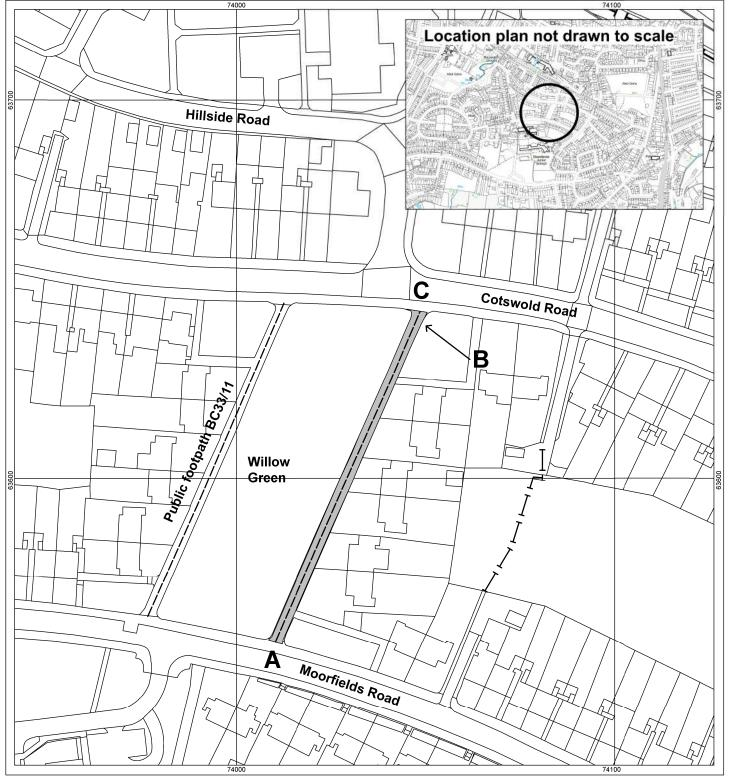
Order Map



The width of the footpath to be recorded is shown shaded and varies between 3.0 metres - 5.5 metres

Scale 1:1000

———————— Other footpaths included in this Order



Part 21

Bath & North East Somerset Council

Public Footpath BC43/14 at Moorlands Ward, Bath. City of Bath Definitive Map and Statement Modification Order (No.20 - Moorlands, Oldfield Park and Westmoreland) 2023

Key Footpath to be added to the Definitive Map and Statement.

Order Map



A B C D
ST 7425 6318 ST 7430 6314

The width of the footpath to be recorded is shown shaded and varies between 1.5 metres - 6.0 metres

Scale 1:1000

