Bath & North East Somerset Council

Public Footpath BC42/1 at Widcombe & Lyncombe Ward, Bath. City of Bath Definitive Map and Statement Modification Order (No.21 - Widcombe & Lyncombe and Oldfield Park) 2024

**Key** Footpath to be added to the Definitive Map and Statement.

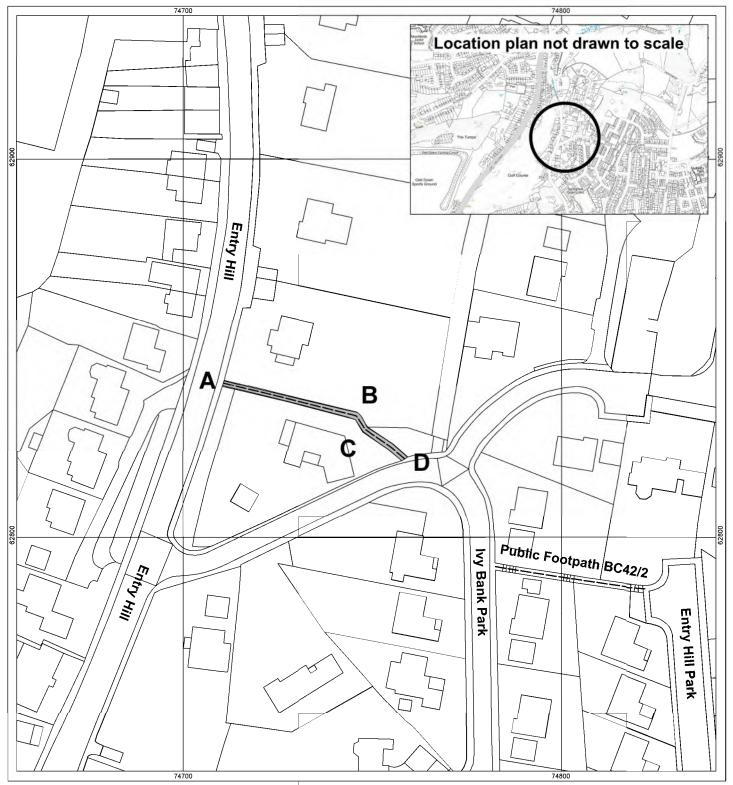
Order Map

A B C D
ST 7471 6284 ST 7475 6282

The width of the footpath to be recorded is shown shaded and varies between 1.2 metres - 2.0 metres

Scale 1:1000

Other footpaths included in this Order



Bath & North East Somerset Council

Public Footpath BC42/2 at Widcombe & Lyncombe Ward, Bath. City of Bath Definitive Map and Statement Modification Order (No.21 - Widcombe & Lyncombe and Oldfield Park) 2024

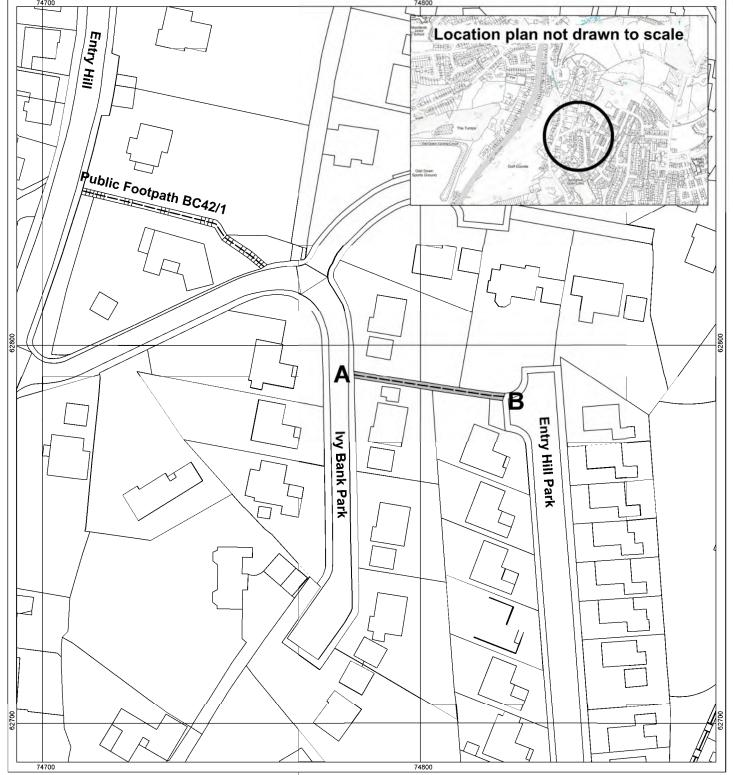
Key Footpath to be added to the Definitive Map and Statement.

Order Map

The width of the footpath to be recorded is shown shaded and varies between 1.7 metres - 1.9 metres

Scale 1:1000

Other footpaths included in this Order



Reproduced from the Ordnance Survey mapping with the permission of the Controller of Her Majesty's Stationery Office © Crown Copyright. Unauthorised reproduction infringes Crown copyright and may lead to prosecution or civil proceedings.

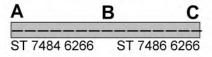
License number 100023334

Bath & North East Somerset Council

Public Footpath BC42/3 at Widcombe & Lyncombe Ward, Bath. City of Bath Definitive Map and Statement Modification Order (No.21 - Widcombe & Lyncombe and Oldfield Park) 2024

**Key** Footpath to be added to the Definitive Map and Statement.

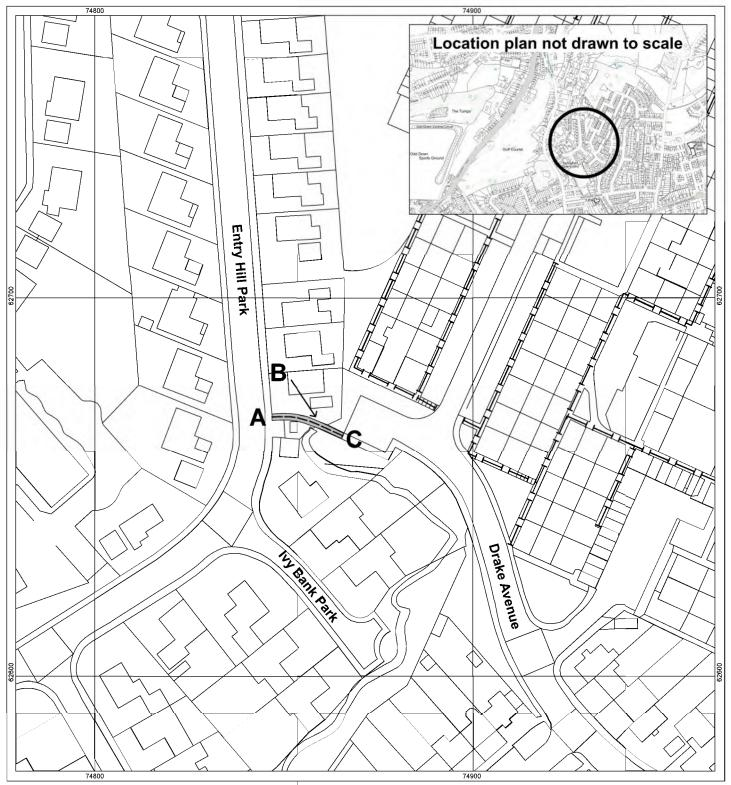
Order Map



The width of the footpath to be recorded is shown shaded and varies between 1.5 metres - 1.8 metres

Scale 1:1000

— ⊢ ⊢ ⊢ ⊢ ⊢ Unaffected other path

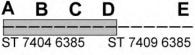


Bath & North East Somerset Council

Public Footpath BC43/15 at Widcombe & Lyncombe Ward, Bath. City of Bath Definitive Map and Statement Modification Order (No.21 - Widcombe & Lyncombe and Oldfield Park) 2024

**Key** Footpath to be added to the Definitive Map and Statement.

Order Map



The width of the footpath to be recorded is shown shaded and varies between 2.8 metres - 4.0 metres
Between Points D and E the width of the footpath is 1.8 metres

Scale 1:1000

\_\_\_\_\_

Public Footpath already legally recorded

 Unaffected other path Location plan not drawn to scale Oldfield Lane Oldfield Lane Maple Gardens Durley Park Somerset & Dorset Disused Railway Line Subjic Footpath BC/43/7 Public Footpath BC43/5

Reproduced from the Ordnance Survey mapping with the permission of the Controller of Her Majesty's Stationery Office © Crown Copyright. Unauthorised reproduction infringes Crown copyright and may lead to prosecution or civil proceedings.

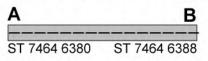
License number 100023334

Bath & North East Somerset Council

Public Footpath BC43/16 at Widcombe & Lyncombe Ward, Bath. City of Bath Definitive Map and Statement Modification Order (No.21 - Widcombe & Lyncombe and Oldfield Park) 2024

**Key** Footpath to be added to the Definitive Map and Statement.

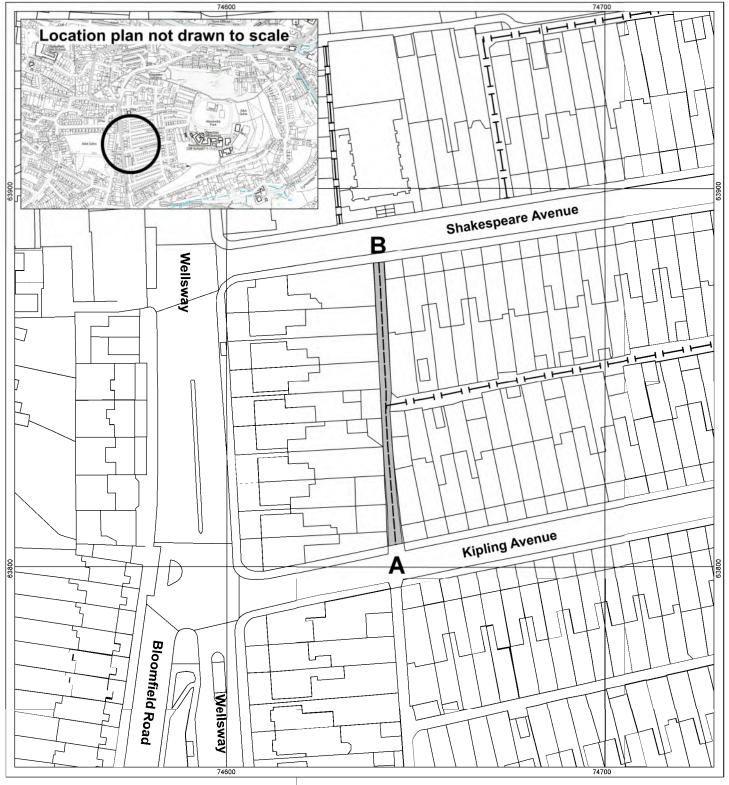
Order Map



The width of the footpath to be recorded is shown shaded and varies between 2.4 metres - 3.7 metres

Scale 1:1000

— — — — — — Unaffected other path

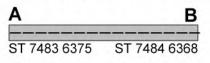


Bath & North East Somerset Council

Public Footpath BC43/17 at Widcombe & Lyncombe Ward, Bath. City of Bath Definitive Map and Statement Modification Order (No.21 - Widcombe & Lyncombe and Oldfield Park) 2024

**Key** Footpath to be added to the Definitive Map and Statement.

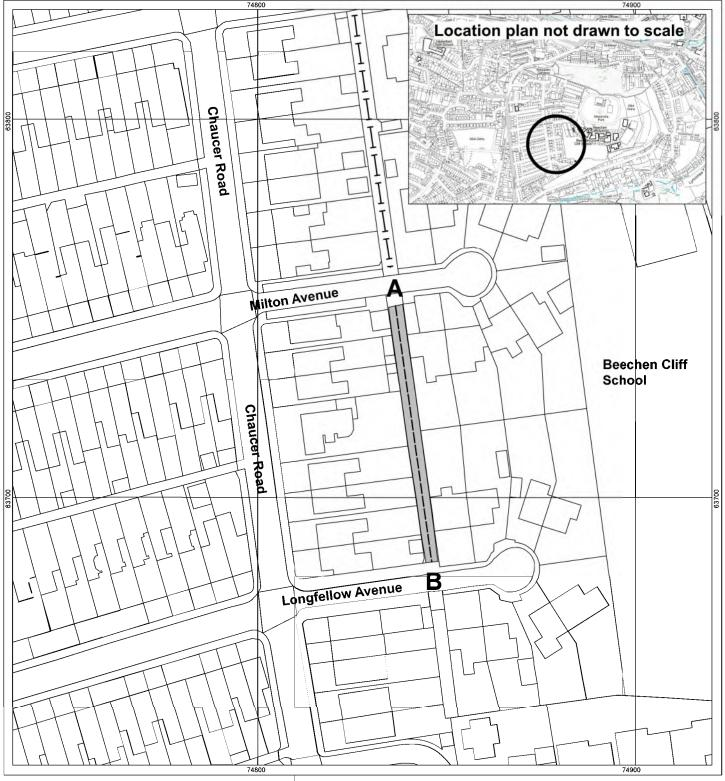
Order Map



The width of the footpath to be recorded is shown shaded and varies between 3.1 metres - 3.8 metres

Scale 1:1000

— — — — — — Unaffected other path



Bath & North East Somerset Council

Public Footpath BC43/18 at Widcombe & Lyncombe Ward, Bath. City of Bath Definitive Map and Statement Modification Order (No.21 - Widcombe & Lyncombe and Oldfield Park) 2024

Key Footpath to be added to the Definitive Map and Statement.

Order Map

B
The width of the footpath to be recorded is 1.8 metres

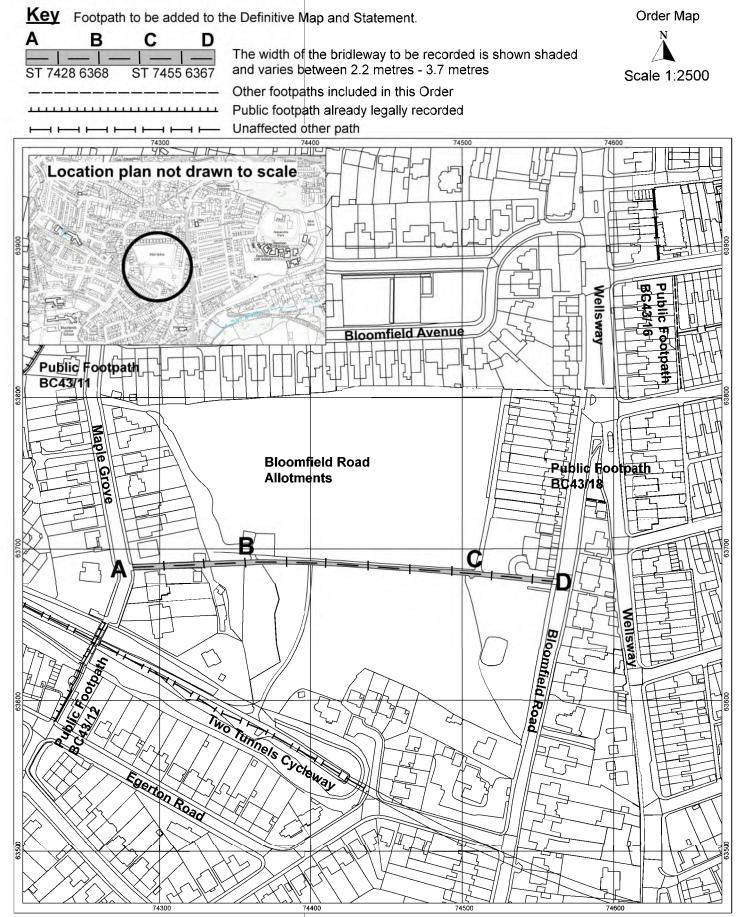
ST 7458 6373 ST 7459 6373

Other footpaths included in this Order



Bath & North East Somerset Council

Public Bridleway BC43/19 at Oldfield Park Ward, Bath. City of Bath Definitive Map and Statement Modification Order (No.21 - Widcombe & Lyncombe and Oldfield Park) 2024



Bath & North East Somerset Council

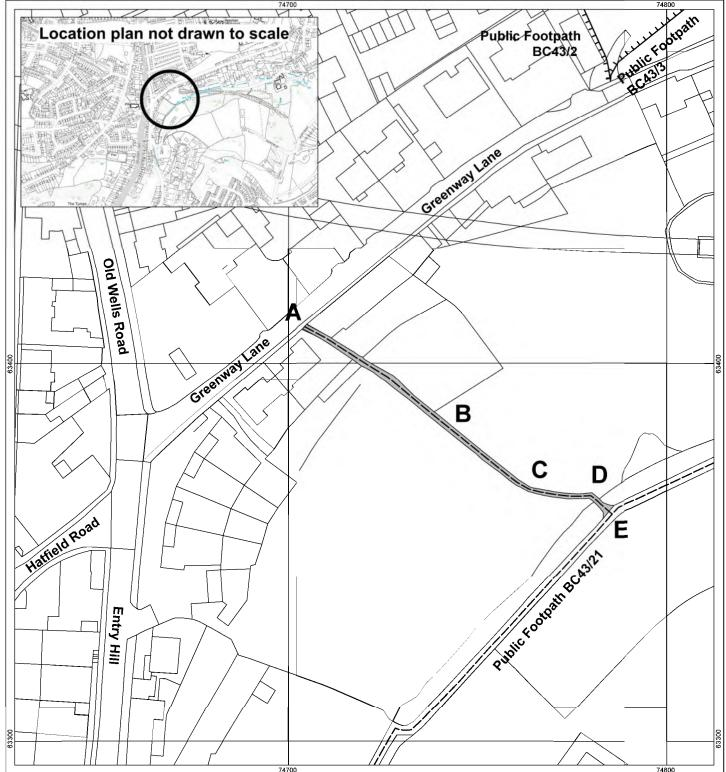
Public Footpath BC43/20 at Widcombe & Lyncombe Ward, Bath. City of Bath Definitive Map and Statement Modification Order (No.21 - Widcombe & Lyncombe and Oldfield Park) 2024

Key Footpath to be added to the Definitive Map and Statement.

A B C D E
The width of the footpath to be recorded is shown shaded and varies between 1.1 metres - 4.6 metres

Public Footpath already legally recorded

Other footpaths included in this Order



#### Wildlife & Countryside Act 1981

#### Appendix 2, Part 10

Order Map

Bath & North East Somerset Council

ST 7469 6314

Public Footpath BC43/21 at Widcombe & Lyncombe Ward, Bath. City of Bath Definitive Map and Statement Modification Order (No.21 - Widcombe & Lyncombe and Oldfield Park) 2024

ST 7501 6343

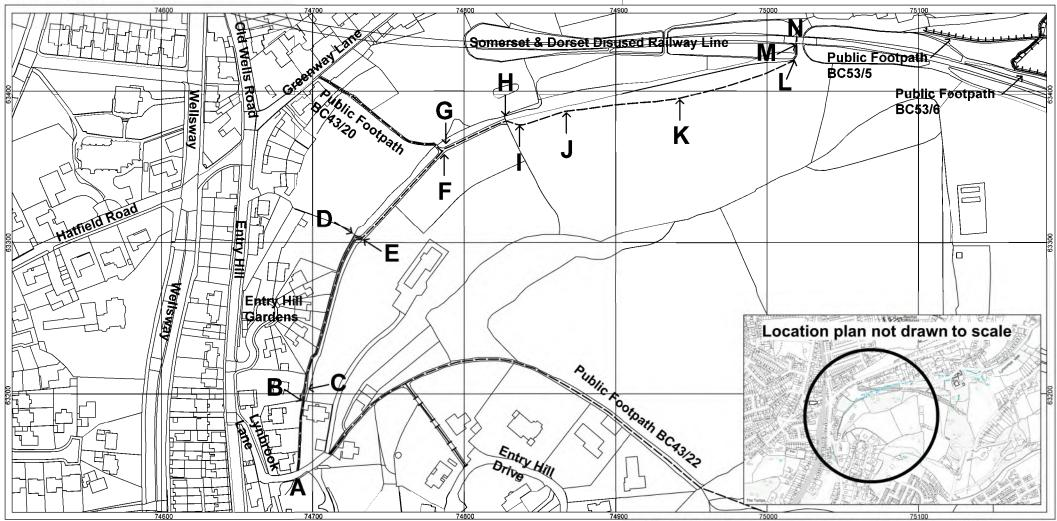
Scale 1:2500

**Key** Footpath to be added to the Definitive Map and Statement.

 Other footpaths included in this Order Public footpath already legally recorded 

A B C D E F G H I J K L M N The width of the footpath to be recorded is

shown shaded and varies between 0.8 metres - 2.4 metres Between Points E and N the width of the footpath is 1.8 metres



#### Wildlife & Countryside Act 1981

#### Appendix 2, Part 11

Order Map

**Bath & North East Somerset Council** 

Public Footpath BC43/22 at Widcombe & Lyncombe and Combe Down Wards, Bath. City of Bath Definitive Map and Statement Modification Order (No.21 - Widcombe & Lyncombe and Oldfield Park) 2024

Scale 1:2500

Scale 1.2

**Key** Footpath to be added to the Definitive Map and Statement.

A B C D E
ST 7471 6316 ST 7532 6297

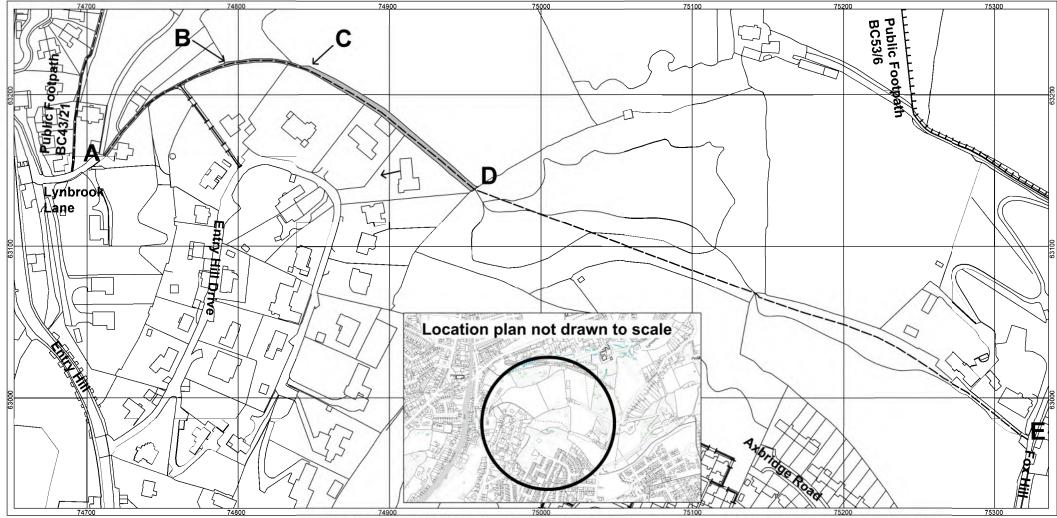
The width of the footpath to be recorded is shown shaded and varies between 1.8 metres - 5.1 metres

Between Points D and E the width of the footpath is 1.8 metres

Other footpaths included in this Order

Public footpath already legally recorded

Unaffected other path



**Bath & North East Somerset Council** 

Public Footpath BC44/38 at Widcombe & Lyncombe Ward, Bath. City of Bath Definitive Map and Statement Modification Order (No.21 - Widcombe & Lyncombe and Oldfield Park) 2024

**Key** Footpath to be added to the Definitive Map and Statement.

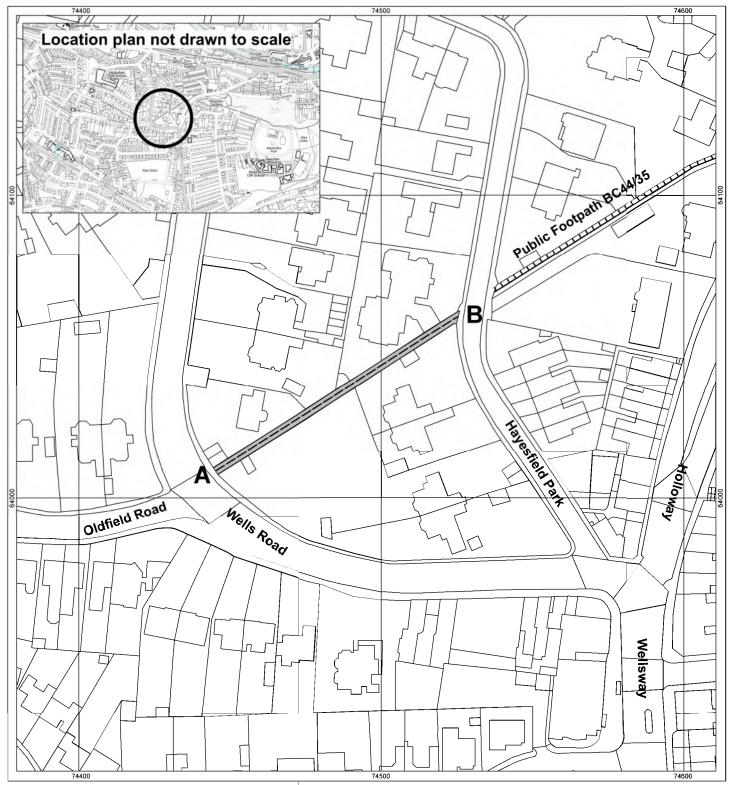
Order Map



The width of the footpath to be recorded is shown shaded and varies between 2.5 metres - 4.4 metres

Scale 1:1250

Public Footpath already legally recorded

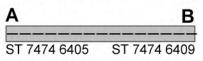


Bath & North East Somerset Council

Public Footpath BC44/39 at Widcombe & Lyncombe Ward, Bath. City of Bath Definitive Map and Statement Modification Order (No.21 - Widcombe & Lyncombe and Oldfield Park) 2024

**Key** Footpath to be added to the Definitive Map and Statement.

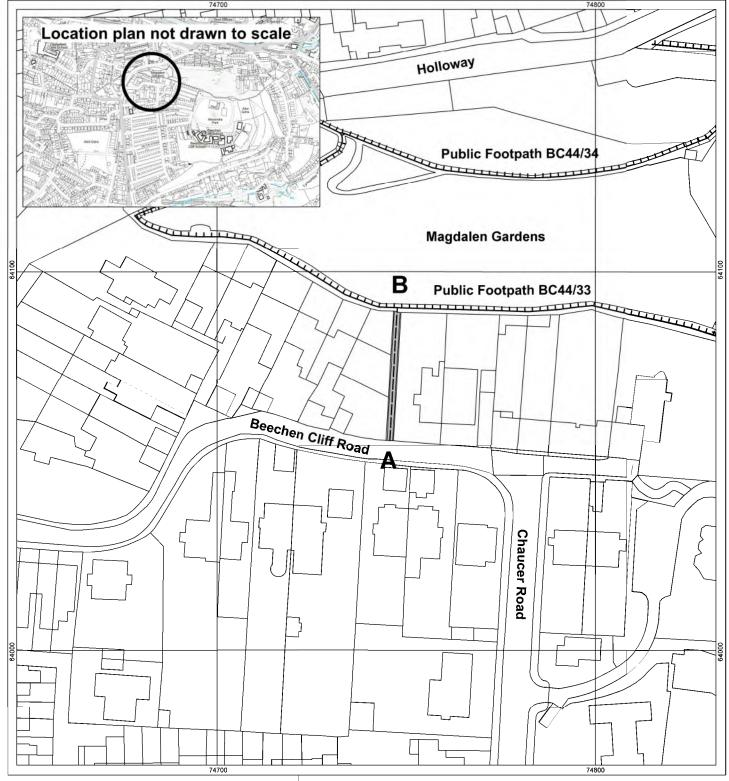
Order Map



The width of the footpath to be recorded is shown shaded and varies between 1.4 metres - 1.5 metres

Scale 1:1000

Public Footpath already legally recorded



**Bath & North East Somerset Council** 

Public Footpath BC44/40 at Widcombe & Lyncombe Ward, Bath. City of Bath Definitive Map

and Statement Modification Order (No.21 - Widcombe & Lyncombe and Oldfield Park) 2024 **Key** Footpath to be added to the Definitive Map and Statement. Order Map C The width of the footpath to be recorded is shown shaded and varies between 1.6 metres - 4.4 metres Scale 1:1250 ST 7496 6390 ST 7500 6402 Public Footpath already legally recorded Unaffected other path Location plan not drawn to scale Magdalen Gardens Public Footpath BC44/33 Shelley Road

