# Liveable Neighbourhoods Pilot Schemes Baseline Data Briefing Document

Survey Dates: Mon 3<sup>rd</sup> to Sun 9<sup>th</sup> October 2022 (7 days)

## Types of Survey required at the six sites:

## **ANPR Cameras**

• Deployed for 7 days and recording data from 0600-2200hrs and incorporating an origin/destination matrix. The data will also be processed to provide vehicle specific data including Type Approval information.

## **Classified Link Count by video**

• Deployed for 7 days and providing classification data from 0600-2200hrs, giving total number of vehicles travelling in each direction per 15 minute interval. The following classes will be provided:

Pedestrian/wheelchair user/mobility scooter Pedal Cycle Car LGV < 3.5T HGV > 3.5T including articulated vehicles PSV > 16 seats Other

# **Classified Turning Count by Video**

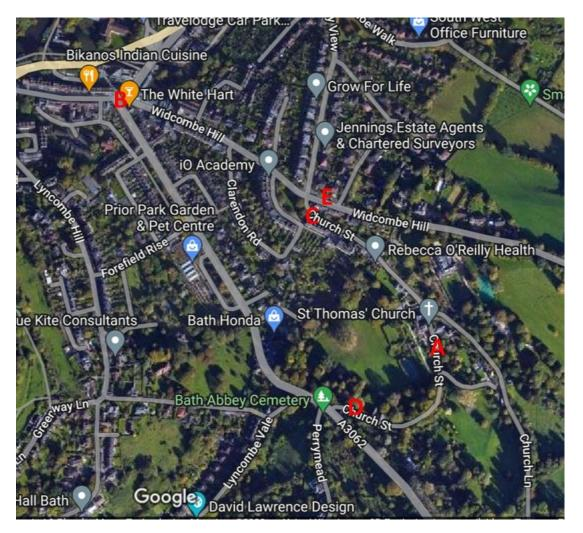
• Deployed for 7 days and providing classification data from 0600-2200hrs for any junction, giving total number of vehicles turning into each arm of the junction per 15 minute interval. The following classes will be provided:

Pedestrian/wheelchair user/mobility scooter Pedal Cycle Car LGV < 3.5T HGV > 3.5T including articulated vehicles PSV > 16 seats Other

# Tube Counter - Automatic Traffic Count (ATC)

• Temporary traffic counting device deployed for 7 days and providing 24/7 volume (in each direction), classification (ARX classification scheme) and speed data in 15 minute intervals. Data provide as rtf file.

## Site 1 - Church St, Bath



- A Classified link count by video @ 51.373165, -2.34664
- B Classified turning count by video @ 51.376510, -2.353432
- C ANPR Camera @ 51.37497, -2.349388
- D ANPR camera @ 51.37237, -2.348583
- E Tube Counter @ 51.37514, -2.34907

### Site 2 - Royal Victoria Park, Bath



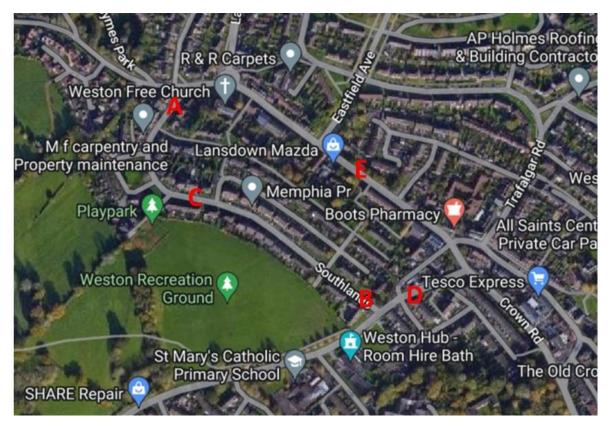
- B ANPR camera @ 51.38828, -2.37168
- C ANPR camera @ 51.38586, -2.37131
- D Tube counter @ 51.38870, -2.37333
- E- Tube counter @ 51.38629, -2.37033

### Site 3 - Tennyson Rd & Cork St, Bath



- A Classified link count by video @ 51.38635, -2.37966
- B ANPR camera @ 51.38655, -2.37889
- C ANPR camera @ 51.38530, -2.38051
- D Tube counter @ 51.38546, -2.37946
- E Tube counter @ 51.38640, -2.378702

#### Site 4 - Southlands, Weston, Bath

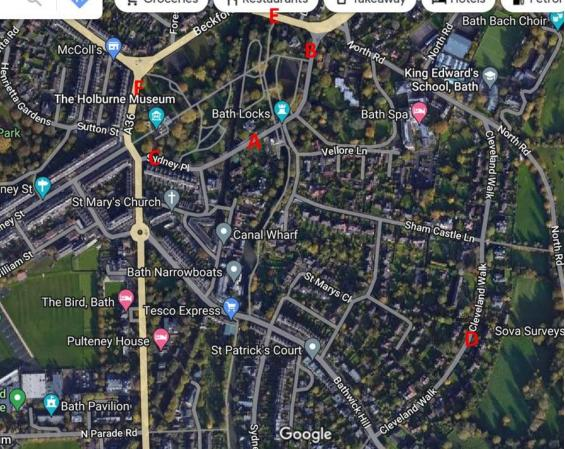


- A ANPR camera @ 51.39788, -2.39686
- B ANPR camera @ 51.39556, -2.39333
- C Classified link count by video @ 51.39675, -2.39659
- D Tube counter @ 51.39562, -2.392355
- E Tube counter @ 51.39712, -2.393524

### Site 5 - Queen Charlton near Keynsham



- A Tube counter @ 51.39686, -2.520092
- B Tube counter @ 51.39754, -2.519470
- C Tube counter @ 51.40029, -2.550841
- D Classified link count by video @ 51.40043, -2.541056
- E Tube counter @ 51.40240, -2.553416
- F Tube counter @ 51.40229, -2.552944





- A Classified link count by video @ 51.38647, -2.349042
- B ANPR camera @ 51.38687, -2.347090
- C ANPR camera @ 51.38526, -2.351129
- D Tube counter @ 51.38283, -2.342911
- E- Tube Counter @ 51.38757, -2.348254
- F Tube Counter @ 51.38634, -2.351515

End of report