### WILDLIFE AND COUNTRYSIDE ACT 1981

## **CITY OF BATH DEFINITIVE MAP AND STATEMENT**

#### BATH AND NORTH EAST SOMERSET COUNCIL CITY OF BATH DEFINITIVE MAP AND STATEMENT MODIFICATION ORDER (No. 19 – SOUTHDOWN) 2021

This Order is made by Bath and North East Somerset Council under section 53(2)(b) of the Wildlife and Countryside Act 1981 ('the Act') because it appears to that authority that the City of Bath Definitive Map and Statement require modification in consequence of the occurrence of an event specified in section 53(3)(c)(i), namely, the discovery by the authority of evidence which (when considered with all other relevant evidence available to them) shows that rights of way which are not shown in the map and statement subsist or are reasonably alleged to subsist over land in the area to which the map relates, being rights of way such that the land over which the rights subsist are public paths and an event specified in section 53(3)(c)(ii) namely, the discovery by the authority of evidence which (when considered with all other relevant evidence which (when considered with all other relevant evidence which the rights subsist are public paths and an event specified in section 53(3)(c)(iii) namely, the discovery by the authority of evidence which (when considered with all other relevant evidence available to them) shows that any other pathode with all other relevant evidence available to them) shows that any other pathode with all other relevant evidence available to them) shows that any other pathode with all other relevant evidence available to them) shows that any other pathode with all other relevant evidence available to them) shows that any other pathode with all other relevant evidence available to them) shows that any other pathode with all other relevant evidence available to them) shows that any other pathode with all other relevant evidence available to them) shows that any other pathode with all other relevant evidence available to them) shows that any other pathode with all other relevant evidence available to them) shows that any other pathode with all other relevant evidence available to them) shows that any other pathode with all other relevant evidence available to them) shows that any other p

The authority has consulted with every local authority whose area includes the land to which the order relates. The Bath and North East Somerset Council hereby order that:

- 1. For the purposes of this order the relevant date is 25<sup>th</sup> March 2021.
- 2. The City of Bath Definitive Map and Statement shall be modified as described in Part I and Part II of the Schedule and shown on the map attached to the Order.
- 3. This order shall take effect on the date it is confirmed and may be cited as the Bath and North East Somerset Council City of Bath Definitive Map and Statement Modification Order (No. 19 Southdown) 2021.

Given under the Common Seal of the Bath and North East Somerset Council the 9<sup>th</sup> day of September 2021.

The COMMON SEAL of the BATH AND NORTH EAST SOMERSET COUNCIL was hereunto affixed in the presence of:-

Authorised signatory



In pursuance of its powers conferred by Schedule 15 to the Wildlife and Countryside Act 1981, the authority hereby confirms the foregoing order

The COMMON SEAL of the BATH AND NORTH EAST SOMERSET COUNCIL was hereunto affixed this  $1^{3}$  day of  $3^{2}$   $20^{2}$ in the presence of:-



Authorised signatory

## SCHEDULE

# <u>PART I</u>

### Modification of Definitive Map

#### Description of paths or ways to be added

#### <u>BC23/4</u>

A public footpath commencing from a junction with The Hollow at Grid Reference ST 7255 6392 (Point A on the map numbered Part 1, attached to this Order) and proceeding in a generally east-south-easterly direction for approximately 23 metres to steps at Grid Reference ST 7257 6391 (Point B on the Order Map). The footpath continues down the steps for approximately 37 metres to Elliston Drive at Grid Reference ST 7260 6390 (Point C on the Order Map).

### <u>BC23/5</u>

A public footpath commencing from a junction with Elliston Drive at Grid Reference ST 7261 6389 (Point A on the map numbered Part 2, attached to this Order) and proceeding in a generally east-north-easterly direction down steps for approximately 58 metres to Grid Reference ST 7267 6391 (Point B on the Order Map), turning in a generally east-south-easterly direction. The footpath continues for approximately 33 metres to where the steps end at Grid Reference ST 7270 6390 (Point C on the Order Map). The footpath continues for approximately 7 metres to Langdon Road at Grid Reference ST 7271 6390 (Point D on the Order Map).

### BC23/6

A public footpath commencing from a junction with Langdon Road at Grid Reference ST 7272 6390 (Point A on the map numbered Part 3, attached to this Order) and proceeding in a generally east-north-easterly direction for approximately 80 metres to Grid Reference ST 7279 6392 (Point B on the Order Map), turning in a generally south-south-easterly direction along a spur for approximately 20 metres to Grid Reference ST 7280 6390 (Point C on the Order Map). The footpath continues in a generally north-easterly direction for approximately 33 metres to Grid Reference ST 7282 6394 (Point D on the Order Map), turning in a generally north-north-westerly direction for approximately 10 metres along a spur to Grid Reference ST 7281 6395 (Point E on the Order Map). The footpath turns in a generally east-north-easterly direction for approximately 26 metres to Grid Reference ST 7284 6395 (Point F on the Order Map), turning in a generally south-south-easterly direction along a spur for approximately 10 metres to Grid Reference ST 7285 6394 (Point G on the Order Map). The footpath turns in a generally north-easterly direction for approximately 35 metres to Grid Reference ST 7287 6397 (Point H on the Order Map), turning in a generally north-north-westerly direction along a spur for approximately 9 metres to Grid Reference ST 7286 6398 (Point I on the Order Map). The footpath turns in a generally east-north-easterly direction for approximately 40 metres to Public Footpath BC23/7 at Grid Reference ST 7290 6399 (Point J on the Order Map).

### <u>BC23/7</u>

A public footpath commencing from a junction with Langdon Road at Grid Reference ST 7292 6401 (Point A on the map numbered Part 4, attached to this Order) and proceeding in a generally south-south-westerly direction down steps for approximately

6 metres to Grid Reference ST 7291 6401 (Point B on the Order Map). The footpath continues for approximately 3 metres to a junction with public footpath BC24/5 at Grid Reference ST 7291 6400 (Point C on the Order Map) and turns in a generally south-westerly direction. The footpath continues for approximately 17 metres to a junction with public footpath BC23/6 at Grid Reference ST 7290 6399 (Point D on the Order Map) and turns in a generally south-south-easterly direction. The footpath continues for a distance of approximately 43 metres to Parry Close at Grid Reference ST 7292 6395 (Point E on the Order Map).

### BC23/8

A public footpath commencing from a junction with Parry Close at Grid Reference ST 7297 6399 (Point A on the map numbered Part 5, attached to this Order) and proceeding in a generally north-easterly direction for approximately 113 metres to a junction with Public Footpath BC34/16 at Grid Reference ST 7305 6406 (Point B on the Order Map). The footpath continues for approximately 61 metres to Public Footpath BC34/14 at Grid Reference ST 7310 6410 (Point C on the Order Map).

### BC23/9

A public footpath commencing from a junction with Langdon Road at Grid Reference ST 7282 6389 (Point A on the map numbered Part 6, attached to this Order) and proceeding in a generally east-north-easterly direction for approximately 21 metres to steps at Grid Reference ST 7284 6390 (Point B on the Order Map). The footpath continues for approximately 18 metres to Parry Close at Grid Reference ST 7285 6391 (Point C on the Order Map).

#### <u>BC23/10</u>

A public footpath commencing from a junction with Parry Close at Grid Reference ST 7292 6394 (Point A on the map, numbered Part 7, attached to this Order) and proceeding in a generally south-south-easterly direction for approximately 21 metres to Grid Reference ST 7293 6393 (Point B on the Order Map). The footpath turns in a generally southerly direction for approximately 169 metres to Sladebrook Road at Grid Reference ST 7293 6376 (Point C on the Order Map).

### BC34/16

A public footpath commencing from a junction with Blackmore Drive at Grid Reference ST 7302 6409 (Point A on the map numbered Part 8, attached to this Order) and proceeding down steps in a generally south-easterly direction for approximately 29 metres to where the steps end at Grid Reference ST 7304 6407 (Point B on the Order Map). The footpath continues for approximately 19 metres to Public Footpath BC23/8 at Grid Reference ST 7305 6406 (Point C on the Order Map).

#### BC23/19

A footpath commencing from a junction with Hillcrest Drive at Grid Reference ST 7298 6343 (Point A on the map, numbered Part 9, attached to this Order) and proceeding in a generally east-south-easterly direction for approximately 4 metres to Grid Reference ST 7299 6342 (Point B on the Order Map) and turns in a generally south-south-easterly direction. The footpath continues for approximately 5 metres to Grid Reference ST 7299 6342 (Point C on the Order Map) and turns in a generally north-easterly direction. The footpath continues for approximately 5 metres to Grid Reference ST 7299 6342 (Point C on the Order Map) and turns in a generally north-easterly direction. The footpath continues for approximately 5 metres to Grid Reference ST 7299 6342 (Point D on the Order Map) and turns in a generally north-easterly direction. The footpath continues for approximately 5 metres to Grid Reference ST 7299 6342 (Point D on the Order Map) and turns in a generally north-easterly direction. The footpath continues for approximately 5 metres to Grid Reference ST 7299 6342 (Point D on the Order Map) and turns in a generally north-easterly continues for approximately 5 metres to Grid Reference ST 7299 6342 (Point D on the Order Map) and turns in a generally northerly direction. The footpath continues for approximately 5 metres to Grid Reference ST 7299 6342 (Point D on the Order Map) and turns in a generally northerly direction.

to Grid Reference ST 7299 6343 (Point E on the Order Map) and turns in a generally north-easterly direction. The footpath continues for approximately 11 metres to a junction with Public Footpath BC33/1 at Grid Reference ST 7300 6343 (Point F on the Order Map). The footpath continues for approximately 89 metres to Grid Reference ST 7308 6347 (Point G on the Order Map) and turns in a generally north-north-easterly direction. The footpath continues for approximately 21 metres to Ivy Avenue at Grid Reference ST 7309 6349 (Point H on the Order Map).

### BC24/4

A public footpath commencing from a junction with The Hollow at Grid Reference ST 7292 6418 (Point A on the map numbered Part 10, attached to this Order) and proceeding in a generally south-easterly direction for approximately 24 metres to Grid Reference ST 7294 6416 (Point B on the Order Map) and turns in a generally south-westerly direction. The footpath continues for approximately 123 metres to Langdon Road at Grid Reference ST 7290 6404 (Point C on the Order Map).

## <u>BC24/5</u>

A public footpath commencing from a junction with Public Footpath BC23/7 at Grid Reference ST 7291 6400 (Point A on the map numbered Part 11, attached to this Order) and proceeding in a generally east-north-easterly direction for approximately 8 metres to steps at Grid Reference ST 7292 6401 (Point B on the Order Map). The footpath continues for approximately 15 metres to Grid Reference ST 7293 6402 (Point C on the Order Map) and turns in a generally easterly direction. The footpath continues for approximately 15 metres to where the steps end at Grid Reference ST 7295 6401 (Point D on the Order Map). The footpath continues for approximately 6 metres to Public Footpath BC24/37 at Grid Reference ST 7295 6401 (Point E on the Order Map).

### BC24/37

A public footpath commencing from a junction with Parry Close at Grid Reference ST 7295 6401 (Point A on the map numbered Part 12, attached to this Order) and proceeding in a generally north-north-easterly direction for approximately 6 metres to a junction with Public Footpath BC24/5 at Grid Reference ST 7295 6401 (Point B on the Order Map). The footpath continues for approximately 12 metres to Grid Reference ST 7296 6402 (Point C on the Order Map) and turns in a generally north-easterly direction and continues for approximately 24 metres to Blackmore Drive at Grid Reference ST 7298 6404 (Point D on the Order Map).

### <u>BC34/14</u>

A public footpath commencing from a junction with Lymore Avenue at Grid Reference ST 7308 6417 (Point A on the map numbered Part 13, attached to this Order) and proceeding in a generally south-westerly direction for approximately 13 metres to Grid Reference ST 7307 6416 (Point B on the Order Map) and turns in a generally south-south-easterly direction. The footpath continues for approximately 22 metres to steps at Grid Reference ST 7308 6414 (Point C on the Order Map). The footpath continues down the steps for approximately 27 metres to a junction with Public Footpath BC34/15 where the steps end at Grid Reference ST 7309 6411 (Point D on the Order Map). The footpath continues for approximately 16 metres to a junction with Public Footpath BC23/8 at Grid Reference ST 7310 6410 (Point E on the Order Map). The footpath continues for approximately 3 metres to Grid Reference ST 7310 6410 (Point E on the Order Map).

turns in a south-easterly direction. The footpath continues for approximately 25 metres to Southdown Road at Grid Reference ST 7312 6409 (Point G on the Order Map).

### <u>BC34/15</u>

A public footpath commencing from a junction with Blackmore Gardens at Grid Reference ST 7306 6411 (Point A on the map numbered Part 14, attached to this Order) and proceeding in a generally south-easterly direction for approximately 7 metres to Grid Reference ST 7307 6411 (Point B on the Order Map) and turns in a generally north-easterly direction. The footpath continues for approximately 25 metres to Public Footpath BC34/14 at Grid Reference ST 7309 6411 (Point C on the Order Map).

### A new statement for BC23/4 shall be recorded as follows:

Status:	Footpath
Length:	Approximately 60 metres
Ward / Parish:	Southdown
Width:	Varies between 1.7 metres and 2.3 metres, as shown shaded grey on the map numbered Part 1 included in the
	Bath and North East Somerset Council, City of Bath Definitive Map and Statement Modification Order
	(No.19 – Southdown) 2021.
Limitations:	None

Description of Route						
From	From General Direction To					
County Road or Right of Way	Grid Reference		County Road or Right of Way	Grid Reference		
The Hollow	ST 7255 6392	ESE	Elliston Drive	ST 7260 6390		

### **General Description:**

A public footpath commencing from a junction with The Hollow at Grid Reference ST 7255 6392 and proceeding in a generally east-south-easterly direction for approximately 23 metres to steps at Grid Reference ST 7257 6391. The footpath continues down the steps for approximately 37 metres to Elliston Drive at Grid Reference ST 7260 6390.

#### A new statement for BC23/5 shall be recorded as follows:

Status:	Footpath
Length:	Approximately 98 metres
Ward / Parish:	Southdown
Width:	Varies between 1.9 metres and 2.3 metres, as shown shaded grey on the map numbered Part 2 included in the
	Bath and North East Somerset Council, City of Bath Definitive Map and Statement Modification Order
	(No.19 – Southdown) 2021.
Limitations:	None

Description of Route						
From	From General Direction To					
County Road or Right of Way	Grid Reference		County Road or Right of Way	Grid Reference		
Elliston Drive	ST 7261 6389	E	Langdon Road	ST 7271 6390		

### **General Description:**

A public footpath commencing from a junction with Elliston Drive at Grid Reference ST 7261 6389 and proceeding in a generally east-north-easterly direction down steps for approximately 58 metres to Grid Reference ST 7267 6391, turning in a generally east-south-easterly direction. The footpath continues for approximately 33 metres to where the steps end at Grid Reference ST 7270 6390. The footpath continues for approximately 7 metres to Langdon Road at Grid Reference ST 7271 6390.

#### A new statement for BC23/6 shall be recorded as follows:

Status:	Footpath
Length:	Approximately 263 metres
Ward / Parish:	Southdown
Width:	Varies between 1.5 metres and 1.9 metres, as shown shaded grey on the map numbered Part 3 included in the
	Bath and North East Somerset Council, City of Bath Definitive Map and Statement Modification Order
	(No.19 – Southdown) 2021.
Limitations:	None

Description of Route					
From General Direction To					
County Road or Right of Way	Grid Reference		County Road or Right of Way	Grid Reference	
Langdon Road	ST 7272 6390	ENE	Public Footpath BC23/7	ST 7290 6399	

### **General Description:**

A public footpath commencing from a junction with Langdon Road at Grid Reference ST 7272 6390 and proceeding in a generally east-north-easterly direction for approximately 80 metres to Grid Reference ST 7279 6392, turning in a generally south-south-easterly direction along a spur for approximately 20 metres to Grid Reference ST 7280 6390. The footpath continues in a generally north-easterly direction for approximately 10 metres along a spur to Grid Reference ST 7281 6395. The footpath turns in a generally east-north-easterly direction for approximately 26 metres to Grid Reference ST 7281 6395. The footpath turns in a generally east-north-easterly direction for approximately 26 metres to Grid Reference ST 7285 6394. The footpath turns in a generally south-south-easterly direction along a spur for approximately 10 metres to Grid Reference ST 7285 6394. The footpath turns in a generally north-easterly direction for approximately 35 metres to Grid Reference ST 7287 6397, turning in a generally north-north-westerly direction for approximately 35 metres to Grid Reference ST 7287 6397, turning in a generally north-north-westerly direction along a spur for approximately 9 metres to Grid Reference ST 7286 6398. The footpath turns in a generally north-north-westerly direction along a spur for approximately 9 metres to Grid Reference ST 7286 6398. The footpath turns in a generally east-north-easterly direction for approximately 40 metres to Public Footpath BC23/7 at Grid Reference ST 7290 6399.

#### A new statement for BC23/7 shall be recorded as follows:

Status:	Footpath
Length:	Approximately 69 metres
Ward / Parish:	Southdown
Width:	Varies between 1.9 metres and 3.1 metres as shown shaded grey on the map numbered Part 4 included in the
	Bath and North East Somerset Council, City of Bath Definitive Map and Statement Modification Order
	(No.19 – Southdown) 2021.
Limitations:	None

Description of Route					
From	From General Direction To				
County Road or Right of Way	Grid Reference		County Road or Right of Way	Grid Reference	
Langdon Road	ST 7292 6401	SSW	Parry Close	ST 7292 6395	

### **General Description:**

A public footpath commencing from a junction with Langdon Road at Grid Reference ST 7292 6401 and proceeding in a generally south-south-westerly direction down steps for approximately 6 metres to Grid Reference ST 7291 6401. The footpath continues for approximately 3 metres to a junction with public footpath BC24/5 at Grid Reference ST 7291 6400 and turns in a generally south-westerly direction. The footpath continues for approximately 17 metres to a junction with public footpath BC23/6 at Grid Reference ST 7290 6399 and turns in a generally south-south-easterly direction. The footpath continues for a generally south-south-easterly direction. The footpath continues for a distance of approximately 43 metres to Parry Close at Grid Reference ST 7292 6395.

### A new statement for BC23/8 shall be recorded as follows:

Status:	Footpath
Length:	Approximately 174 metres
Ward / Parish:	Southdown
Width:	Varies between 1.7 metres and 6.0 metres, as shown shaded grey on the map numbered Part 5 included in the
	Bath and North East Somerset Council, City of Bath Definitive Map and Statement Modification Order
	(No.19 – Southdown) 2021.
Limitations:	None

Description of Route					
From General Direction To					
County Road or Right of Way	Grid Reference		County Road or Right of Way	Grid Reference	
Parry Close	ST 7297 6399	NE	Public Footpath BC34/14	ST 7310 6410	

### **General Description:**

A public footpath commencing from a junction with Parry Close at Grid Reference ST 7297 6399 and proceeding in a generally north-easterly direction for approximately 113 metres to a junction with Public Footpath BC34/16 at Grid Reference ST 7305 6406. The footpath continues for approximately 61 metres to Public Footpath BC34/14 at Grid Reference ST 7310 6410.

### A new statement for BC23/9 shall be recorded as follows:

Status:	Footpath
Length:	Approximately 39 metres
Ward / Parish:	Southdown
Width:	Varies between 1.7 metres and 1.8 metres, as shown shaded grey on the map numbered Part 6 included in the
	Bath and North East Somerset Council, City of Bath Definitive Map and Statement Modification Order
	(No.19 – Southdown) 2021.
Limitations:	None

Description of Route					
From General Direction To					
County Road or Right of Way	Grid Reference		County Road or Right of Way	Grid Reference	
Langdon Road	ST 7282 6389	ENE	Parry Close	ST 7285 6391	

### **General Description:**

A public footpath commencing from a junction with Langdon Road at Grid Reference ST 7282 6389 and proceeding in a generally east-north-easterly direction for approximately 21 metres to steps at Grid Reference ST 7284 6390. The footpath continues for approximately 18 metres to Parry Close at Grid Reference ST 7285 6391.

### A new statement for BC23/10 shall be recorded as follows:

Status:	Footpath
Length:	Approximately 190 metres
Ward / Parish:	Southdown
Width:	Varies between 1.9 metres and 2.7 metres, as shown shaded grey on the map numbered Part 7 included in the
	Bath and North East Somerset Council, City of Bath Definitive Map and Statement Modification Order
	(No.19 – Southdown) 2021.
Limitations:	None

Description of Route					
From General Direction To					
County Road or Right of Way	Grid Reference		County Road or Right of Way	Grid Reference	
Parry Close	ST 7292 6394	SSE	Sladebrook Road	ST 7293 6376	

### **General Description:**

A public footpath commencing from a junction with Parry Close at Grid Reference ST 7292 6394 and proceeding in a generally south-south-easterly direction for approximately 21 metres to Grid Reference ST 7293 6393. The footpath turns in a generally southerly direction for approximately 169 metres to Sladebrook Road at Grid Reference ST 7293 6376.

### A new statement for BC34/16 shall be recorded as follows:

Status:	Footpath
Length:	Approximately 48 metres
Ward / Parish:	Southdown
Width:	Varies between 1.7 metres and 1.8 metres as shown shaded grey on the map numbered Part 8, included in the
	Bath and North East Somerset Council, City of Bath Definitive Map and Statement Modification Order
	(No.19 – Southdown) 2021.
Limitations:	None

Description of Route					
From General Direction To					
County Road or Right of Way	Grid Reference		County Road or Right of Way	Grid Reference	
Blackmore Drive	ST 7302 6409	SE	Public Footpath BC23/8	ST 7305 6406	

### **General Description:**

A public footpath commencing from a junction with Blackmore Drive at Grid Reference ST 7302 6409 and proceeding down steps in a generally south-easterly direction for approximately 29 metres to where the steps end at Grid Reference ST 7304 6407. The footpath continues for approximately 19 metres to Public Footpath BC23/8 at Grid Reference ST 7305 6406.

#### A new statement for BC23/19 shall be recorded as follows:

Status:	Footpath
Length:	Approximately 140 metres
Ward / Parish:	Southdown
Width:	1.8 metres between Grid Reference ST 7298 6343 and Grid Reference ST 7308 6347. Varies between
	1.8 metres and 2.0 metres as shown shaded grey on the map numbered Part 9 included in the Bath and North
	East Somerset Council, City of Bath Definitive Map and Statement Modification Order
	(No.19 – Southdown) 2021.
Limitations:	None

Description of Route					
From General Direction To					
County Road or Right of Way	Grid Reference		County Road or Right of Way	Grid Reference	
Hillcrest Drive	ST 7298 6343	NE	Ivy Avenue	ST 7309 6349	

#### **General Description:**

A footpath commencing from a junction with Hillcrest Drive at Grid Reference ST 7298 6343 and proceeding in a generally east-south-easterly direction for approximately 4 metres to Grid Reference ST 7299 6342 and turns in a generally south-south-easterly direction. The footpath continues for approximately 5 metres to Grid Reference ST 7299 6342 and turns in a generally north-easterly direction. The footpath continues for approximately 5 metres to Grid Reference ST 7299 6342 and turns in a generally north-easterly direction. The footpath continues for approximately 5 metres to Grid Reference ST 7299 6342 and turns in a generally north-easterly direction. The footpath continues for approximately 5 metres to Grid Reference ST 7299 6343 and turns in a generally north-easterly direction. The footpath continues for approximately 11 metres to a junction with Public Footpath BC33/1 at Grid Reference ST 7300 6343. The footpath continues for approximately 89 metres to Grid Reference ST 7308 6347 and turns in a generally north-north-easterly direction. The footpath continues for approximately 89 metres to Grid Reference ST 7308 6347 and turns in a generally north-north-easterly direction. The footpath continues for approximately 89 metres to Grid Reference ST 7308 6347 and turns in a generally north-north-easterly direction. The footpath continues for approximately 89 metres to Grid Reference ST 7308 6347 and turns in a generally north-north-easterly direction. The footpath continues for approximately 89 metres to Ivy Avenue at Grid Reference ST 7309 6349.

### A new statement for BC24/4 shall be recorded as follows:

Status:	Footpath
Length:	Approximately 147 metres
Ward / Parish:	Southdown
Width:	Varies between 1.8 metres and 6.1 metres, as shown shaded grey on the map numbered Part 10 included in the Bath and North East Somerset Council, City of Bath Definitive Map and Statement Modification Order (No.19 – Southdown) 2021.
Limitations:	None

Description of Route					
From General Direction To					
County Road or Right of Way	Grid Reference		County Road or Right of Way	Grid Reference	
The Hollow	ST 7292 6418	S	Langdon Road	ST 7290 6404	

#### **General Description:**

A public footpath commencing from a junction with The Hollow at Grid Reference ST 7292 6418 and proceeding in a generally south-easterly direction for approximately 24 metres to Grid Reference ST 7294 6416 and turns in a generally south-westerly direction. The footpath continues for approximately 123 metres to Langdon Road at Grid Reference ST 7290 6404.

#### A new statement for BC24/5 shall be recorded as follows:

Status:	Footpath
Length:	Approximately 44 metres
Ward / Parish:	Southdown
Width:	Varies between 1.8 metres and 8.7 metres as shown shaded grey on the map numbered Part 11 included in the Bath and North East Somerset Council, City of Bath Definitive Map and Statement Modification Order (No.19 – Southdown) 2021.
Limitations:	None

Description of Route					
From General Direction To					
County Road or Right of Way	Grid Reference		County Road or Right of Way	Grid Reference	
Public Footpath BC23/7	ST 7291 6400	E	Public Footpath BC24/37	ST 7295 6401	

### **General Description:**

A public footpath commencing from a junction with Public Footpath BC23/7 at Grid Reference ST 7291 6400 and proceeding in a generally east-north-easterly direction for approximately 8 metres to steps at Grid Reference ST 7292 6401. The footpath continues for approximately 15 metres to Grid Reference ST 7293 6402 and turns in a generally easterly direction. The footpath continues for approximately 15 metres to where the steps end at Grid Reference ST 7295 6401. The footpath continues for approximately 6 metres to Public Footpath BC24/37 at Grid Reference ST 7295 6401.

#### A new statement for BC24/37 shall be recorded as follows:

Status:	Footpath
Length:	Approximately 42 metres
Ward / Parish:	Southdown
Width:	Varies between 3.2 metres and 3.5 metres as shown shaded grey on the map numbered Part 12 included in
	the Bath and North East Somerset Council, City of Bath Definitive Map and Statement Modification Order
	(No.19 – Southdown) 2021.
Limitations:	None

Description of Route					
From General Direction To					
County Road or Right of Way	Grid Reference		County Road or Right of Way	Grid Reference	
Parry Close	ST 7295 6401	NE	Blackmore Drive	ST 7298 6404	

### **General Description:**

A public footpath commencing from a junction with Parry Close at Grid Reference ST 7295 6401 and proceeding in a generally north-north-easterly direction for approximately 6 metres to a junction with Public Footpath BC24/5 at Grid Reference ST 7295 6401. The footpath continues for approximately 12 metres to Grid Reference ST 7296 6402 and turns in a generally north-easterly direction and continues for approximately 24 metres to Blackmore Drive at Grid Reference ST 7298 6404.

#### A new statement for BC34/14 shall be recorded as follows:

Status:	Footpath
Length:	Approximately 106 metres
Ward / Parish:	Southdown
Width:	Varies between 1.8 metres and 2.1 metres as shown shaded grey on the map numbered Part 13 included in
	the Bath and North East Somerset Council, City of Bath Definitive Map and Statement Modification Order
	(No.19 – Southdown) 2021.
Limitations:	None

Description of Route					
From		<b>General Direction</b>	То		
County Road or Right of Way	Grid Reference		County Road or Right of Way	Grid Reference	
Lymore Avenue	ST 7308 6417	SSE	Southdown Road	ST 7312 6409	

### **General Description:**

A public footpath commencing from a junction with Lymore Avenue at Grid Reference ST 7308 6417 and proceeding in a generally south-westerly direction for approximately 13 metres to Grid Reference ST 7307 6416 and turns in a generally south-south-easterly direction. The footpath continues for approximately 22 metres to steps at Grid Reference ST 7308 6414. The footpath continues down the steps for approximately 27 metres to a junction with Public Footpath BC34/15 where the steps end at Grid Reference ST 7309 6411. The footpath continues for approximately 16 metres to a junction with Public Footpath BC23/8 at Grid Reference ST 7310 6410. The footpath continues for approximately 3 metres to Grid Reference ST 7310 6410 and turns in a generally south-easterly direction. The footpath continues for approximately 3 metres to Grid Reference ST 7310 6410 and turns in a generally south-easterly direction. The footpath continues for approximately 25 metres to Southdown Road at Grid Reference ST 7312 6409.

#### A new statement for BC34/15 shall be recorded as follows:

Status:	Footpath
Length:	Approximately 32 metres
Ward / Parish:	Southdown
Width:	Varies between 1.6 metres and 2.8 metres as shown shaded grey on the map numbered Part 14 included in
	the Bath and North East Somerset Council, City of Bath Definitive Map and Statement Modification Order
	(No.19 – Southdown) 2021.
Limitations:	None

Description of Route				
From		General Direction	То	
County Road or Right of Way	Grid Reference		County Road or Right of Way	Grid Reference
Blackmore Gardens	ST 7306 6411	E	Public Footpath BC34/14	ST 7309 6411

#### **General Description:**

A public footpath commencing from a junction with Blackmore Gardens at Grid Reference ST 7306 6411 and proceeding in a generally south-easterly direction for approximately 7 metres to Grid Reference ST 7307 6411 and turns in a generally north-easterly direction. The footpath continues for approximately 25 metres to Public Footpath BC34/14 at Grid Reference ST 7309 6411.

## The statement for BC33/1 shall be amended to read as follows:

Status:	Footpath
Length:	Approximately 211 metres
Ward / Parish:	Southdown
Width:	min. 1.2 metres
Limitations:	None

Description of Route				
From		General Direction	То	
County Road or Right of Way	Grid Reference		County Road or Right of Way	Grid Reference
Hillcrest Drive	ST 7300 6345	SE & S	Englishcombe Lane near Sladebrook Court	ST 73075 63260

## **General Description:**

Starts at Hilcrest Drive, crosses open space to junction with public footpath BC23/19 and continues to access to Sladebrook Court and thence to Englishcombe Lane.

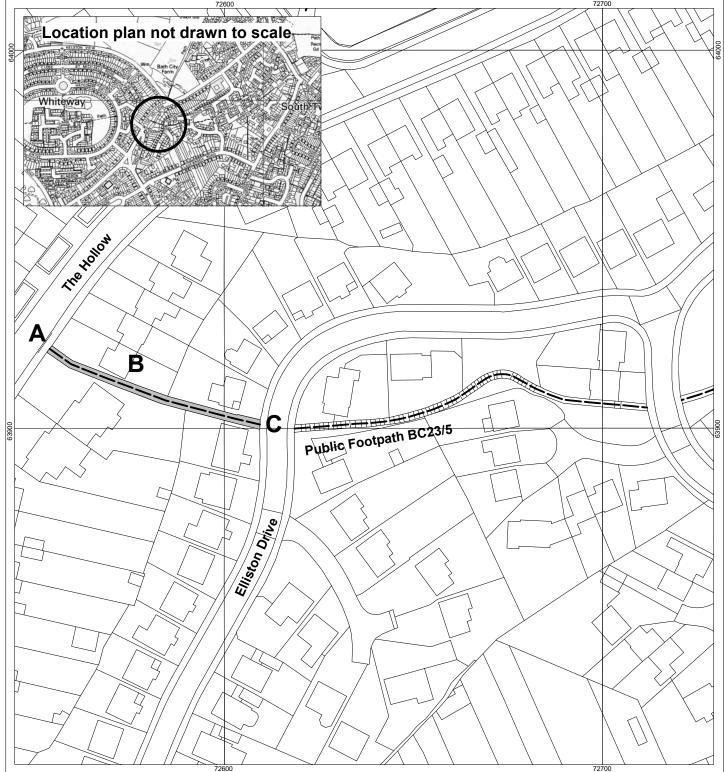
Bath & North East Somerset Council Public Footpath BC23/4 at Southdown Ward, Bath. City of Bath Definitive Map and Statement Modification Order (No.19 - Southdown) 2021

 Key
 Footpath to be added to the Definitive Map and Statement.
 Order Map

 A
 B
 C

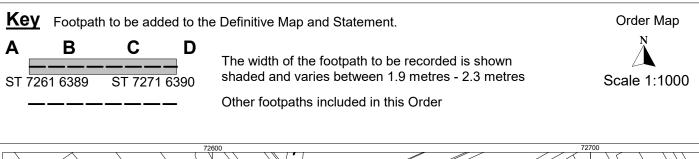
 T7255 6392
 ST 7260 6390

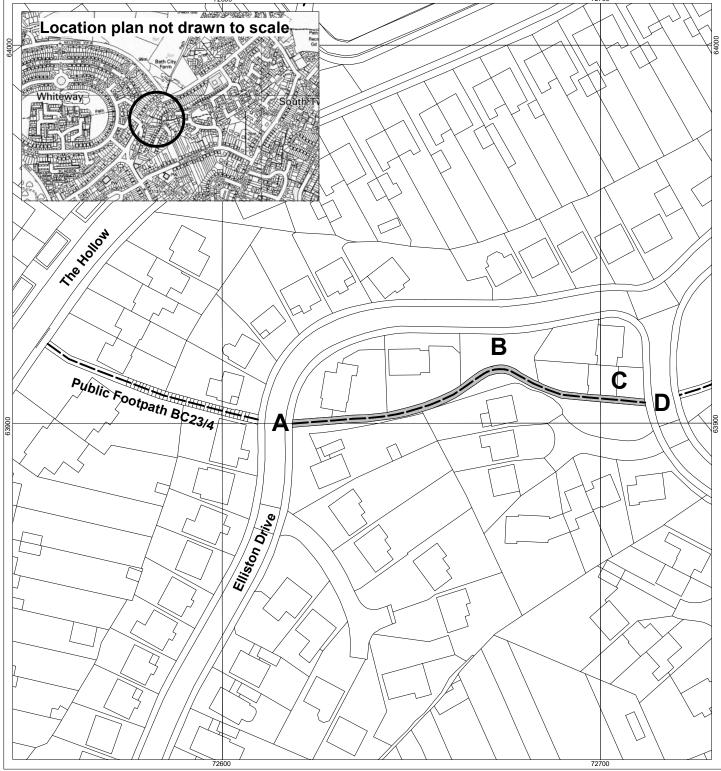
 Other footpaths included in this Order
 Other footpaths included in this Order



Reproduced from the Ordnance Survey mapping with the permission of the Controller of Her Majesty's Stationery Office © Crown Copyright. License number 100023334 Unauthorised reproduction infringes Crown copyright and may lead to prosecution or civil proceedings.

Bath & North East Somerset Council Public Footpath BC23/5 at Southdown Ward, Bath. City of Bath Definitive Map and Statement Modification Order (No.19 - Southdown) 2021

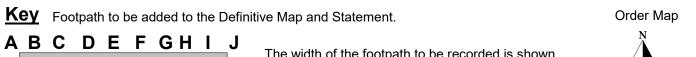




Reproduced from the Ordnance Survey mapping with the permission of the Controller of Her Majesty's Stationery Office © Crown Copyright. License number 100023334 Unauthorised reproduction infringes Crown copyright and may lead to prosecution or civil proceedings.

#### Part 3 Wildlife & Countryside Act 1981

Bath & North East Somerset Council Public Footpath BC23/6 at Southdown Ward, Bath. City of Bath Definitive Map and Statement Modification Order (No.19 - Southdown) 2021

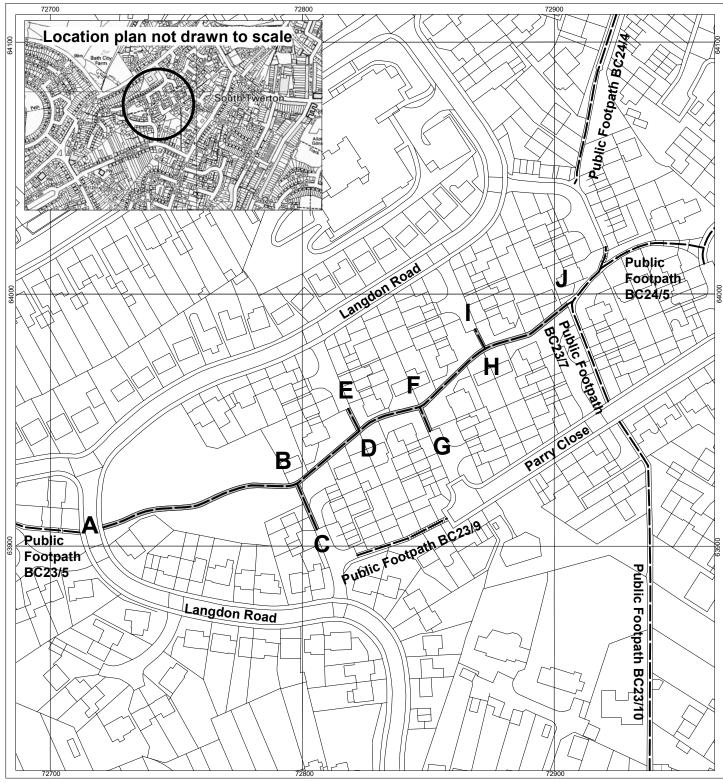


ST 7272 6390 ST 7290 6399

The width of the footpath to be recorded is shown shaded and varies between 1.5 metres - 1.9 metres



Other footpaths included in this Order



Reproduced from the Ordnance Survey mapping with the permission of the Controller of Her Majesty's Stationery Office © Crown Copyright. License number 100023334 Unauthorised reproduction infringes Crown copyright and may lead to prosecution or civil proceedings.

#### Part 4 Wildlife & Countryside Act 1981

Bath & North East Somerset Council Public Footpath BC23/7 at Southdown Ward, Bath. City of Bath Definitive Map and Statement Modification Order (No.19 - Southdown) 2021

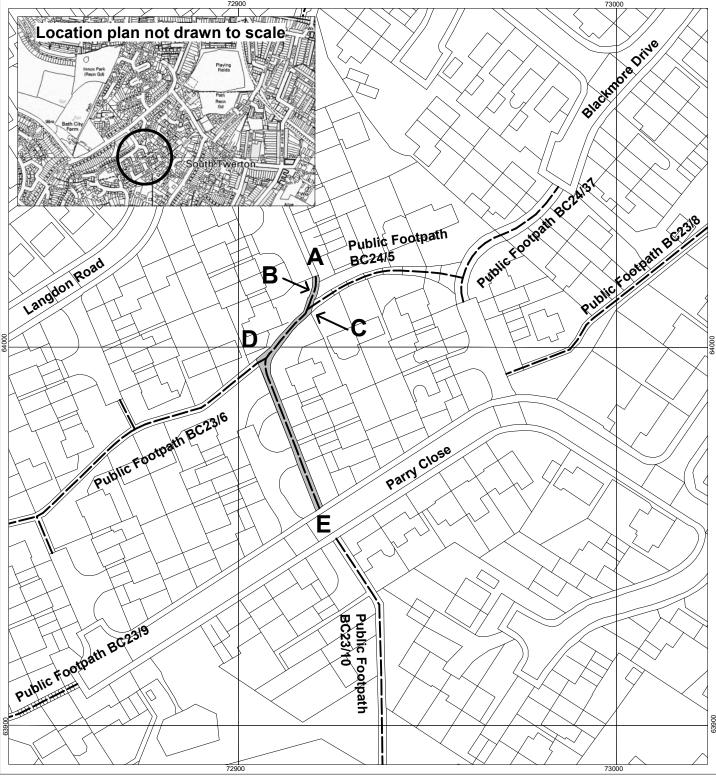
**Key** Footpath to be added to the Definitive Map and Statement.



The width of the footpath to be recorded is shown shaded and varies between 1.9 metres - 3.1 metres Order Map



Other footpaths included in this Order



Reproduced from the Ordnance Survey mapping with the permission of the Controller of Her Majesty's Stationery Office © Crown Copyright. License number 100023334 Unauthorised reproduction infringes Crown copyright and may lead to prosecution or civil proceedings.

Bath & North East Somerset Council Public Footpath BC23/8 at Southdown Ward, Bath. City of Bath Definitive Map and Statement Modification Order (No.19 - Southdown) 2021

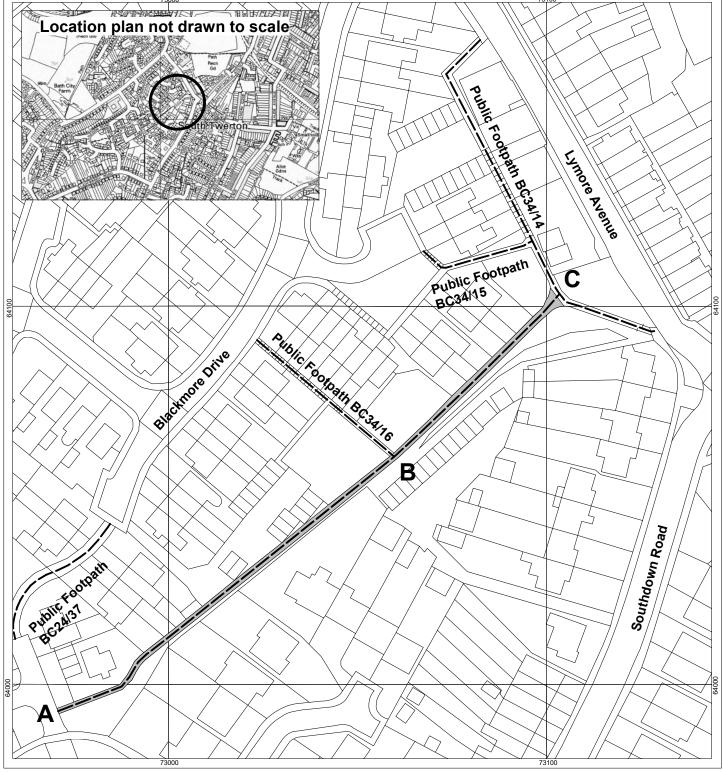
 Key
 Footpath to be added to the Definitive Map and Statement.
 Order Map

 A
 B
 C

 The width of the footpath to be recorded is shown shaded and varies between 1.7 metres - 6.0 metres
 N

 ST
 7297 6399
 ST 7310 6410

 Other footpaths included in this Order
 Other footpaths included in this Order



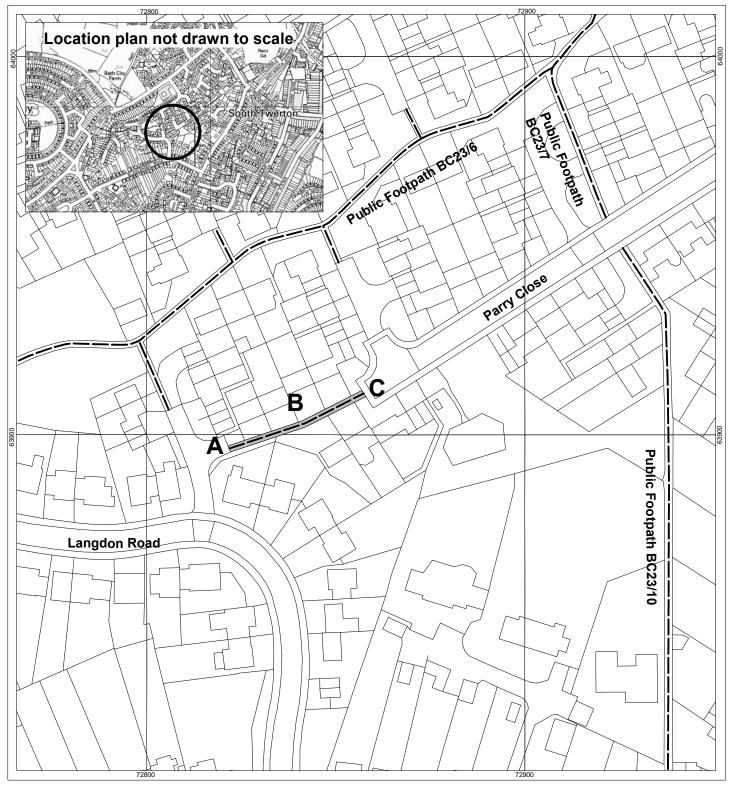
Reproduced from the Ordnance Survey mapping with the permission of the Controller of Her Majesty's Stationery Office © Crown Copyright. License number 100023334 Unauthorised reproduction infringes Crown copyright and may lead to prosecution or civil proceedings.

Bath & North East Somerset Council Public Footpath BC23/9 at Southdown Ward, Bath. City of Bath Definitive Map and Statement Modification Order (No.19 - Southdown) 2021

 Key
 Footpath to be added to the Definitive Map and Statement.
 Order Map

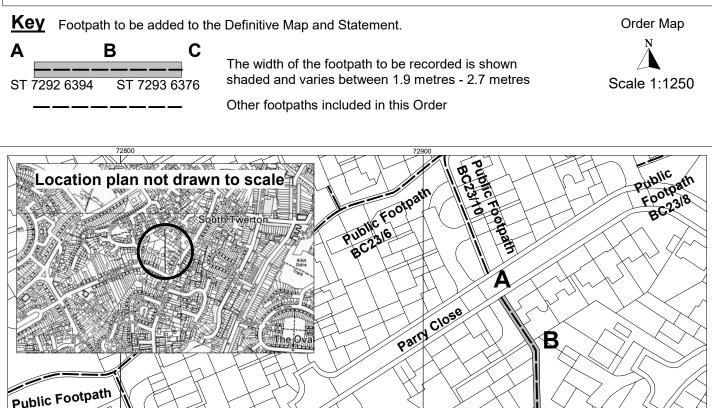
 A
 B
 C
 The width of the footpath to be recorded is shown shaded and varies between 1.7 metres - 1.8 metres
 Scale 1:1000

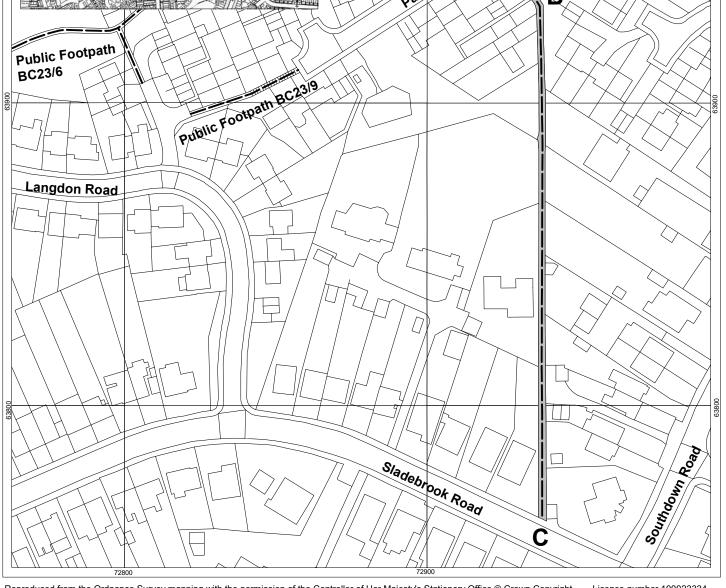
 ST
 7282 6389
 ST 7285 6391
 Other footpaths included in this Order
 Other footpaths included in this Order



Reproduced from the Ordnance Survey mapping with the permission of the Controller of Her Majesty's Stationery Office © Crown Copyright. License number 100023334 Unauthorised reproduction infringes Crown copyright and may lead to prosecution or civil proceedings.

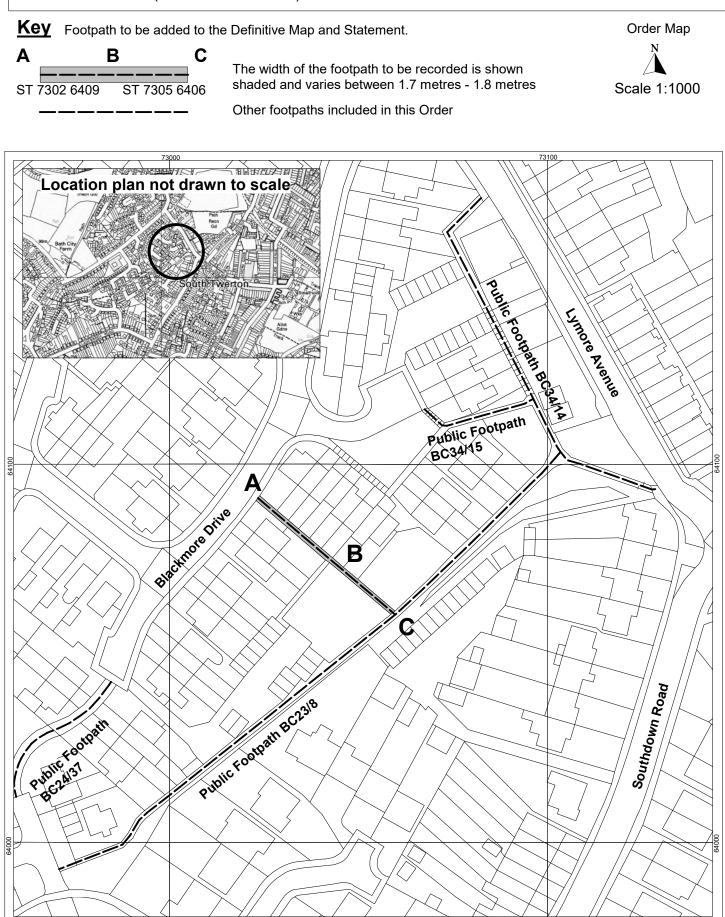
Bath & North East Somerset Council Public Footpath BC23/10 at Southdown Ward, Bath. City of Bath Definitive Map and Statement Modification Order (No.19 - Southdown) 2021





Reproduced from the Ordnance Survey mapping with the permission of the Controller of Her Majesty's Stationery Office © Crown Copyright. License number 100023334 Unauthorised reproduction infringes Crown copyright and may lead to prosecution or civil proceedings.

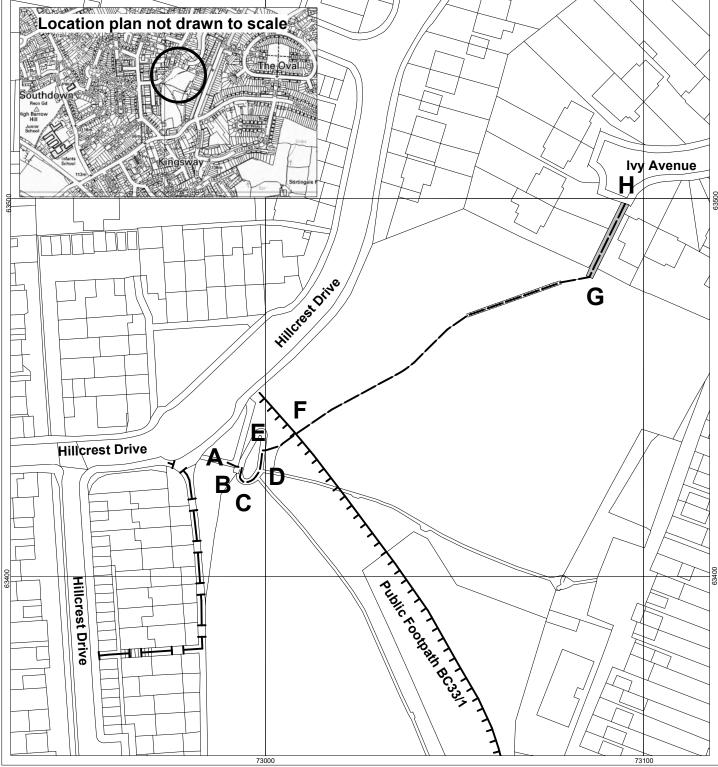
Bath & North East Somerset Council Public Footpath BC34/16 at Southdown Ward, Bath. City of Bath Definitive Map and Statement Modification Order (No.19 - Southdown) 2020



Reproduced from the Ordnance Survey mapping with the permission of the Controller of Her Majesty's Stationery Office © Crown Copyright. License number 100023334 Unauthorised reproduction infringes Crown copyright and may lead to prosecution or civil proceedings.

Bath & North East Somerset Council Public Footpath BC23/19 at Southdown Ward, Bath. City of Bath Definitive Map and Statement Modification Order (No.19 - Southdown) 2021

Key Footpath to be added to the Definitive Map and Statement. Order Map The width of the footpath to be recorded is shown BCDEFGH Α shaded and varies between 1.8 metres - 2.0 metres Between Points A and G the width of the footpath is 1.8 metres ST 7309 6349 Scale 1:1000 ST 7298 6343 Unaffected other path - -Public footpath already legally recorded 73000



Reproduced from the Ordnance Survey mapping with the permission of the Controller of Her Majesty's Stationery Office © Crown Copyright. License number 100023334 Unauthorised reproduction infringes Crown copyright and may lead to prosecution or civil proceedings.

Bath & North East Somerset Council Public Footpath BC24/4 at Southdown Ward, Bath. City of Bath Definitive Map and Statement Modification Order (No.19 - Southdown) 2020

**Key** Footpath to be added to the Definitive Map and Statement. Order Map Α В С The width of the footpath to be recorded is shown shaded and varies between 1.8 metres - 6.1 metres Scale 1:1000 ST 7292 6418 ST 7290 6404 Other footpaths included in this Order STAT. Location plan not drawn to scale Charles I. I. laying Innox Α The Hollow В Blackmore Drive 4100  $\bigotimes$ Langdon Road Public ath BC24131

Reproduced from the Ordnance Survey mapping with the permission of the Controller of Her Majesty's Stationery Office © Crown Copyright. License number 100023334 Unauthorised reproduction infringes Crown copyright and may lead to prosecution or civil proceedings.

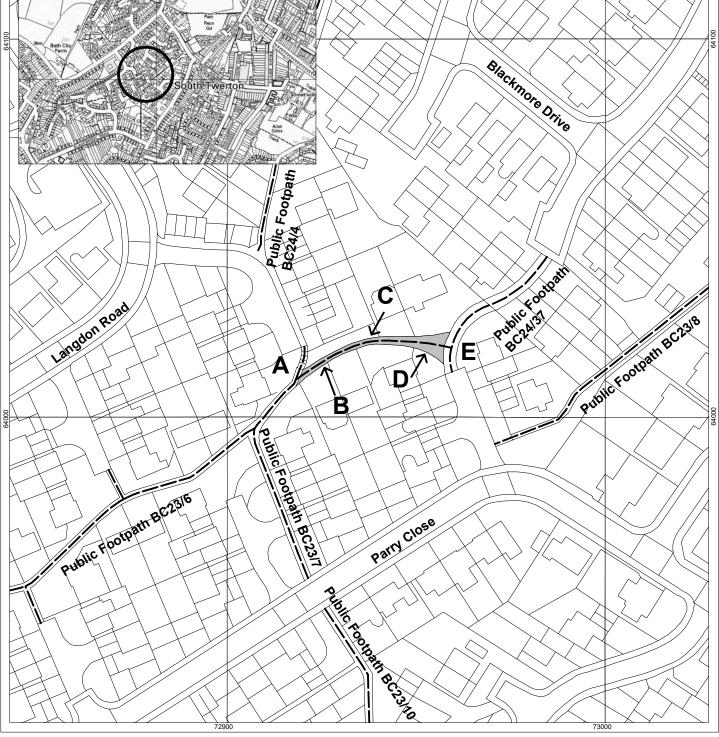
Public Footpath

Public Footpath

Bath & North East Somerset Council

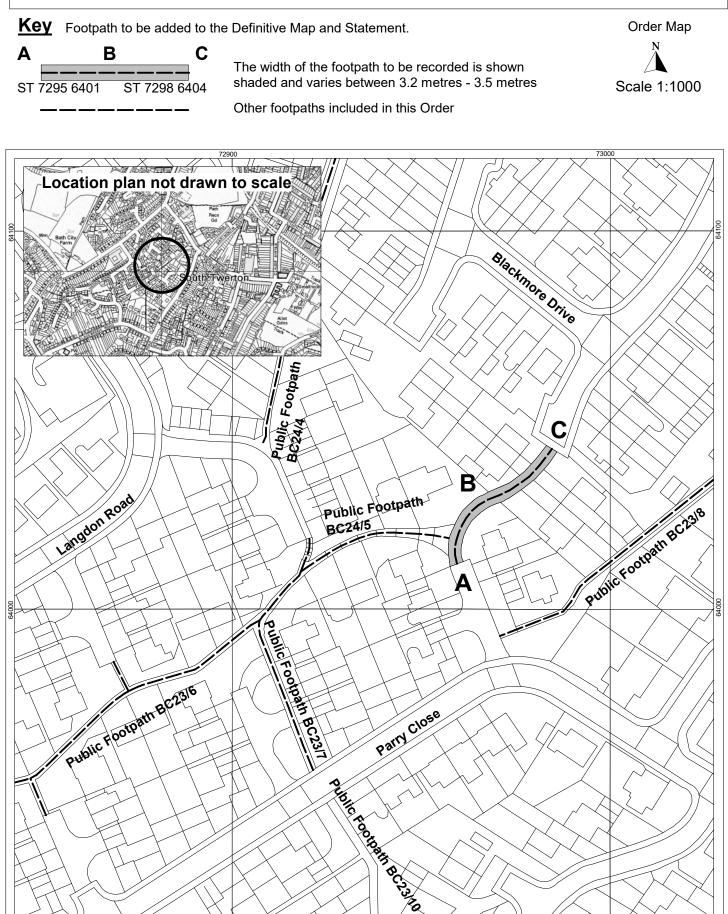
Public Footpath BC24/5 at Southdown Ward, Bath. City of Bath Definitive Map and Statement Modification Order (No.19 - Southdown) 2020

**Key** Footpath to be added to the Definitive Map and Statement. Order Map Α Β С D Ε The width of the footpath to be recorded is shown shaded and varies between 1.8 metres - 8.7 metres Scale 1:1000 ST 7291 6400 ST 7295 6401 Other footpaths included in this Order 7300 पार्थस्य अन्य स्वाम Location plan not drawn to scale Rec



Reproduced from the Ordnance Survey mapping with the permission of the Controller of Her Majesty's Stationery Office © Crown Copyright. License number 100023334 Unauthorised reproduction infringes Crown copyright and may lead to prosecution or civil proceedings.

Bath & North East Somerset Council Public Footpath BC24/37 at Southdown Ward, Bath. City of Bath Definitive Map and Statement Modification Order (No.19 - Southdown) 2020

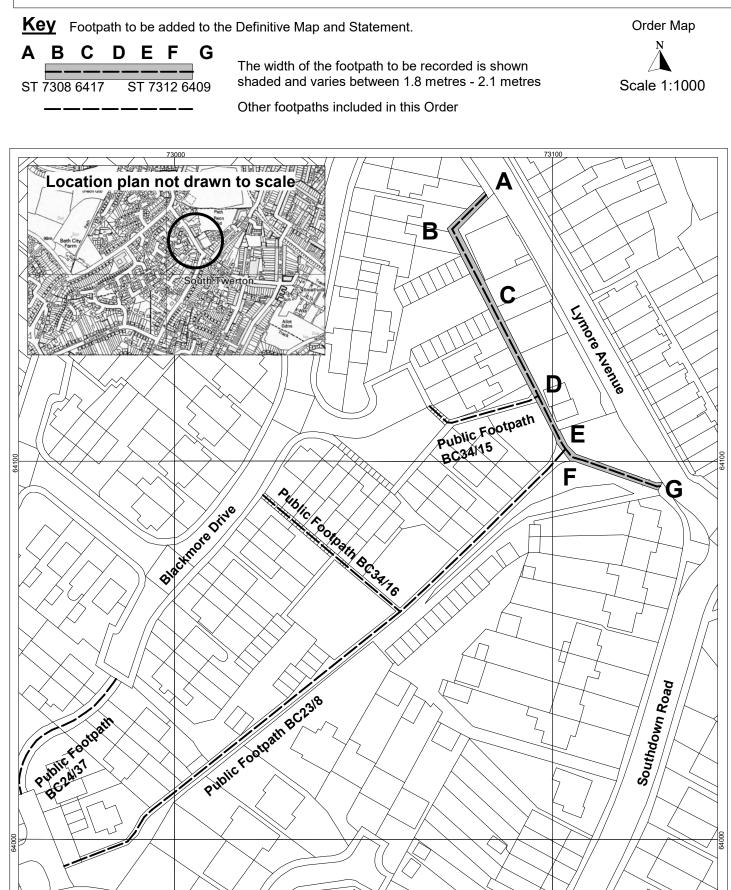


Reproduced from the Ordnance Survey mapping with the permission of the Controller of Her Majesty's Stationery Office © Crown Copyright. License number 100023334 Unauthorised reproduction infringes Crown copyright and may lead to prosecution or civil proceedings.

73000

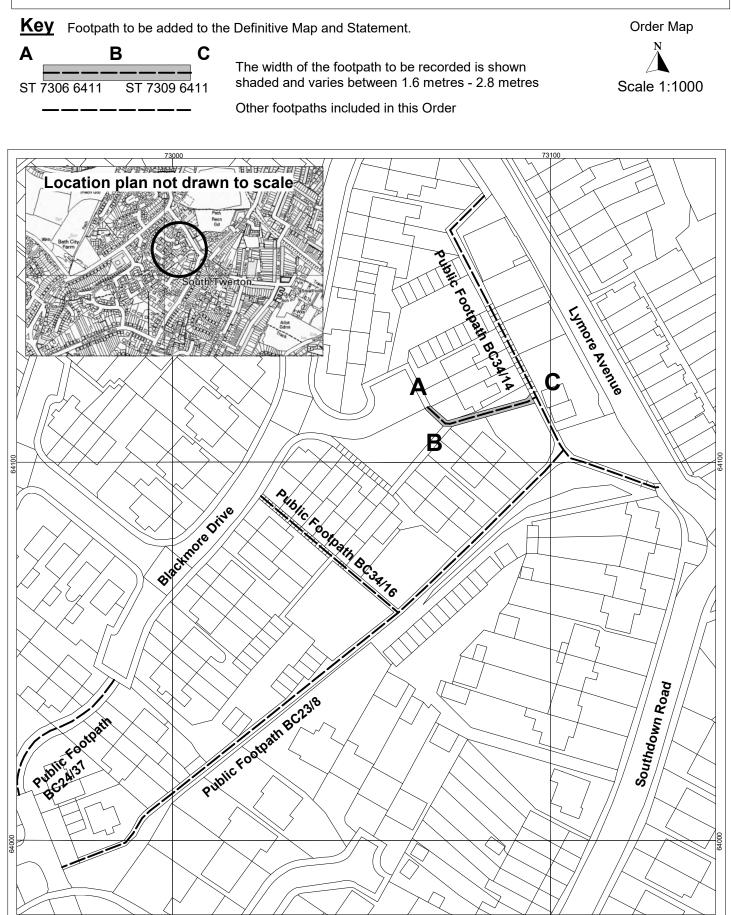
Bath & North East Somerset Council

Public Footpath BC34/14 at Southdown Ward, Bath. City of Bath Definitive Map and Statement Modification Order (No.19 - Southdown) 2020



Reproduced from the Ordnance Survey mapping with the permission of the Controller of Her Majesty's Stationery Office © Crown Copyright. License number 100023334 Unauthorised reproduction infringes Crown copyright and may lead to prosecution or civil proceedings.

Bath & North East Somerset Council Public Footpath BC34/15 at Southdown Ward, Bath. City of Bath Definitive Map and Statement Modification Order (No.19 - Southdown) 2020



Reproduced from the Ordnance Survey mapping with the permission of the Controller of Her Majesty's Stationery Office © Crown Copyright. License number 100023334 Unauthorised reproduction infringes Crown copyright and may lead to prosecution or civil proceedings.