WILDLIFE AND COUNTRYSIDE ACT 1981

CITY OF BATH DEFINITIVE MAP AND STATEMENT

BATH AND NORTH EAST SOMERSET COUNCIL CITY OF BATH DEFINITIVE MAP AND STATEMENT MODIFICATION ORDER (No. 16 – WIDCOMBE) 2019

This Order is made by Bath and North East Somerset Council under section 53(2)(b) of the Wildlife and Countryside Act 1981 ('the Act') because it appears to that authority that the City of Bath Definitive Map and Statement require modification in consequence of the occurrence of an event specified in section 53(3)(c)(i), namely, the discovery by the authority of evidence which (when considered with all other relevant evidence available to them) shows that rights of way which are not shown in the map and statement subsist or are reasonably alleged to subsist over land in the area to which the map relates, being rights of way such that the land over which the rights subsist are public paths and an event specified in section 53(3)(c)(iii) namely, the discovery by the authority of evidence which (when considered with all other relevant evidence available to them) shows that any other particulars contained in the map and statement require modification.

The authority has consulted with every local authority whose area includes the land to which the order relates. The Bath and North East Somerset Council hereby order that:

- 1. For the purposes of this order the relevant date is 1st March 2019.
- 2. The City of Bath Definitive Map and Statement shall be modified as described in Part I and Part II of the Schedule and shown on the map attached to the Order.
- 3. This order shall take effect on the date it is confirmed and may be cited as the Bath and North East Somerset Council City of Bath Definitive Map and Statement Modification Order (No. 16 Widcombe) 2019.

Given under the Common Seal of the Bath and North East Somerset Council the 21st day of March 2019.

The COMMON SEAL of the BATH AND NORTH EAST SOMERSET COUNCIL was hereunto affixed in the presence of:-

Cani-Am R. En

Authorised signatory



In pursuance of its powers conferred by Schedule 15 to the Wildlife and Countryside Act 1981, the authority hereby confirms the foregoing order

The COMMON SEAL of the BATH AND NORTH EAST SOMERSET COUNCIL

was hereunto affixed this 27 day of Time 2019 in the presence of:-

Authorised signatory



SCHEDULE

PART I

Modification of Definitive Map

Description of paths or ways to be added

BC44/1

A public footpath commencing at a junction with Lower Oldfield Park at Grid Reference ST 7427 6430 (Point A on the map numbered Part 1, attached to this Order) and proceeding in a generally northerly direction down steps for approximately 2 metres to Grid Reference ST 7427 6431 (Point B on the Order Map). The footpath continues for approximately 30 metres to grid reference ST 7427 6434 (Point C on the Order Map). The footpath turns in a generally easterly direction for approximately 21 metres to Grid Reference ST 7429 6434 (Point D on the Order Map). The footpath turns in a generally north-north-easterly direction for approximately 58 metres to Westmoreland Station Road at Grid Reference ST 7431 6439 (Point E on the Order Map).

BC44/25

A public footpath commencing from a junction with Wells Road (old course) at Grid Reference ST 7486 6431 (Point A on the map numbered Part 2, attached to this Order) and proceeding in a generally northerly direction for approximately 5 metres down steps to Grid Reference ST 7486 6431 (Point B on the Order Map). The footpath continues in a generally north-north-easterly direction for approximately 35 metres to Lower Bristol Road at Grid Reference ST 7487 6435 (Point C on the Order Map).

BC44/26

A public footpath commencing from a junction with Oak Street at Grid Reference ST 7469 6431 (Point A on the map numbered Part 3, attached to this Order) and proceeding in a generally easterly direction for approximately 31 metres to Grid Reference ST 7472 6431 (Point B on the Order Map). The footpath turns in a generally southerly direction for approximately 4 metres to steps at Grid Reference ST 7472 6431 (Point C on the Order Map). The footpath continues up the steps for approximately 7 metres to Wells Road at Grid Reference ST 7472 6430 (Point D on the Order Map).

BC44/27

A public footpath commencing from a junction with Upper Oldfield Park at Grid Reference ST 7435 6411 (Point A on the map numbered Part 4, attached to this Order) and proceeding in a generally northerly direction for approximately 37 metres to steps at Grid Reference ST 7435 6415 (Point B on the Order Map). The footpath continues down the steps for approximately 6 metres to Grid Reference ST 7435 6415 (Point C on the Order Map). The footpath continues for approximately 140 metres to Lower Oldfield Park at Grid Reference ST 7434 6429 (Point D on the Order Map).

BC44/28

A public footpath commencing from a junction with Wells Road at Grid Reference ST 7472 6429 (Point A on the map numbered Part 5, attached to this Order) and proceeding in a generally southerly direction up steps for approximately 48 metres to Magdalen Avenue at Grid Reference ST 7473 6424 (Point B on the Order Map).

BC44/29

A public footpath commencing from a junction with Wells Road at Grid Reference ST 7480 6429 (Point A on the map numbered Part 6, attached to this Order) and proceeding in a generally southerly direction up steps for approximately 16 metres to Grid Reference ST 7480 6427 (Point B on the Order Map). The footpath turns in a generally south-westerly direction and continues for approximately 27 metres to Grid Reference ST 7479 6425 (Point C on the Order Map). The footpath turns in a generally southerly direction and continues for approximately 12 metres to where the steps end at Grid Reference ST 7479 6424 (Point D on the Order Map). The footpath continues for approximately 3 metres to Grid Reference ST 7479 6424 (Point E on the Order Map) where it turns in a generally easterly direction. The footpath continues for approximately 5 metres to Grid Reference ST 7479 6423 (Point F on the Order Map) where it turns in a generally southerly direction. The footpath continues for approximately 1 metre to steps at Grid Reference ST 7479 6423 (Point G on the Order Map). The footpath continues up the steps for approximately 4 metres to Grid Reference ST 7479 6423 (Point H on the Order Map). The footpath continues for approximately 2 metres and turns in a generally easterly direction at Grid Reference ST 7479 6423 (Point I on the Order Map). The footpath continues for approximately 1 metre to steps at Grid Reference ST 7479 6423 (Point J on the Order Map). The footpath continues up the steps for approximately 2 metres to where the steps end at Grid Reference ST 7480 6423 (Point K on the Order Map). The footpath continues for approximately 2 metres to Holloway at Grid Reference ST 7480 6423 (Point L on the Order Map).

BC44/30

A public footpath commencing from a junction with Wells Road at Grid Reference ST 7462 6427 (Point A on the map numbered Part 7, attached to this Order) and proceeding in a generally south-south-easterly direction up steps for approximately 49 metres to Magdalen Avenue at Grid Reference ST 7463 6422 (Point B on the Order Map).

BC44/31

A public footpath commencing from a junction with Public Footpath AQ581 at Grid Reference ST 7498 6424 (Point A on the map numbered Part 8, attached to this Order) and proceeding in a generally south-easterly direction for approximately 30 metres to steps at Grid Reference ST 7501 6422 (Point B on the Order Map). The footpath continues up the steps for approximately 5 metres to where the steps end at Grid Reference ST 7501 6422 (Point C on the Order Map). The footpath continues for approximately 6 metres to Holloway at Grid Reference ST 7501 6421 (Point D on the Order Map).

BC44/32

A public footpath commencing from a junction with Public Footpath BC44/33 at Grid Reference ST 7483 6408 (Point A on the map numbered Part 9, attached to this Order) and proceeding in a generally north-easterly direction down steps for approximately 12 metres to Grid Reference ST 7483 6409 (Point B on the Order Map). The footpath turns in a generally easterly direction for approximately 3 metres to Grid Reference ST 7484 6409 (Point C on the Order Map). The footpath continues for approximately 15 metres to Grid Reference ST 7485 6409 (Point D on the Order Map). The footpath turns in a generally northerly direction down steps for approximately 37 metres to Grid Reference ST 7485 6412 (Point E on the Order Map). The footpath turns in a generally north-westerly direction down steps for approximately 15 metres to Grid Reference ST 7485 6414 (Point F on the Order

Map). The footpath continues for approximately 14 metres to a junction with Public Footpath BC44/34 at Grid Reference ST 7483 6414 (Point G on the Order Map). The footpath turns in a generally north-north-easterly direction for approximately 2 metres to steps at Grid Reference ST 7484 6414 (Point H on the Order Map). The footpath continues down the steps for approximately 7 metres to where the steps end at Grid Reference ST 7484 6415 (Point I on the Order Map). The footpath continues for approximately 4 metres to Public Footpath AQ582 at Grid Reference ST 7484 6415 (Point J on the Order Map).

BC44/33

A public footpath commencing from a junction with Holloway at Grid Reference ST 7471 6414 (Point A on the map numbered Part 10, attached to this Order) and proceeding in a generally east-south-easterly direction up steps for approximately 3 metres to Grid Reference ST 7471 6414 (Point B on the Order Map). The footpath continues for approximately 17 metres to a junction with Public Footpath BC44/34 at Grid Reference ST 7473 6413 (Point C on the Order Map). The footpath turns in a generally southerly direction for approximately 3 metres to steps at Grid Reference ST 7473 6413 (Point D on the Order Map). The footpath continues up the steps for approximately 2 metres to Grid Reference ST 7473 6413 (Point E on the Order Map). The footpath turns in a generally west-south-westerly direction for approximately 51 metres to Grid Reference ST 7468 6411 (Point F on the Order Map). The footpath continues up steps for approximately 6 metres to Grid Reference ST 7467 6411 (Point G on the Order Map). The footpath turns in a generally south-easterly direction for approximately 1 metre to where the steps end at Grid Reference ST 7467 6411 (Point H on the Order Map). The footpath turns in a generally east-south-easterly direction for approximately 31 metres to Grid Reference ST 7470 6410 (Point I on the Order Map). The footpath continues for approximately 39 metres to Grid Reference ST 7474 6409 (Point J on the Order Map). The footpath continues for approximately 5 metres to a junction with public footpath CQ109 at Grid Reference ST 7474 6409 (Point K on the Order Map). The footpath continues in a generally easterly direction for approximately 51 metres to Grid Reference ST 7479 6409 (Point L on the The footpath turns in a generally east-south-easterly direction for Order Map). approximately 33 metres to a junction with Public Footpath BC44/32 at Grid Reference ST 7483 6408 (Point M on the Order Map). The footpath continues for approximately 178 metres to a junction with public footpath AQ59 at Grid Reference ST 7500 6402 (Point N on the Order Map). The footpath continues for approximately 61 metres to Grid Reference ST 7505 6400 (Point O on the Order Map). The footpath turns in a generally south-easterly direction for approximately 28 metres to Grid Reference ST 7507 6398 (Point P on the Order Map). The footpath turns in a generally easterly direction for approximately 108 metres to Grid Reference ST 7518 6397 (Point Q on the Order Map). The footpath turns in a generally south-easterly direction for approximately 26 metres to steps at Grid Reference ST 7521 6396 (Point R on the Order Map). The footpath continues down the steps for approximately 4 metres to Grid Reference ST 7521 6396 (Point S on the Order Map). The footpath turns in a generally easterly direction down the steps for approximately 7 metres to Grid Reference ST 7522 6396 (Point T on the Order Map). The footpath continues for approximately 40 metres to steps at a junction with Public Footpaths BC53/1 and BC53/2 at Grid Reference ST 7526 6397 (Point U on the Order Map). The footpath continues down the steps for approximately 40 metres to Grid Reference ST 7529 6399 (Point V on the Order Map). The footpath turns in a generally north-easterly direction for approximately 60 metres to Grid Reference ST 7534 6402 (Point W on the Order Map). The footpath turns in a generally north-north-westerly direction for approximately 74 metres

to where the steps end on Alexandra Road at Grid Reference ST 7531 6409 (Point X on the Order Map).

BC44/34

A public footpath commencing from a junction with Public Footpath BC44/33 at Grid Reference ST 7473 6413 (Point A on the map numbered Part 11, attached to this Order) and proceeding in a generally easterly direction for approximately 95 metres to Grid Reference ST 7482 6413 (Point B on the Order Map). The footpath continues down steps for approximately 20 metres to where the steps end at Grid Reference ST 7483 6414 (Point C on the Order Map). The footpath continues for approximately 2 metres to Public Footpath BC44/32 at Grid Reference ST 7483 6414 (Point D on the Order Map).

BC44/35

A public footpath commencing from a junction with Hayesfield Park at Grid Reference ST 7453 6406 (Point A on the map numbered Part 12, attached to this Order) and proceeding in a generally east-north-easterly direction for approximately 109 metres to steps at Grid Reference ST 7463 6411 (Point B on the Order Map). The footpath continues down the steps for approximately 5 metres to Grid Reference ST 7463 6412 (Point C on the Order Map). The footpath continues for approximately 2 metres to Holloway at Grid Reference ST 7463 6412 (Point D on the Order Map).

BC44/36

A public footpath commencing from a junction with Junction Road at Grid Reference ST 7416 6411 (Point A on the map numbered Part 13, attached to this Order) and proceeding in a generally east-south-easterly direction for approximately 215 metres to Public Footpath BC44/37 at Grid Reference ST 7435 6401 (Point B on the Order Map).

BC44/37

A public footpath commencing from a junction with Oldfield Road at Grid Reference ST 7435 6399 (Point A on the map numbered Part 14, attached to this Order) and proceeding in a generally northerly direction for approximately 17 metres to a junction with Public Footpath BC44/36 at Grid Reference ST 7435 6401 (Point B on the Order Map). The footpath continues for approximately 88 metres to Upper Oldfield Park at Grid Reference ST 7435 6410 (Point C on the Order Map).

BC54/43

A public footpath commencing from a junction with Lower Bristol Road at Grid Reference ST 7506 6431 (Point A on the map numbered Part 15, attached to this Order) and proceeding in a generally northerly direction for approximately 33 metres to the highway between Churchill Bridge and Southgate Bridge at Grid Reference ST 7506 6434 (Point B on the Order Map).

BC54/46

A public footpath commencing from a junction with Holloway at Grid Reference ST 7504 6421 (Point A on the map numbered Part 16, attached to this Order) and proceeding in a generally easterly direction for approximately 76 metres to St Mark's Road at Grid Reference ST 7521 6421 (Point B on the Order Map).

Variation of particulars of path or way

A new statement for BC44/1 shall be recorded as follows:

Status: Footpath

Length: Approximately 111 metres

Ward / Parish: Widcombe

Width: Varies between 1.4 metres – 2.6 metres, as shown shaded grey on the map numbered Part 1 included in the

Bath and North East Somerset Council, City of Bath Definitive Map and Statement Modification Order

(No.16 - Widcombe) 2019

Limitations: None

Description of Route					
From General Direction To					
County Road or Right of Way	Grid Reference		County Road or Right of Way	Grid Reference	
Lower Oldfield Park	ST 7427 6430	NNE	Westmoreland Station Road	ST 7431 6439	

General Description:

A public footpath commencing at a junction with Lower Oldfield Park at Grid Reference ST 7427 6430 and proceeding in a generally northerly direction down steps for approximately 2 metres to Grid Reference ST 7427 6431. The footpath continues for approximately 30 metres to Grid Reference ST 7427 6434. The footpath turns in a generally easterly direction for approximately 21 metres to Grid Reference ST 7429 6434. The footpath turns in a generally north-north-easterly direction for approximately 58 metres to Westmoreland Station Road at Grid Reference ST 7431 6439.

Variation of particulars of path or way

A new statement for BC44/25 shall be recorded as follows:

Status: Footpath

Length: Approximately 40 metres

Ward / Parish: Widcombe

Width: Varies between 1.7 metres – 1.9 metres, as shown shaded grey on the map numbered Part 2 included in the

Bath and North East Somerset Council, City of Bath Definitive Map and Statement Modification Order

(No.16 - Widcombe) 2019

Limitations: None

Description of Route					
From General Direction To					
County Road or Right of Way	Grid Reference		County Road or Right of Way	Grid Reference	
Wells Road (old course)	ST 7486 6431	NNE	Lower Bristol Road	ST 7487 6435	

General Description:

A public footpath commencing from a junction with Wells Road (old course) at Grid Reference ST 7486 6431 and proceeding in a generally northerly direction for approximately 5 metres down steps to Grid Reference ST 7486 6431. The footpath continues in a generally north-north-easterly direction for approximately 35 metres to Lower Bristol Road at Grid Reference ST 7487 6435.

Variation of particulars of path or way

A new statement for BC44/26 shall be recorded as follows:

Status: Footpath

Length: Approximately 42 metres

Ward / Parish: Widcombe

Width: Varies between 1.2 metres – 2.2 metres, as shown shaded grey on the map numbered Part 3 included in the

Bath and North East Somerset Council, City of Bath Definitive Map and Statement Modification Order

(No.16 - Widcombe) 2019

Limitations: None

Description of Route					
From General Direction To					
County Road or Right of Way	Grid Reference		County Road or Right of Way	Grid Reference	
Oak Street	ST 7469 6431	SE	Wells Road	ST 7472 6430	

General Description:

A public footpath commencing from a junction with Oak Street at Grid Reference ST 7469 6431 and proceeding in a generally easterly direction for approximately 31 metres to Grid Reference ST 7472 6431. The footpath turns in a generally southerly direction for approximately 4 metres to steps at Grid Reference ST 7472 6431. The footpath continues up the steps for approximately 7 metres to Wells Road at Grid Reference ST 7472 6430.

Variation of particulars of path or way

A new statement for BC44/27 shall be recorded as follows:

Status: Footpath

Length: Approximately 183 metres

Ward / Parish: Widcombe

Width: Varies between 1.5 metres – 1.9 metres, as shown shaded grey on the map numbered Part 4 included in the

Bath and North East Somerset Council, City of Bath Definitive Map and Statement Modification Order

(No.16 - Widcombe) 2019

Limitations: None

Description of Route					
From General Direction To					
County Road or Right of Way	Grid Reference		County Road or Right of Way	Grid Reference	
Upper Oldfield Park	ST 7435 6411	N	Lower Oldfield Park	ST 7434 6429	

General Description:

A public footpath commencing from a junction with Upper Oldfield Park at Grid Reference ST 7435 6411 and proceeding in a generally northerly direction for approximately 37 metres to steps at Grid Reference ST 7435 6415. The footpath continues down the steps for approximately 6 metres to Grid Reference ST 7435 6415. The footpath continues for approximately 140 metres to Lower Oldfield Park at Grid Reference ST 7434 6429.

Variation of particulars of path or way

A new statement for BC44/28 shall be recorded as follows:

Status: Footpath

Length: Approximately 48 metres

Ward / Parish: Widcombe

Width: Varies between 0.8 metres – 2.0 metres, as shown shaded grey on the map numbered Part 5 included in the

Bath and North East Somerset Council, City of Bath Definitive Map and Statement Modification Order

(No.16 - Widcombe) 2019

Limitations: None

Description of Route					
From General Direction To					
County Road or Right of Way	Grid Reference		County Road or Right of Way	Grid Reference	
Wells Road	ST 7472 6429	S	Magdalen Avenue	ST 7473 6424	

General Description:

A public footpath commencing from a junction with Wells Road at Grid Reference ST 7472 6429 and proceeding in a generally southerly direction up steps for approximately 48 metres to Magdalen Avenue at Grid Reference ST 7473 6424.

Variation of particulars of path or way

A new statement for BC44/29 shall be recorded as follows:

Status: Footpath

Length: Approximately 75 metres

Ward / Parish: Widcombe

Width: Varies between 1.7 metres – 1.9 metres, as shown shaded grey on the map numbered Part 6 included in the

Bath and North East Somerset Council, City of Bath Definitive Map and Statement Modification Order

(No.16 - Widcombe) 2019

Limitations: None

Description of Route					
From General Direction To					
County Road or Right of Way	Grid Reference		County Road or Right of Way	Grid Reference	
Wells Road	ST 7480 6429	S	Holloway	ST 7480 6423	

General Description:

A public footpath commencing from a junction with Wells Road at Grid Reference ST 7480 6429 and proceeding in a generally southerly direction up steps for approximately 16 metres to Grid Reference ST 7480 6427. The footpath turns in a generally south-westerly direction and continues for approximately 27 metres to Grid Reference ST 7479 6425. The footpath turns in a generally southerly direction and continues for approximately 12 metres to where the steps end at Grid Reference ST 7479 6424. The footpath continues for approximately 3 metres to Grid Reference ST 7479 6424 where it turns in a generally easterly direction. The footpath continues for approximately 5 metres to Grid Reference ST 7479 6423 where it turns in a generally southerly direction. The footpath continues for approximately 1 metre to steps at Grid Reference ST 7479 6423. The footpath continues for approximately 2 metres and turns in a generally easterly direction at Grid Reference ST 7479 6423. The footpath continues for approximately 1 metre to steps at Grid Reference ST 7479 6423. The footpath continues for approximately 1 metre to steps at Grid Reference ST 7479 6423. The footpath continues up the steps for approximately 2 metres to where the steps end at Grid Reference ST 7480 6423. The footpath continues for approximately 2 metres to Holloway at Grid Reference ST 7480 6423.

Variation of particulars of path or way

A new statement for BC44/30 shall be recorded as follows:

Status: Footpath

Length: Approximately 49 metres

Ward / Parish: Widcombe

Width: Varies between 2.8 metres – 6.1 metres as shown shaded grey on the map numbered Part 7 included in the

Bath and North East Somerset Council, City of Bath Definitive Map and Statement Modification Order

(No.16 - Widcombe) 2019

Limitations: None

Description of Route					
From General Direction To					
County Road or Right of Way	Grid Reference		County Road or Right of Way	Grid Reference	
Wells Road	ST 7462 6427	SSE	Magdalen Avenue	ST 7463 6422	

General Description:

A public footpath commencing from a junction with Wells Road at Grid Reference ST 7462 6427 and proceeding in a generally south-south-easterly direction up steps for approximately 49 metres to Magdalen Avenue at Grid Reference ST 7463 6422.

Variation of particulars of path or way

A new statement for BC44/31 shall be recorded as follows:

Status: Footpath

Length: Approximately 41 metres

Ward / Parish: Widcombe

Width: Varies between 1.9 metres – 4.8 metres, as shown shaded grey on the map numbered Part 8 included in the

Bath and North East Somerset Council, City of Bath Definitive Map and Statement Modification Order

(No.16 - Widcombe) 2019

Limitations: None

Description of Route				
From General Direction To				
County Road or Right of Way	Grid Reference		County Road or Right of Way	Grid Reference
Public Footpath AQ581	ST 7498 6424	SE	Holloway	ST 7501 6421

General Description:

A public footpath commencing from a junction with Public Footpath AQ581 at Grid Reference ST 7498 6424 and proceeding in a generally south-easterly direction for approximately 30 metres to steps at Grid Reference ST 7501 6422. The footpath continues up the steps for approximately 5 metres to where the steps end at Grid Reference ST 7501 6422. The footpath continues for approximately 6 metres to Holloway at Grid Reference ST 7501 6421.

Variation of particulars of path or way

A new statement for BC44/32 shall be recorded as follows:

Status: Footpath

Length: Approximately 109 metres

Ward / Parish: Widcombe

Width: Varies between 1.0 metres – 1.8 metres, as shown shaded grey on the map numbered Part 9 included in the

Bath and North East Somerset Council, City of Bath Definitive Map and Statement Modification Order

(No.16 - Widcombe) 2019

Limitations: None

Description of Route					
From General Direction To					
County Road or Right of Way	Grid Reference		County Road or Right of Way	Grid Reference	
Public Footpath BC44/33	ST 7483 6408	N	Public Footpath AQ582	ST 7484 6415	

General Description:

A public footpath commencing from a junction with Public Footpath BC44/33 at Grid Reference ST 7483 6408 and proceeding in a generally north-easterly direction down steps for approximately 12 metres to Grid Reference ST 7483 6409. The footpath turns in a generally easterly direction for approximately 3 metres to Grid Reference ST 7485 6409. The footpath turns in a generally northerly direction down steps for approximately 37 metres to Grid Reference ST 7485 6412. The footpath turns in a generally north-westerly direction down steps for approximately 15 metres to Grid Reference ST 7485 6414. The footpath continues for approximately 14 metres to a junction with Public Footpath BC44/34 at Grid Reference ST 7483 6414. The footpath turns in a generally north-north-easterly direction for approximately 2 metres to steps at Grid Reference ST 7484 6414. The footpath continues down the steps for approximately 7 metres to where the steps end at Grid Reference ST 7484 6415. The footpath continues for approximately 4 metres to Public Footpath AQ582 at Grid Reference ST 7484 6415.

Variation of particulars of path or way

A new statement for BC44/33 shall be recorded as follows:

Status: Footpath

Length: Approximately 868 metres

Ward / Parish: Widcombe

Width: Varies between 1.1 metres – 3.2 metres, as shown shaded grey on the map numbered Part 10 included in the

Bath and North East Somerset Council, City of Bath Definitive Map and Statement Modification Order

(No.16 - Widcombe) 2019

Limitations: None

Description of Route					
From General Direction To					
County Road or Right of Way	Grid Reference		County Road or Right of Way	Grid Reference	
Holloway	ST 7471 6414	Е	Alexandra Road	ST 7531 6409	

General Description:

A public footpath commencing from a junction with Holloway at Grid Reference ST 7471 6414 and proceeding in a generally east-south-easterly direction up steps for approximately 3 metres to Grid Reference ST 7471 6414. The footpath continues for approximately 17 metres to a junction with Public Footpath BC44/34 at Grid Reference ST 7473 6413. The footpath turns in a generally southerly direction for approximately 3 metres to steps at Grid Reference ST 7473 6413. The footpath continues up the steps for approximately 2 metres to Grid Reference ST 7473 6413. The footpath turns in a generally west-south-westerly direction for approximately 51 metres to Grid Reference ST 7468 6411. The footpath continues up steps for approximately 6 metres to Grid Reference ST 7467 6411. The footpath turns in a generally east-south-easterly direction for approximately 31 metres to Grid Reference ST 7470 6410. The footpath continues for approximately 39 metres to Grid Reference ST 7474 6409. The footpath continues for approximately 5 metres to a junction with public footpath CQ109 at Grid Reference ST 7479 6409. The footpath continues in a generally east-south-easterly direction for approximately 51 metres to Grid Reference ST 7479 6409. The footpath continues in a generally east-south-easterly direction for approximately 51 metres to Grid Reference ST 7479 6409. The footpath turns in a generally east-south-easterly direction for approximately 33 metres to a junction with Public Footpath BC44/32 at Grid Reference ST 7483 6408. The footpath continues for approximately 178 metres to a junction with public footpath AQ59 at Grid Reference ST 7483 6408.

Reference ST 7500 6402. The footpath continues for approximately 61 metres to Grid Reference ST 7505 6400. The footpath turns in a generally south-easterly direction for approximately 28 metres to Grid Reference ST 7507 6398. The footpath turns in a generally easterly direction for approximately 108 metres to Grid Reference ST 7518 6397. The footpath turns in a generally south-easterly direction for approximately 26 metres to steps at Grid Reference ST 7521 6396. The footpath continues down the steps for approximately 4 metres to Grid Reference ST 7521 6396. The footpath continues for approximately 40 metres to steps at a junction with Public Footpaths BC53/1 and BC53/2 at Grid Reference ST 7526 6397. The footpath continues down the steps for approximately 40 metres to Grid Reference ST 7529 6399. The footpath turns in a generally north-easterly direction for approximately 60 metres to Grid Reference ST 7534 6402. The footpath turns in a generally north-north-westerly direction for approximately 74 metres to where the steps end on Alexandra Road at Grid Reference ST 7531 6409.

Variation of particulars of path or way

A new statement for BC44/34 shall be recorded as follows:

Status: Footpath

Length: Approximately 117 metres

Ward / Parish: Widcombe

Width: Varies between 1.1 metres – 2.0 metres, as shown shaded grey on the map numbered Part 11 included in the

Bath and North East Somerset Council, City of Bath Definitive Map and Statement Modification Order

(No.16 - Widcombe) 2019

Limitations: None

Description of Route				
From General Direction To				
County Road or Right of Way	Grid Reference		County Road or Right of Way	Grid Reference
Public Footpath BC44/33	ST 7473 6413	E	Public Footpath BC44/32	ST 7483 6414

General Description:

A public footpath commencing from a junction with Public Footpath BC44/33 at Grid Reference ST 7473 6413 and proceeding in a generally easterly direction for approximately 95 metres to Grid Reference ST 7482 6413. The footpath continues down steps for approximately 20 metres to where the steps end at Grid Reference ST 7483 6414. The footpath continues for approximately 2 metres to Public Footpath BC44/32 at Grid Reference ST 7483 6414.

Variation of particulars of path or way

A new statement for BC44/35 shall be recorded as follows:

Status: Footpath

Length: Approximately 116 metres

Ward / Parish: Widcombe

Width: Varies between 2.6 metres – 4.6 metres, as shown shaded grey on the map numbered Part 12 included in the

Bath and North East Somerset Council, City of Bath Definitive Map and Statement Modification Order

(No.16 - Widcombe) 2019

Limitations: None

Description of Route					
From General Direction To					
County Road or Right of Way	Grid Reference		County Road or Right of Way	Grid Reference	
Hayesfield Park	ST 7453 6406	ENE	Holloway	ST 7463 6412	

General Description:

A public footpath commencing from a junction with Hayesfield Park at Grid Reference ST 7453 6406 and proceeding in a generally east-north-easterly direction for approximately 109 metres to steps at Grid Reference ST 7463 6411. The footpath continues down the steps for approximately 5 metres to Grid Reference ST 7463 6412. The footpath continues for approximately 2 metres to Holloway at Grid Reference ST 7463 6412.

Variation of particulars of path or way

A new statement for BC44/36 shall be recorded as follows:

Status: Footpath

Length: Approximately 215 metres

Ward / Parish: Widcombe

Width: Varies between 1.6 metres – 6.4 metres, as shown shaded grey on the map numbered Part 13 included in the

Bath and North East Somerset Council, City of Bath Definitive Map and Statement Modification Order

(No.16 - Widcombe) 2019

Limitations: None

Description of Route					
From		General Direction	То		
County Road or Right of Way	Grid Reference		County Road or Right of Way	Grid Reference	
Junction Road	ST 7416 6411	ESE	Public Footpath BC44/37	ST 7435 6401	

General Description:

A public footpath commencing from a junction with Junction Road at Grid Reference ST 7416 6411 and proceeding in a generally east-south-easterly direction for approximately 215 metres to Public Footpath BC44/37 at Grid Reference ST 7435 6401.

Variation of particulars of path or way

A new statement for BC44/37 shall be recorded as follows:

Status: Footpath

Length: Approximately 105 metres

Ward / Parish: Widcombe

Width: Varies between 1.6 metres – 4.3 metres, as shown shaded grey on the map numbered Part 14 included in the

Bath and North East Somerset Council, City of Bath Definitive Map and Statement Modification Order

(No.16 - Widcombe) 2019

Limitations: None

Description of Route				
From		General Direction	То	
County Road or Right of Way	Grid Reference		County Road or Right of Way	Grid Reference
Oldfield Road	ST 7435 6399	N	Upper Oldfield Park	ST 7435 6410

General Description:

A public footpath commencing from a junction with Oldfield Road at Grid Reference ST 7435 6399 and proceeding in a generally northerly direction for approximately 17 metres to a junction with Public Footpath BC44/36 at Grid Reference ST 7435 6401. The footpath continues for approximately 88 metres to Upper Oldfield Park at Grid Reference ST 7435 6410.

Variation of particulars of path or way

A new statement for BC54/43 shall be recorded as follows:

Status: Footpath

Length: Approximately 33 metres

Ward / Parish: Widcombe

Width: Varies between 5.0 metres – 8.5 metres, as shown shaded grey on the map numbered Part 15 included in the

Bath and North East Somerset Council, City of Bath Definitive Map and Statement Modification Order

(No.16 - Widcombe) 2019

Limitations: None

Description of Route				
From		General Direction	То	
County Road or Right of Way	Grid Reference		County Road or Right of Way	Grid Reference
Lower Bristol Road	ST 7506 6431	N	The highway between Churchill Bridge and Southgate Bridge	ST 7506 6434

General Description:

A public footpath commencing from a junction with Lower Bristol Road at Grid Reference ST 7506 6431 and proceeding in a generally northerly direction for approximately 33 metres to the highway between Churchill Bridge and Southgate Bridge at Grid Reference ST 7506 6434.

Variation of particulars of path or way

A new statement for BC54/46 shall be recorded as follows:

Status: Footpath

Length: Approximately 76 metres

Ward / Parish: Widcombe

Width: Varies between 1.4 metres – 7.4 metres, as shown shaded grey on the map numbered Part 16 included in the

Bath and North East Somerset Council, City of Bath Definitive Map and Statement Modification Order

(No.16 - Widcombe) 2019

Limitations: None

Description of Route				
From		General Direction	То	
County Road or Right of Way	Grid Reference		County Road or Right of Way	Grid Reference
Holloway	ST 7504 6421	E	St Mark's Road	ST 7512 6421

General Description:

A public footpath commencing from a junction with Holloway at Grid Reference ST 7504 6421 and proceeding in a generally easterly direction for approximately 76 metres to St Mark's Road at Grid Reference ST 7521 6421.

PART II

Modification of Definitive Statement Variation of particulars of path or way

The statement for BC53/1 shall be amended to read as follows:

Status: Footpath

Length: Approximately 320 metres

Ward / Parish: Widcombe

Width: Approx. 2.0 metres

Limitations: None

Description of Route					
From		General Direction	То		
County Road or Right of Way	Grid Reference		County Road or Right of Way	Grid Reference	
Junction of footpaths BC44/33 and BC53/2	ST 7526 6398	S	BC53/3	ST 7525 6370	

General Description:

From kissing gate at junction of paths BC44/33 and BC53/2 across field on average 12.0 metres from boundary with allotments, across second field on average 10.0 metres from boundary with school to footpath BC53/3.

PART II

Modification of Definitive Statement Variation of particulars of path or way

The statement for BC53/2 shall be amended to read as follows:

Status: Footpath

Length: Approximately 265 metres

Ward / Parish: Widcombe

Width: Approx. 2.0 metres

Limitations: None

Description of Route					
From		General Direction	То		
County Road or Right of Way	Grid Reference		County Road or Right of Way	Grid Reference	
Junction of footpaths BC44/33 and BC53/1	ST 7526 6398	SE/SSE	Greenway Lane	ST 7539 6376	

General Description:

From kissing gate at junction of paths BC44/33 and BC53/1 across fields to kissing gate at access and then onto Greenway Lane.

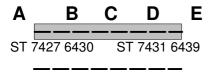
Part 1

Bath & North East Somerset Council

Public Footpath BC44/1 at Widcombe Ward, Bath. City of Bath Definitive Map and Statement Modification Order (No.16 - Widcombe) 2019

Key Footpath to be added to the Definitive Map and Statement.

Order Map

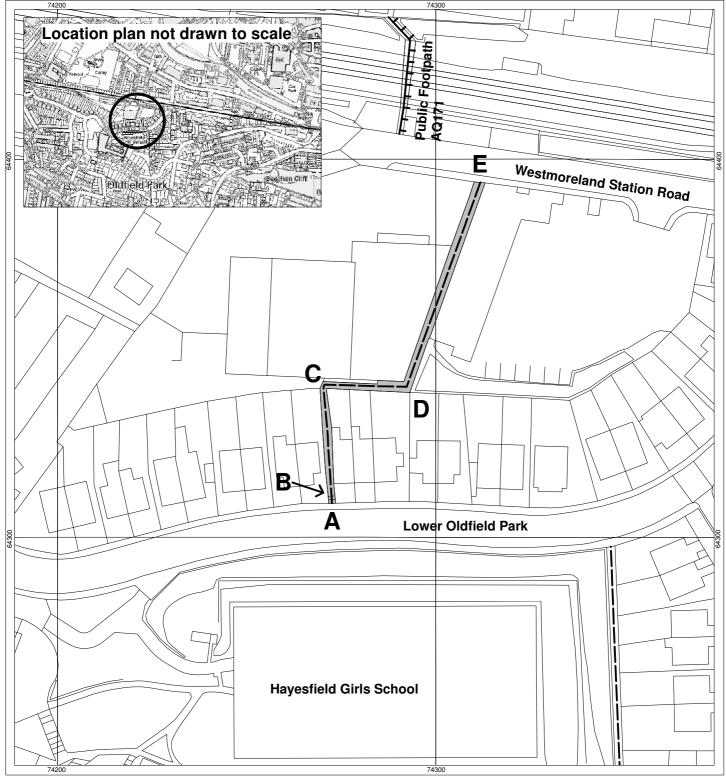


The width of the footpath to be recorded is shown shaded and varies between 1.4 metres - 2.6 metres

Scale 1:1000

Other footpaths included in this Order

Public footpath already legally recorded



Part 2

Bath & North East Somerset Council

Public Footpath BC44/25 at Widcombe Ward, Bath. City of Bath Definitive Map and Statement Modification Order (No.16 - Widcombe) 2019

Key Footpath to be added to the Definitive Map and Statement. Order Map The width of the footpath to be recorded is shown shaded and varies between 1.7 metres - 1.9 metres Scale 1:1000 ST 7486 6431 ST 7487 6435 Other footpaths included in this Order Public footpath already legally recorded Location plan not drawn to scale Public Footpath BCRIVI River Avon Lower Bristol Road Wood Street Public Footpath BQ60 Α Wells Road (old course) Wells Road

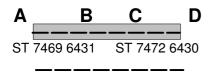
Part 3

Bath & North East Somerset Council

Public Footpath BC44/26 at Widcombe Ward, Bath. City of Bath Definitive Map and Statement Modification Order (No.16 - Widcombe) 2019

Key Footpath to be added to the Definitive Map and Statement.

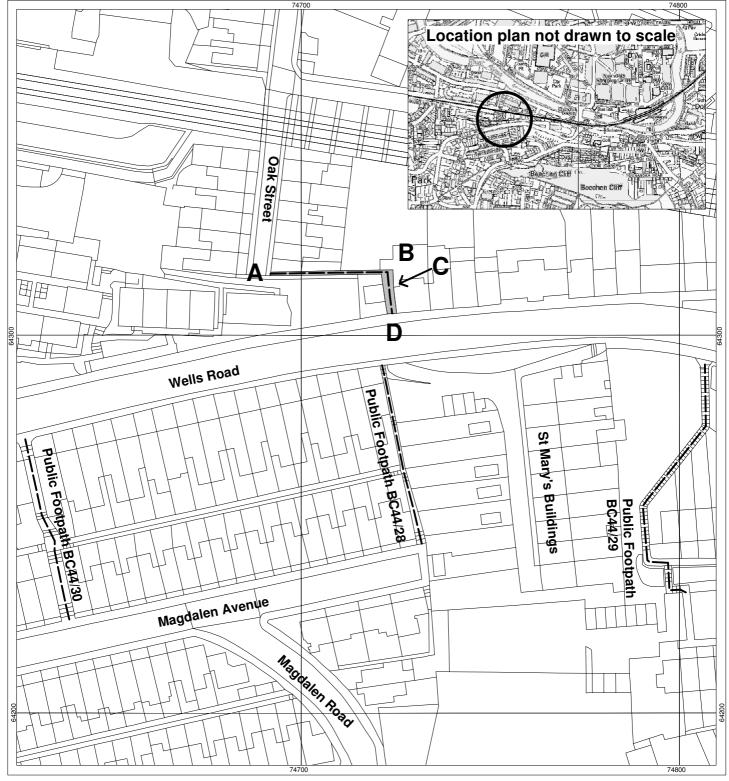
Order Map



The width of the footpath to be recorded is shown shaded and varies between 1.2 metres - 2.2 metres

Scale 1:1000

Other footpaths included in this Order



Part 4

Bath & North East Somerset Council

Public Footpath BC44/27 at Widcombe Ward, Bath. City of Bath Definitive Map and Statement Modification Order (No.16 - Widcombe) 2019

Key Footpath to be added to the Definitive Map and Statement.

Order Map

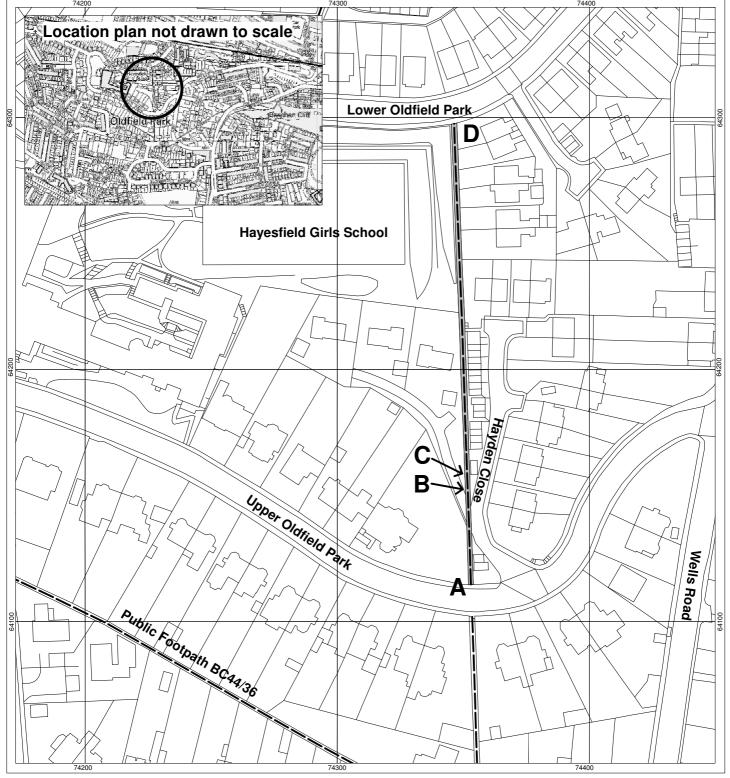


A B C D
ST 7435 6411 ST 7434 6429

The width of the footpath to be recorded is shown shaded and varies between 1.5 metres - 1.9 metres

Scale 1:1500

Other footpaths included in this Order



Part 5

Bath & North East Somerset Council

Public Footpath BC44/28 at Widcombe Ward, Bath. City of Bath Definitive Map and Statement Modification Order (No.16 - Widcombe) 2019

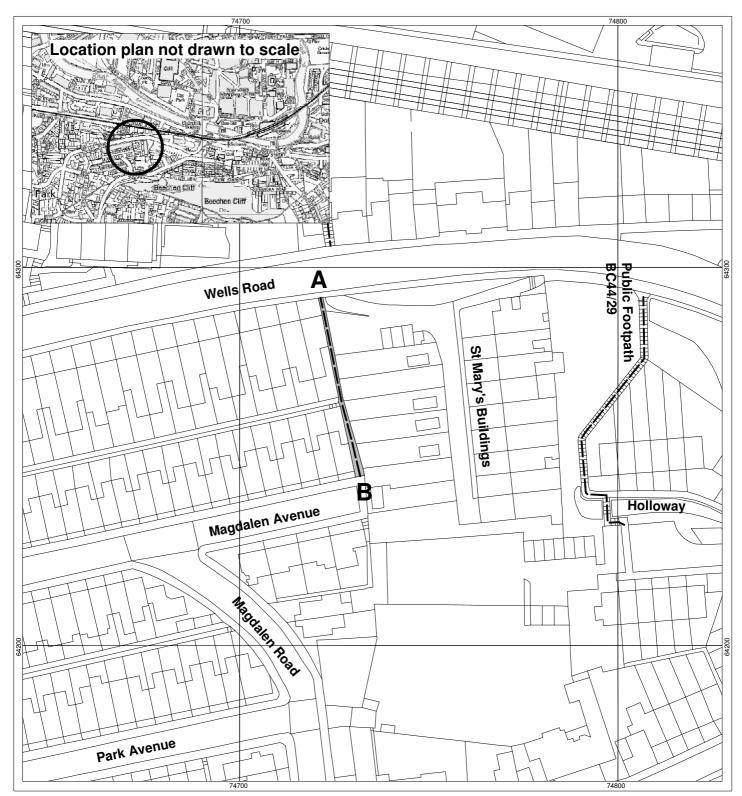
Footpath to be added to the Definitive Map and Statement.

A B The width of the footpath to be recorded is shown shaded and varies between 0.8 metres - 2.0 metres

Order Map

N Scale 1:1000

Other footpaths included in this Order



Bath & North East Somerset Council

Public Footpath BC44/29 at Widcombe Ward, Bath. City of Bath Definitive Map and Statement Modification Order (No.16 - Widcombe) 2019

Key Footpath to be added to the Definitive Map and Statement.

A B C D E F G H I J K L

The width of the footpath to be recorded is shown
ST 7480 6429

ST 7480 6423

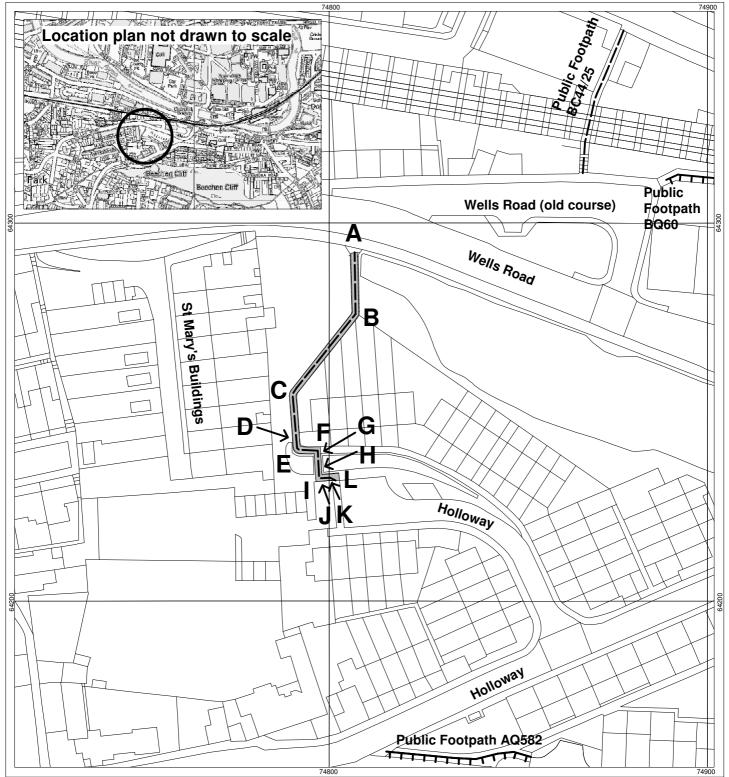
ST 7480 6429

ST 7480 6429

ST 7480 6429

Other footpaths included in this Order

Public footpath already legally recorded



Bath & North East Somerset Council

Public Footpath BC44/30 at Widcombe Ward, Bath. City of Bath Definitive Map and Statement Modification Order (No.16 - Widcombe) 2019

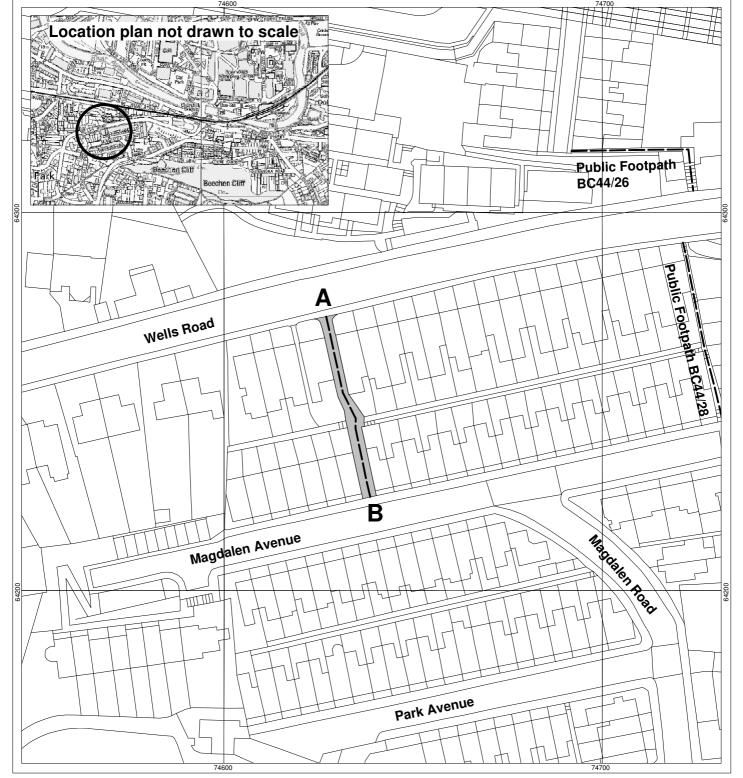
Key Footpath to be added to the Definitive Map and Statement.

Order Map

The width of the footpath to be recorded is shown shaded and varies between 2.8 metres - 6.1 metres

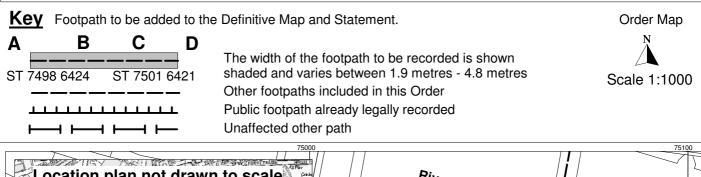
Other footpaths included in this Order

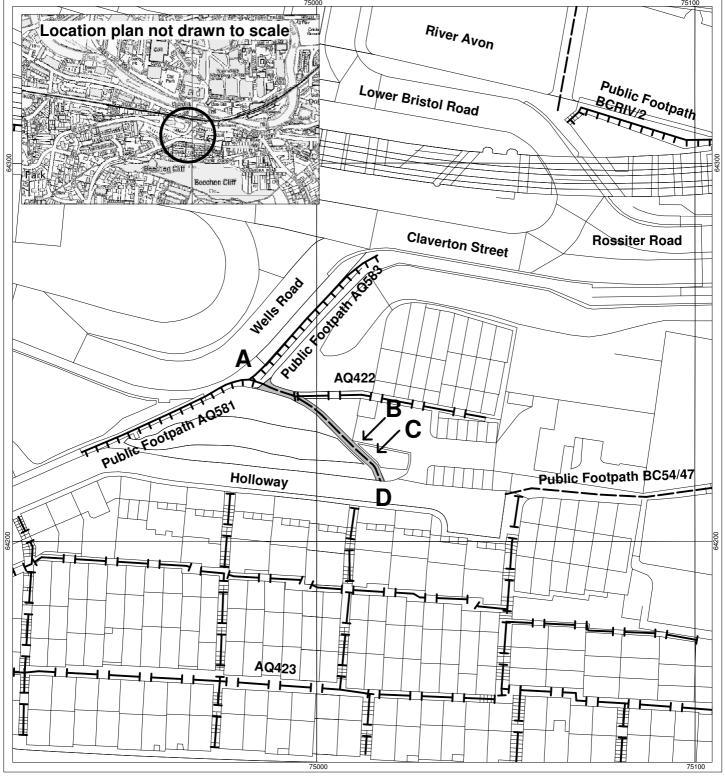
Other footpaths included in this Order



Bath & North East Somerset Council

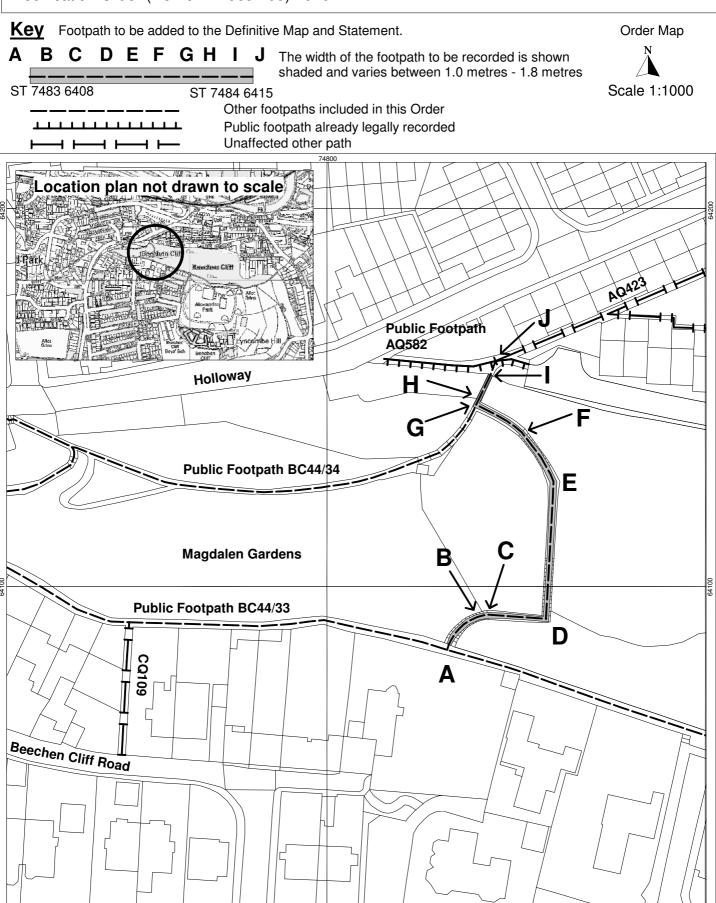
Public Footpath BC44/31 at Widcombe Ward, Bath. City of Bath Definitive Map and Statement Modification Order (No.16 - Widcombe) 2019





Bath & North East Somerset Council

Public Footpath BC44/32 at Widcombe Ward, Bath. City of Bath Definitive Map and Statement Modification Order (No.16 - Widcombe) 2019

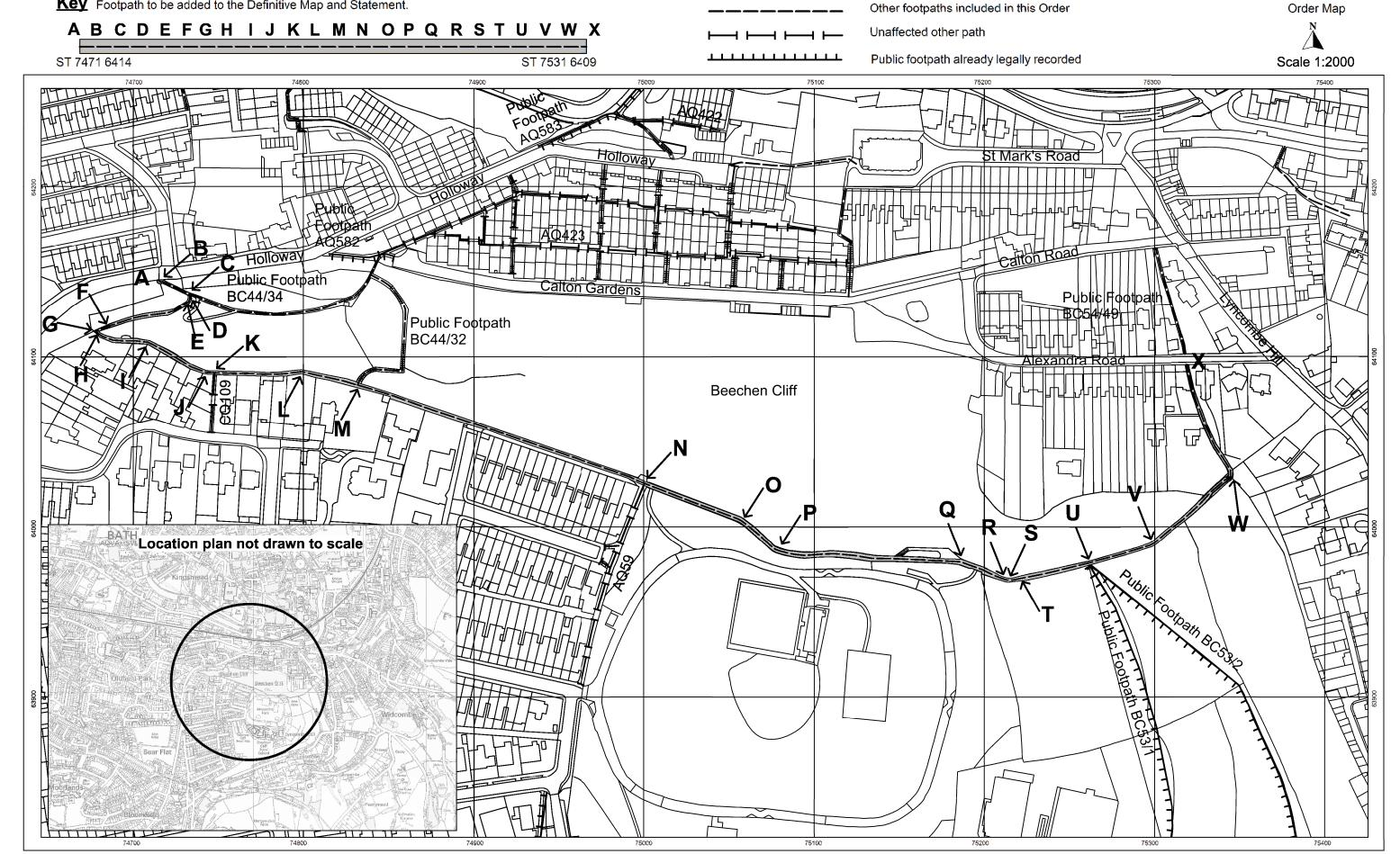


Key Footpath to be added to the Definitive Map and Statement.

Part 10

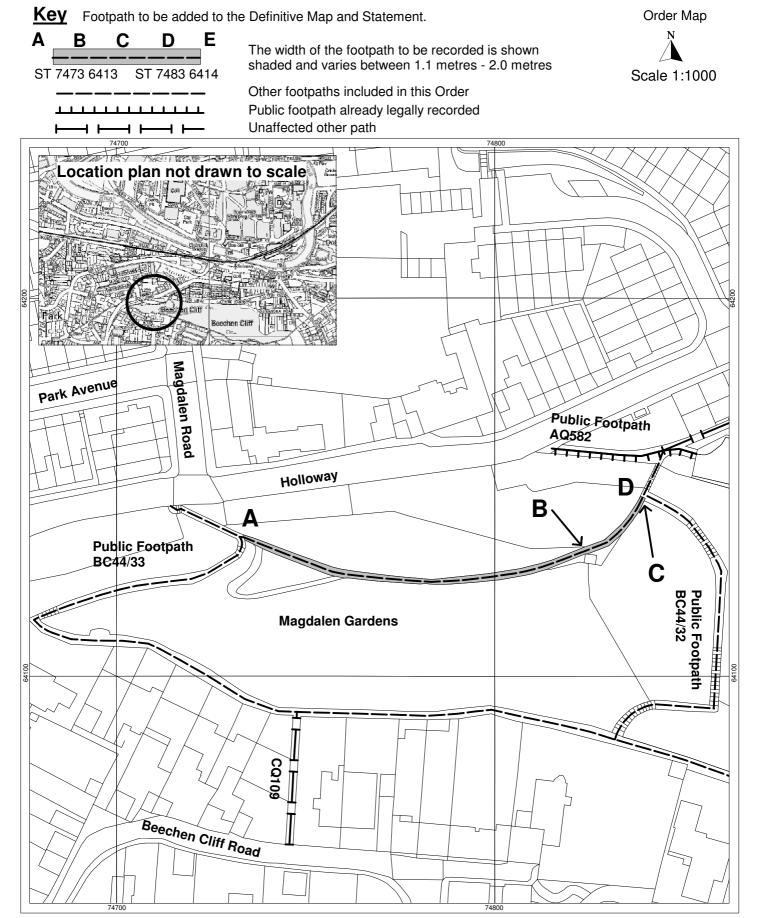
Bath & North East Somerset Council

Public Footpath BC44/33 at Widcombe Ward, Bath. City of Bath Definitive Map and Statement Modification Order (No.16 - Widcombe) 2019



Bath & North East Somerset Council

Public Footpath BC44/34 at Widcombe Ward, Bath. City of Bath Definitive Map and Statement Modification Order (No.16 - Widcombe) 2019



Part 12

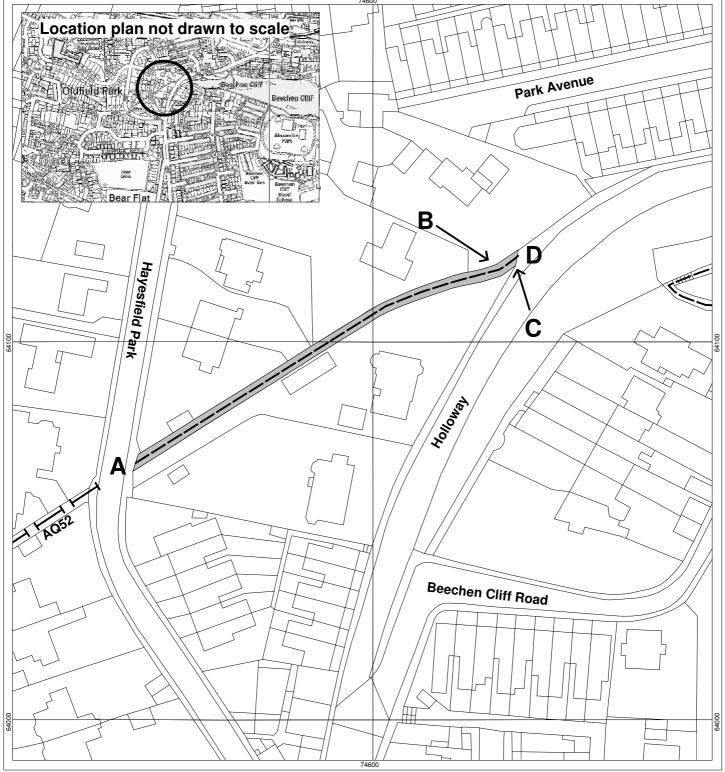
Bath & North East Somerset Council

Public Footpath BC44/35 at Widcombe Ward, Bath. City of Bath Definitive Map and Statement Modification Order (No.16 - Widcombe) 2019

Key Footpath to be added to the Definitive Map and Statement.

Order Map

B C D
The width of the footpath to be recorded is shown shaded and varies between 2.6 metres - 4.6 metres
Other footpaths included in this Order
Unaffected other path



Part 13

Bath & North East Somerset Council

Public Footpath BC44/36 at Widcombe Ward, Bath. City of Bath Definitive Map and Statement Modification Order (No.16 - Widcombe) 2019

Key

Footpath to be added to the Definitive Map and Statement.

A ST 7416 6411 ST 7435 6401

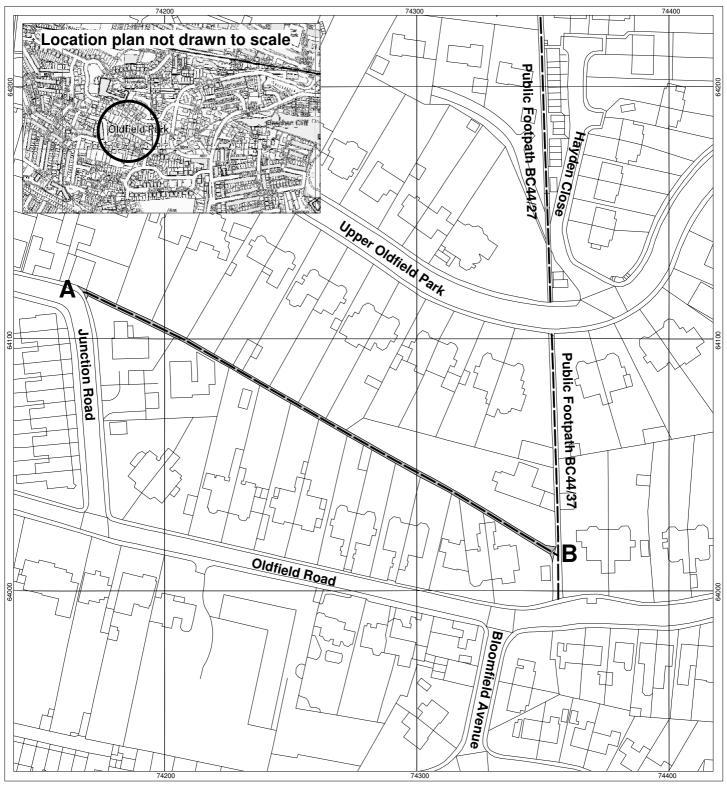
The width of the footpath to be recorded is shown shaded and varies between 1.6 metres - 6.4 metres

Other footpaths included in this Order

Order Map



Scale 1:1500



Part 14

Bath & North East Somerset Council

Public Footpath BC44/37 at Widcombe Ward, Bath. City of Bath Definitive Map and Statement Modification Order (No.16 - Widcombe) 2019

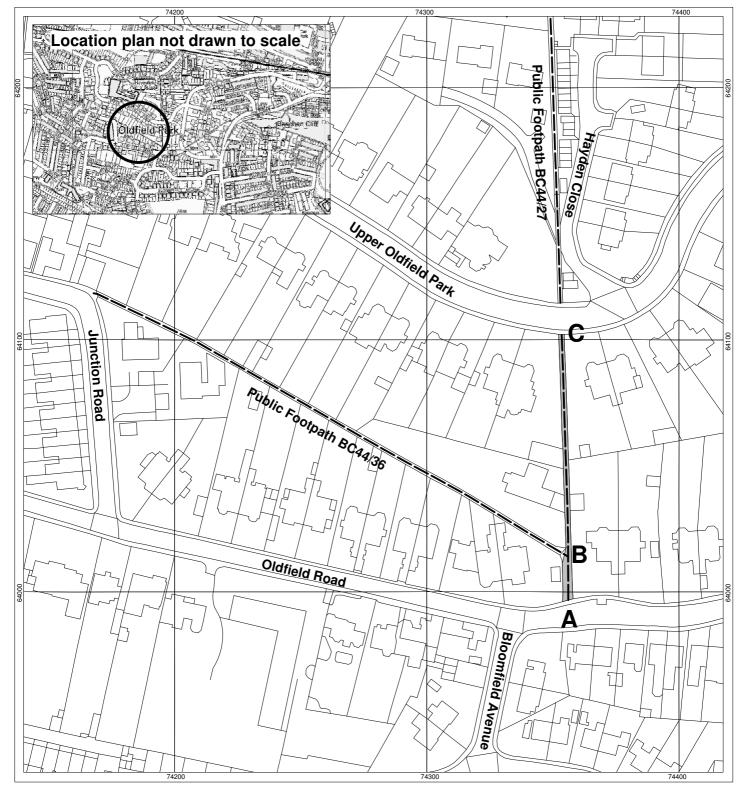
Footpath to be added to the Definitive Map and Statement.

A B C

The width of the footpath to be recorded is shown shaded and varies between 1.6 metres - 4.3 metres

Order Map

Scale 1:1500



Bath & North East Somerset Council

Public Footpath BC54/43 at Widcombe Ward, Bath. City of Bath Definitive Map and Statement Modification Order (No.16 - Widcombe) 2019

Footpath to be added to the Definitive Map and Statement.

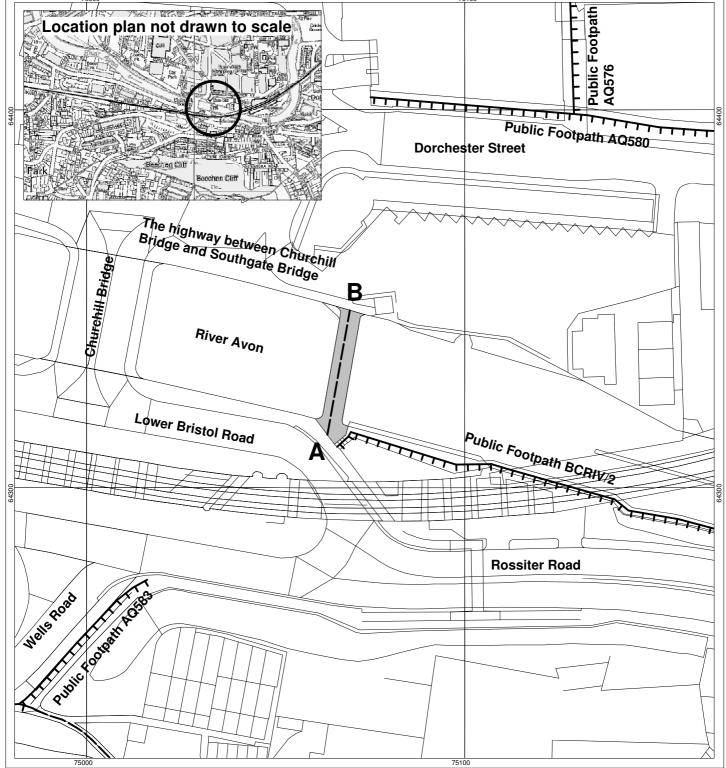
A B The width of the footpath to be recorded is shown shaded and varies between 5.0 metres - 8.5 metres

Order Map

N ST 7506 6431 ST 7506 6434

Other footpaths included in this Order

Public footpath already legally recorded



Part 16

Bath & North East Somerset Council

Public Footpath BC54/46 at Widcombe Ward, Bath. City of Bath Definitive Map and Statement Modification Order (No.16 - Widcombe) 2019

