Bath & North East Somerset Council

Schedule of Main Modifications to the Submitted Placemaking Plan January 2017

Bath and North East Somerset - The place to live, work and visit

Introduction

The Draft Placemaking Plan was submitted to the Secretary of State to be examined by an independent Planning Inspector in April 2016. The Examination hearings took place in September/October 2016. The Inspector has now written to the Council to confirm that the Examination can proceed to the consultation on the Main Modifications.

The Inspector is inviting comments on the Main Modifications to the Submitted Placemaking Plan. Main Modifications are those which the Inspector considers are necessary to make the plan sound/and or legally compliant. The Main Modifications are proposed without prejudice to the Inspector's final conclusions on the Placemaking Plan which will be informed by all representations submitted in response to this consultation.

It is expected that issues raised during this consultation on the Main Modifications will be considered through the written representations process and further hearing sessions will only be scheduled exceptionally. However, respondents should indicate on the representation form whether they would wish to be heard should the Inspector decide that further hearing is necessary.

The schedule below lists the Main Modifications in Plan order so that they can be read them alongside the Draft Placemaking Plan, comprising six volumes:

Volume 1 - District-wide	Volume 3 - Keynsham	Volume 5 - Rural Areas
Volume 2 - Bath	Volume 4 - Somer Valley	Volume 6 - Appendices

Each Modification has a unique reference number as shown in the left-hand column of the schedule. This schedule should also be read alongside the Sustainability Appraisal of the Main Modifications to the Submitted Placemaking Plan.

Please note that only comments on the proposed Main Modifications identified in the schedule can be accepted at this stage. This is not an opportunity to make comments on any other part of the Placemaking Plan.

Alongside the Main Modifications, the Council has produced a separate Schedule of Minor Proposed Changes on which you may also wish to comment. These changes are not considered necessary for the plan's soundness or legal compliance. In accordance with Planning Inspectorate examination procedural guidance¹ this schedule does not include any additional (factual or minor editorial) changes to the Placemaking Plan which the Council is entitled to make before it adopts the Placemaking Plan as these do not need to be subject to the formal examination process.

Please note that deletions to existing text are shown as strike through and additional text is shown as underlined.

¹ <u>https://www.gov.uk/government/uploads/system/uploads/attachment_data/file/531005/Procedural_Practice_in_the_Examination_of_Local_Plans_-_final.pdf</u>

MM Ref.	Policy/Para	Main modification
VOLUME	1 - DISTRICT-WID	E STRATEGY & POLICIES
MM1	Policy RA1, p.34	POLICY RA1 - DEVELOPMENT IN THE VILLAGES MEETING THE LISTED CRITERIA Amend the Policy paragraph after criterion b: Residential development on previously developed sites falling within the scope of Policy ED2B adjoining and closely related to the housing development boundary will be acceptable if the requirements of Policy ED2B and other relevant policies are met. Residential development on sites outside the Green Belt adjoining the housing development boundary at these villages will also be acceptable if identified in an adopted Neighbourhood Plan.
MM2	Policy RA2, p.34	POLICY RA2 - DEVELOPMENT IN VILLAGES OUTSIDE THE GREEN BELT NOT MEETING POLICY RA1 CRITERIA Amend the Policy paragraph after criterion c: Limited residential development on previously developed sites falling within the scope of Policy ED2B adjoining and closely related to the Housing Development Boundary will be acceptable if the requirements of Policy ED2B and other relevant policies are met. Limited residential development on sites adjoining the housing development boundary at these villages will also be acceptable if identified in an adopted Neighbourhood Plan.
MM3	Para 108, p.62	<i>First sentence:</i> In order to support the delivery of Core Strategy Policy CP3, it is expected that major development, <u>excluding industrial</u> <u>B2 and B8 uses</u> , will provide <u>sufficient</u> renewable energy on-site <u>to reduce</u> anticipated (regulated) energy use <u>carbon</u> <u>dioxide emissions</u> in buildings by at least 10%.
MM4	Para 112, p.63	Designing solar arrays as a complementary part of a building can enable the PV arrays to complement the aesthetic of a building or development and need not compromise the character of protected areas such as the World Heritage Site and Conservation Areas provided proposals are consistent with Policy HE1. When designing building-mounted solar arrays, consideration should be aesthetics and character in design choices in line with the Policy SCR2.
	Para 117, p.64	Where ground mounted arrays are proposed in the Green Belt, reference will also need to be made to relevant Green Belt policies. <u>Policies for the historic environment and landscape will also apply to proposals for ground mounted arrays.</u>
	Policy SCR3, p.64	Insert a new final paragraph to read: In all cases proposals will be expected to be consistent with the relevant design, heritage and landscape policies.

MM5	Para 130, p. 71	 Policy CP4 applies to allocated sites within the "Bath Central", "Bath Riverside" and "Keynsham High Street"; the "district heating priority areas" as shown in Diagram 5 and in more detail in the OS base maps within District Heating Opportunity Assessment Study- Part 5 (AECOM, 2010). The site allocations within Bath and Keynsham to which this policy applies include: Bath: Walcot Street/Cattlemarket site Central Riverside & Recreation Ground Manvers Street
MM6	Policy D.8, p.92	 POLICY D.8 - LIGHTING 1. Proposals for artificial lighting will only be permitted where: a. they would not give rise to an unacceptable level of illumination into the sky, open countryside, urban areas or villages; b. it can be demonstrated that additional lighting on site will have no detrimental impact on visual and residential amenity or local ecology; c. any adverse impact of lighting proposals in all new development, including light spill and energy use, is minimised through design or technological solutions (including the use of SMART lighting techniques) or by controlling the hours of use; d. safety is not compromised in low lit or dark public area. 2. Development will be expected to reduce or at best maintain existing light levels to protect or improve the darkness of rivers, watercourse or other ecological corridors in particular to protect or provide a functional dark route for European protected species. New internal lighting facilities with light spill to these features must be dimmable. 3. Lighting in public areas should be designed to a suitable level of illumination in accordance with BS 5489-1 2013 and where appropriate, ensure consistency with Bath Lighting Strategy and guidance and where necessary the hours of operation will be controlled by the use of conditions.
MM7	New para 230A, p.98	Add the following paragraph after para 230: In accordance with national planning guidance the Council will expect that <i>in all cases, land or site value should: reflect</i> policy requirements and planning obligations and, where applicable, any Community Infrastructure Levy charge. This

		<u>confirms the principle set out in the NPPF that where safeguards are necessary to make a particular development</u> <u>acceptable in planning terms, and these safeguards cannot be secured, planning permission will not be granted for</u> <u>unacceptable development</u> . In this context it is particularly important that developers ensure that the policy <u>requirement to sustain and enhance the District's historic environment is factored in land values and demonstrated in</u> <u>viability assessments</u> .
	Policy HE1,	POLICY HE1 - HISTORIC ENVIRONMENT
	p.99	Add the following paragraph to the end of Policy HE1:
		Where development viability assessments are required developers should demonstrate that the policy requirements, including to sustain and enhance the District's historic environment, have been considered and reflected in the land or site value.
MM8	Policy NE2A,	POLICY NE2A - LANDSCAPES SETTING OF SETTLEMENTS
	p.108	Any development should seek to conserve and enhance the landscape setting of settlements and their landscape character, views and features. Development that would result in harm <u>adverse impact</u> to the landscape setting of settlements <u>that cannot be adequately mitigated</u> will not be permitted.
MM9	Policy NE2B,	POLICY NE2B - EXTENSION OF RESIDENTIAL CURTILAGES GARDENS IN THE COUNTRYSIDE
	p.109	Proposals to extend residential curtilages garden land will be permitted provided it can <u>be</u> demonstrated that there are no adverse impacts on the setting of the site or property, residential amenity, local rural landscape character, key habitat features and/or ecological functions and that the proposed boundary treatment is sympathetic to the location <u>and that</u> <u>there is no conflict with Green Belt policy</u> .
MM10	Policy NE3, clauses 3c & 3d, p.112	 POLICY NE3 - SITES, SPECIES AND HABITATS c. for <u>UK</u> Priority Species and <u>UK Priority</u> Habitats, where the importance of the development and its need for that particular location is sufficient to override the value of the species or habitat;
		d. for locally important species <u>and habitats</u> , where the importance of the development and its need for that particular location is sufficient to override the value of the species or habitat;
MM11	Para 271, p.113	National planning policy requires that components of the local ecological networks are identified and mapped. This should include the hierarchy of international, national and locally designated sites of importance for biodiversity, wildlife corridors and stepping stones that connect them. Bath & North East Somerset's Ecological Networks comprises:

		- The Cotswolds Nature Improvement
		Area (NIA)
		- Strategic Nature Areas (SNAs)
		- Horseshoe Bat Foraging Corridor (Draft)
		- Protected Wildlife sites (Special Protection Areas, Special Areas of Conservation; Sites of Special Scientific Interest, Sites of Nature Conservation Interest, Local Nature Reserves)
		- UK Priority Habitats including conservation buffers/ restoration zones
		- Flood Zone 2
		- Local BAP Habitat (Post Industrial Sites)
MM12	Policy GB3,	POLICY GB3 - EXTENSIONS AND ALTERATIONS TO BUILDINGS IN THE GREEN BELT
	p.126	 Proposals to extend a building in the Green Belt will only be permitted provided they would not i) represent a disproportionate addition over and above the size of the original building. Or
		2. ii) Contribute to a deterioration in rural character as a result of the cumulative effect of building extensions.
MM13	Policy PCS2,	POLICY PCS2 - NOISE AND VIBRATION
	p.129	1 Development will only be permitted where it does not cause-to unacceptable increases in levels of noise and/or vibration that would have an significant adverse effect on health and quality of life, the natural or built environment or general amenity unless this can be minimised or mitigated to an acceptable level.
MM14	Para 373, p.146	National <u>p</u> Policy supports the principle of self-build. Councils have a duty to understand the demand/need for self build housing <u>maintain a self-build register and to 'have regard' to the register in carrying out planning and other functions.</u> <u>Councils also have a duty to grant planning permission in their administrative areas, for enough serviced plots of land to meet the demand for self-build and custom housebuilding. Further regulations are anticipated to fully implement the legislation on self-build. All references to self-build in the policy and supporting text mean self-build and custom housebuilding and Planning Act 2016.</u>
	Para 374, p.146	The Council <u>keeps a self-build register and</u> supports <u>the principle of</u> self-build provision as part of development sites and also as part of rural exceptions-sites for affordable housing and/or community land trust mechanisms. The Placemaking Plan-provides the opportunity to develop therefore includes a policy to encourage self-build although national policy inhibits a policy which require self build accommodation. There is now a workable planning definition of self build housing (introduced via the Government's Community Infrastructure Levy Exemption/Relief mechanism and the Custom

]	& Self Build Act 2015).
	Para 375, p.146	The Council has signed up to the Local Self Build Register (August, 2014) which will assist in gathering evidence of demand/need for self build housing in the district delivery of self-build units will be monitored against the demand for self-build plots as demonstrated by the self-build register. In the context of actual delivery and once further regulations are issued by government the Council will consider preparing a supplementary planning document to clarify implementation of the policy. There is also an opportunity to further address self-build provision through the review of the Plan.
MM15	New para 409A, p.159	LCR3 (5) Land at Silver Street (Midsomer Norton) is safeguarded for Norton Hill School, following the approval by the Education Funding Agency for primary school provision managed by Norton Hill School. This new primary school (630 places) will serve Midsomer Norton and surrounding areas. The safeguarded land could facilitate Norton Hill School to make more efficient use of their existing site for example by relocating playing pitches to the land at Silver Street to facilitate provision of the primary school. However, should a primary school be implemented and opened elsewhere to meet the needs of primary education of Midsomer Norton and surrounding areas the safeguarded land will no longer be needed.
MM16	Policy LCR7C, p.171	 POLICY LCR7C - COMMERCIAL RIDING ESTABLISHMENTS Proposals for commercial riding establishments will be permitted provided the site is well related to an existing bridleway network and there is: adequate land within the curtilage of the site to allow for the proper care of the horses adequate site supervision without the need for erection of residential accommodation adequate provision for the storage and disposal of animal waste no detriment to visual amenity resulting from the impact of jumps, fences and other equipment no unacceptable adverse impact on ground and soil erosion both on and off site no adverse impact upon other recreational uses in the locality, and no adverse impact on key ecological functions or key habitat integrity New buildings will only be permitted where clauses 1) – 7) are met, and the scale, siting and design have no adverse impact on landscape character. In the case of development in the Green Belt, proposals should be consistent with national Green Belt policy not have a materially greater impact than the present use on the openness of the Green Belt or would conflict with the purposes of

		including land within the Green Belt.
MM17	Para 494, p.184	Accounting for just over one third of total supply these locations the Strategic and Other Primary Industrial Estates are considered to be the most important concentrations of industrial land supply in the District. There are very strong economic reasons to retain them and they are afforded the highest level of protection in the Plan. <i>Para 494 proposed to be split with the second part renumbered as para 494a:</i> Un-named estates, smaller industrial clusters and standalone premises are subject to Policy ED2.B (unless allocated for another use in the site allocations section). They are still subject to protection, to guard against the wholesale and
		unsustainable redevelopment of industrial land supply to other higher value uses, but to a lesser degree.
MM18	Policy CR4 p.207	POLICY CR4 - DISPERSED LOCAL SHOPS Outside the centres defined in Core Strategy Policy CP12 and on the Policies Map, proposals for development of appropriately located small-scale local shops (less than 280sqm gross floorspace which provide for local needs) within a settlement with a defined Housing Development Boundary will be supported.
		Proposals over 280sqm gross floorspace will be considered against Policy CR1 and Policy CR2.
		Proposals for a change of use of an existing small-scale local shop must be supported by a viability assessment to demonstrate that the unit is not capable of continuing in retail use.
MM19	Para 582, p.210	The B&NES highway network remains heavily trafficked highlighting the need to undertake transport and access improvements and major capital infrastructure projects to facilitate growth in housing numbers and jobs to minimise the adverse effect of traffic, and to enable environmental improvement to be made to existing centres. The Council will continue to safeguard routes for the Whitchurch bypass and Temple Cloud/Clutton bypass and recognises the need for studies to assess the Saltford bypass and an A46/A36 link. The Council remains concerned with the impact of through traffic, particularly HGVs, on the WHS. This is compounded by the incomplete nature of the Trunk Road Network to the east of the city. The Council will work with neighbouring authorities, including Wiltshire Council, to address the problem of through traffic in Bath, particularly traffic that currently uses the A36-A46 route through the city and continue to press Highways England and Transport Ministers to take steps for solutions to be identified and funded in the next Road Investment Strategy to be published in 2020. The Council will also review the A4 corridor and, in particular, consider how best to improve the environment within Saltford and improve journey times and reliability between Bristol and Bath. This will include the options for a bypass of the village.

	core. In addition to the proposed East of Bath Park and Ride site, initial investigations suggest that the existing Park and
	Ride sites at Newbridge, Odd Down and Lansdown are likely to need further expansion to ensure the transport network
	can accommodate the Enhanced Park & Ride provision will help to remove a variety of vehicular trips from the city
	arising from both existing pressures and those associated with growth generated by the Enterprise Area. , beyond In
	addition to the Park & Ride enhancements improvements already implemented through the Bath Transport Package the
	existing Park and Ride sites at Newbridge, Odd Down and Lansdown are likely to need further expansion and a new Park
	& Ride site to the East of Bath provided to improve access from that side of the city. The locations of these expansions
	are indicated on the Bath Spatial Strategy diagram.
Para 623, p.218	The Council has a long established policy to develop a new Park and Ride facility to the east of Bath to improve access
	from that side of the city, and to further reduce traffic into the centre. An independent review of potential sites for a
	Park and Ride sites facility was carried out in 2013. The Council has also consulted with the public to help identify the
	most appropriate location. No final decision has been made on a preferred site. The general area under consideration is
	indicated on the Bath Spatial Strategy diagram for reference. In addition the strategy diagram also indicates the locations
	for the future expansion of existing Park & Ride sites.
Para 624, p.218	The Council has consulted with the public to help identify the most appropriate location (September/October 2015). No
	final decision has been made on which is the preferred site. The general area under consideration is indicated on the
	Bath Spatial Strategy diagram for
	reference.
Para 625 (to be	Policy ST6 will be used to assess Park and Ride schemes, both extensions to existing Park & Ride sites and a new facility
renumbered	to the East of Bath. The need for and benefits of extending existing sites and developing a new facility will need to be
624), p.218	weighed against the harm to environmental assets and, where relevant, the Green Belt. It is proposed that the following
	criteria in Policy ST6 guide the ball Park and Ride site development of the East of Bath Park and Ride site to ensure a
	consistency of approach. In the absence of any firm proposals and in the event that a Park and Ride scheme may come
	forward within the Plan period, aAll proposals should be thoroughly evaluated before approval to ensure that the most
	sustainable locations are selected, and that all relevant impacts are properly assessed. In particular, any proposal will be
	expected to be informed by an assessment of impact on the Outstanding Universal Value of the World Heritage Site and
	its Setting. This process should be undertaken by using the ICOMOS 'Guidance on Heritage Impact Assets for Cultural
	World Heritage Properties' and Historic England's Good Practice Advice 'The Setting of Heritage Assets' and applying the
	Council's Bath World Heritage Site Setting SPD. Any proposals for development within the Green Belt will have to comply
	with national Green Belt policy. The NPPF states that local transport infrastructure which can demonstrate a requirement

		for a Green Belt location is not inappropriate in <u>the</u> Green Belt, provided it preserves the openness of the Green Belt and does not conflict with the purposes of including land in the Green Belt. <u>Any proposal affecting the AONBs will need to take into account advice in the NPPF.</u>
	Policy ST6,	POLICY ST6 - PARK AND RIDE
	p.218	Development of new or expansion of existing Park and Ride sites will be permitted provided:
		a) that there is no unacceptable impact on environmental assets and amenity including the World Heritage Site and its setting_the Cotswolds AONB and Natura 2000 sites (SACs/SPA), clear and convincing justification is provided for any harm to the World Heritage Site or significance of other designated heritage asset, with the degree of public benefit weighed against the level of harm; and
		b) that proposals within the Cotswolds AONB accord with national policy for determining planning applications for major development within an AONB; and
		c) that proposals affecting European sites meet the provisions of Policy NE3; and
		b) d) that there is no unacceptable impact on <u>the</u> surrounding road network and its capacity to safely accommodate potential traffic generation; and
		c) e) provision is made for the needs of those with impaired mobility and for the safety and security of all users; and
		 d) f) in the case of Park and Ride development in the Green Belt, it can as necessary be demonstrated that there are not any more suitable or more sustainable alternative sites outside the is a requirement for a Green Belt location and it preserves the openness of the Green Belt and does not conflict with the purposes of including land in it.
		Applicants will also be required to demonstrate that the scheme complies with all other relevant national and local planning policies that affect the site and its location.
MM21	Policy ST7,	POLICY ST7 - TRANSPORT REQUIREMENTS FOR MANAGING DEVELOPMENT
	p.220	1 Development will be permitted providing the following provisions are met:
		a. highway safety is not prejudiced;
		b. safe and convenient access to and within the site for pedestrians, cyclists and those with a mobility impairment is provided or enhanced;
		c. suitable vehicular access;
		d. no introduction of traffic of excessive volume, size or weight onto an unsuitable road system or into an environmentally sensitive area;

		e. no traffic mitigation measures are required that would harm the historic or natural environment;
		f. provision made for any improvements to the transport system required to render the development proposal acceptable;
		g. secure and accessible cycle storage facilities.
		2 In the case of new development proposals, facilities for charging plug-in and other ultra-low emission vehicles will be sought where practicable.
		3 Transport assessments/ statements
		Planning applications for developments that generate significant levels of movement should be accompanied by a transport assessment or transport statement in accordance with National Planning Policy Framework and Planning Practice Guidance. Schemes will be expected to be tested through the Council's transport modelling, as necessary. 4 Parking:
		a. An appropriate level of on-site servicing and vehicle parking and cycle parking should be provided in accordance with the parking standards as set out in Schedule 2 - Parking Standards and in Schedule 1 - Parking for Disabled people.
		b . There should be no increase in on-street parking in the vicinity of the site which would affect highway safety and/or residential amenity.
		c. To ensure that parking standards are applied using a flexible approach departures from the prescribed minimum and maximum parking standards are able to be sought where specific circumstances can be demonstrated. Any reduction in minimum residential parking standards will require the completion of an accessibility assessment which will form the basis for any discount from the prescribed standard.
MM22	Para 639, p.222	For B1 uses in the City Centre the parking standard is 1 space 400 sq metres. For all other non- residential development uses, the parking standard will be zero provision within the City Centre Zone exclusive of any operational requirements such as servicing/ maintenance/loading, and accessible parking specifically for Blue Badge Holders, where some provision may be required. Any departure <u>above the prescribed parking standards for B1 uses will need to be fully justified</u> <u>including reasoning why greater use of more sustainable transport solutions is not a suitable alternative. or reduction in parking standards from the prescribed standards will need to be fully justified by an accessibility assessment and car parking management strategy. The accessibility assessment is discussed in more detail below.</u>
	Para 642A,	Any departure above the prescribed parking standards will need to be fully justified including reasoning why greater use
	p.222	of more sustainable transport solutions is not a suitable alternative. or reduction in parking spaces from the prescribed standards will need to be fully justified by an accessibility assessment and car parking management strategy. The

		accessibility assessment is discussed in more detail in a later section. Any car parking management strategy will need to include reference to offsite impacts, and existing/proposed residents' parking zones. All significant residential developments that consist of 10 or more dwellings in the City Centre Zone will require a parking assessment
	Para 645, p.222	The standards strike a balance between allowing proportionate and complementary parking provision in new developments, whilst at the same time not discouraging businesses from locating or expanding in Bath, or potentially transferring unmet parking demand onto residential streets. Any departure <u>above the prescribed parking standards will</u> <u>need to be fully justified including reasoning why greater use of more sustainable transport solutions is not a suitable alternative. Or Furthermore a significant reduction in proposed parking spaces from the prescribed <u>maximum</u> standards will need to be fully justified by an accessibility assessment and car parking management strategy. The accessibility assessment is discussed in more detail in a later section. This is to ensure that proposed parking is not reduced to the extent that it could lead to unmet parking demand being transferred onto nearby streets.</u>
	Para 655, p.223	The prescribed parking standards need to be considered in a sensitive and flexible way that reflects local circumstances. An accessibility assessment will be developed to assess the acceptability of potential departures from the prescribed <u>minimum</u> residential and non-residential parking standards <u>and significant reductions to the maximum non-residential</u> <u>parking standards</u> as set out in Schedule 2. This will help inform the implementation of Policy ST7.
VOLUME	2 – BATH	
MM23	Strategic Issues, Para 9, p.3	The strategy for the city must sustain and refine the critical contribution of tourism to the economy. This means protecting and enhancing the characteristics that make the city special, providing a high quality public realm and ensuring that an appropriate level and range of visitor accommodation is maintained. <u>The Bath Hotel Futures Study 2015</u> updates the evidence underpinning the Core Strategy and suggests a need for an increased level of visitor accommodation. It is the Council's intention to review hotel requirements as part of the Local Plan review.
MM24	Para 17, p.4	The development of the University of Bath and Bath Spa University requires strategic policy direction in order to secure the future of each institution, and to ensure that the student population does not continue to drive the student lettings market to the detriment of the normal private housing stock and existing communities. The recently revised growth aspirations of both the University of Bath and Bath Spa University is putting significant pressure on the city's housing stock for conversion to HMO's (Houses in Multiple Occupation), and the demand for purpose built student housing is competing with the Council's priorities of delivering housing and employment.
	Para 22, p.4	Whilst there are significant development opportunities within the city, there is not enough land in the city to meet the land use demands that have been identified by the evidence. This is because Bath is a small city with relatively few

		development sites. The unmet need is not considered to represent exceptional circumstances for developing in the Green Belt and in any case is not viewed as overriding the great weight that needs to be afforded to the significance of heritage assets, not least the World Heritage Site. The Council has therefore had to prioritise land uses for the limited land available. It has agreed that it will plan to meet its housing numbers and employment floorspace in full; will strive towards meeting the projected as well as the growth in hotel demand projected in evidence supporting the Core Strategy; and will accept that there is a shortfall in meeting the retail capacity identified for the whole plan period. The aspirations of the Universities are unlikely to be realised under this approach, but the Council will seek to enable their continued success as far as possible, so long as it does not put at risk the achievement of the plan priority land uses.
MM24	Policy B1, 8 (a), p.10	POLICY B1 - BATH SPATIAL STRATEGY 8. Tourism, Culture and Sport a: Manage the provision of around 1,000 new hotel bedrooms between 2011 & 2029-500-750 new hotel bedrooms to widen the accommodation offer for the city, increase overnight stays and the competitiveness of the Bath as a visitor and business destination.
MM25	New para 40a, p.14	In accordance with national planning guidance the Council will expect that <i>in all cases, land or site value should: reflect</i> <i>policy requirements and planning obligations and, where applicable, any Community Infrastructure Levy charge</i> . This confirms the principle set out in the NPPF that where safeguards are necessary to make a particular development acceptable in planning terms, and these safeguards cannot be secured, planning permission will not be granted for unacceptable development. In this context it is particularly important that developers ensure that the policy requirement to sustain and enhance the District's historic environment is factored in land values and demonstrated in viability assessments (see Policy HE1).
MM26	Para 44, p. 15	As set out in the 'Strategic Issues' above, there is not enough land in the city to meet its objectively assessed needs as identified by the evidence. The Council has therefore had to prioritise land uses for the limited land available. It has agreed that it will plan to meet its housing numbers and employment floorspace in full; will strive towards meeting as well as the projected growth in hotel demand projected in evidence supporting the Core Strategy; and will accept that there is a shortfall in meeting the retail capacity currently identified for the whole plan period. The aspirations of the Universities are unlikely to be realised under this approach, but the Council will seek to enable their continued success as far as possible, so long as it does not put at risk the achievement of the plan priority land uses.
MM27	Policy B2, 4 (d) –	POLICY B2 - CENTRAL AREA STRATEGIC POLICY

	Hotel	4. Scope and Scale of Change:
	Bedrooms, p.36	d: Manage the <u>delivery</u> provision of around 500–750-1,000 new hotel bedrooms between 2011 & 2029 to widen the accommodation offer for the city, increase overnight stays and the competitiveness of the Bath as a visitor and business destination.
MM28	Para 114, p.39	 Located on a key route into and out of the city centre, the Cornmarket, the Cattlemarket site, and at some point in the future, the Hilton Hotel, provide significant opportunities to remodel the fabric of this area, providing a more engaging experience that seamlessly integrates the whole of Walcot Street into the city centre, river and street frontage and their key features are as follows: Cornmarket: The two storey former Cornmarket Building is Grade II listed, and is a Building at Risk due to its poor structural condition. It is also vacant. See list description here.
		 Cattlemarket: This former cattlemarket has been used for decades as a surface level car park, and it continues to hold a market use on part of the site every Saturday. It is a complex and diverse site with river frontage, and historic vaults underneath a significant portion of the site which are used by bats, including species linked to the Bath and Bradford on Avon Bat SAC. The archaeology in this area is significant, and there are likely to be contamination and structural issues associated with redevelopment proposals. The site sits at a key ecological node, and is a key section of a dark habitat corridor. Hilton Hotel: Despite being a very successful hotel, this is a building of poor aesthetic quality with a negative relationship to its context. Its redevelopment has been an aspiration for a considerable time, but its economic value as a successful hotel has
		worked against the viability of any proposed schemes. However, future opportunities for redevelopment or remodelling will in principle be supported, and proposals could extend further south to include all or part of the existing library.
		The Council would support in principle a deliverable scheme that enables the redevelopment of the Hilton Hotel building and adjoining sites as this would have the potential to deliver increased retail and hotel floorspace, and replace the Hilton Hotel building. The Council's support is subject to an appropriate response to the character of the area, including as appropriate, the development requirements and design principles as set out below and compliance with other relevant development management policies.
	Policy SB1 (8),	POLICY SB1 - DEVELOPMENT REQUIREMENTS AND DESIGN PRINCIPLES WALCOT STREET /CATTLEMARKET SITE
	p.41	8) <u>Demonstrably</u> explore opportunities to facilitate the redevelopment or remodelling of the adjacent Hilton hotel site <u>building as well as and</u> adjoining sites, which could in principle extend to include the Podium development), within a comprehensive redevelopment proposal. Should this be achieved then the retention of <u>the existing number of</u> hotel bedspaces <u>as a minimum</u> and additional retail floorspace within the wider site and as part of a mixed use scheme, will be supported required. The other Development Requirements and Design Principles here would also apply. <u>Where there is</u>

		evidence to robustly demonstrate that an appropriate form of mixed use redevelopment of the wider site (incorporating the Hilton Hotel and potentially the Podium) is deliverable Pproposals that prejudice the eventual redevelopment of the Hilton Hotel and adjoining sites redevelopment of the wider site will be refused.
MM29	Diagram 5, p.43	Change 'Pedestrian Link' (solid blue line) adjacent to the club house to 'Potential Pedestrian Link' (hatched blue line) See map at Annex 1, p.30 .
MM30	Policy SB2, p. 44	POLICY SB2 - DEVELOPMENT REQUIREMENTS AND DESIGN PRINCIPLES CENTRAL RIVERSIDE & RECREATION GROUND Riverside East (The Rec, including Bath Rugby Club)
		2. The design will respond appropriately and creatively to its sensitive context within the World Heritage Site, including the importance of open views for example from Grand Parade, Orange Grove and Terrace Walk to the hillsides beyond, and the iconic view from North Parade Bridge to Pulteney Bridge and Weir. <u>The range of views is to be agreed through the Development Brief and Landscape and Visual Impact Assessment process.</u>
		 4. The safety and convenience of vehicular access to and from the Rec will be improved.' 5. 'Ensuring landscape, tree planting and public realm enhancements along the river corridor contribute positively to its character, and that development alongside the riverside provides a positive relationship to it.'
MM31	Title, p.107	BATH'S UNIVERSITIES AND PRIVATE COLLEGES
	Para 221	Delete Submitted Placemaking Plan Paras 221 -253 and Diagrams 19 & 20 (See map at Annex 1, p.31). This is one of the most high profile issues affecting Bath. As part of the Placemaking Plan process the Council has reviewed and updated Section 2F of the adopted Core Strategy (2014), which, has already become out-of-date in respect of the evidence base on the growth aspirations of the Universities, as presented by the Universities, and if achieved the consequent demand for accommodation and the potential impacts thereof. Whilst the headlines of the strategic planning framework within which the Universities need to operate remains the same (i.e. the Article 4 Direction on HMOs which is flexible in its application via the SPD; Policy B5 on the management of further higher education related space in certain key areas of the city; and on campus capacity e.g. for the University of Bath on the land that was removed from Green Belt in 2007) it is less likely to enable the full delivery of growth aspirations. The cumulative growth aspirations of the Universities and the related implications for student accommodation have increased since the adoption of the Core Strategy. That needs acknowledgment in revisions to the Plan. New private educational institutions e.g. language schools have also signalled a desire to increase their presence in the city. These contribute to the spatial footprint of the education sector are often a precursor to University enrolment for international students.

Previous Strategic Assumptions
At the time of the preparation, examination and adoption of the Core Strategy in 2013/14 the combined published growth forecasts/corporate plans of both institutions were somewhat 'cooler' than the growth rates achieved prior to 2011. The needs related primarily to the growth of the University of Bath. The evidence for Bath Spa University was that it would remain the same size and would thus not generate any further pressures for student accommodation. The extent of the challenge was a need for around another 2,400 bedspaces, most likely needed by September 2020.
In these circumstances the student-accommodation needs generated-could be met alongside the-city's other objectively assessed-development requirements and priorities (via a combination of mainly on-campus development, supplemented by some additional off-campus development) and without the need for the already high proportion of student HMOs to increase.
The significance of attempting to hold 2011 levels of student HMOs as a high watermark is because Bath (the city being the logical unit of analysis, not B&NES as a District) has the highest concentration of fulltime HE students (HESA data), after Oxford. Moreover, unlike Oxford, it does not have the dedicated student residences of a long established college system, and the multiple Oxford Brookes campus locations are less constrained than either Claverton Down or Newton Park. Student HMOs as a proportion of the dwelling stock are therefore very high, more so than in Oxford.
It was recognised that to achieve an actual contraction in the baseline student HMO market (to redress past expansion would require significant amounts of scarce and valuable land within the city to be developed for post first year studen accommodation. In order for the vision for Bath to be realised it was clear that such land would be needed for the delivery of 7,000 additional 'normal' dwellings and other commercial uses, not least office space to provide employment opportunities for population growth.
Updated Strategic Assumptions
Only aspirations to the beginning of September 2020 have been provided in evidence from each University. That is not unreasonable as few institutions plan corporately based on the full timeframes of a Development Plan, but it is quite possible that both institutions will aspire to further growth beyond 2020, if aspirations to that point, or thereabouts are achieved. This is not an exact science and the purpose of the analysis below is to illustrate that there is a clear issue for the city of a considerable scale, rather than to precisely identity potential future needs. Institutions may modify their aspirations, plans or initiatives at any time. Further, the numbers to 2020 present enough of a challenge without speculating to 2029, although for comprehensiveness the conclusion of a long range projection of historic trends is

Para 227

Summarising a snapshot of the combined position set out in the Student Numbers and Accommodation Study (2015) is difficult as there are discrepancies between publically available HESA data (which is presented in a consistent format) and the data provided by the Universities during the preparation of the Plan. Further Bath Spa's plan evidence is set out in the form of FTEs rather than actual students. It is desirable that both institutions provide current and forecasting data in a consistent HESA format, and explain in detail how actual total registered students by mode of study are discounted to achieve a demand figure.

Base demand and aspirations for growth

- Data provided by the University of Bath (UoB) in July 2015 in a HESA format shows that it aspires to grow from around 14,000 registered students in 2011/12 to around 19,300 in 2020/21. The forecast growth is very much set to be oriented towards full time study, which generates the greatest need for further study bedrooms. At the start of the plan period around 79% of students were full-time yet 73.5% of total registered students were judged by the University to be in accommodation need in the city (deductions being made for a number of reasons including all part time students, and full time students on sandwich courses etc.). The baseline ratio is forecast to rise to 77.8% by 2020 (as the share of part time students falls). Therefore, the need is currently for around 10,300 bed spaces and this could rise to around 15,000 (if the aspiration is fully achieved).
- The aspiration is therefore for 5,300 more students and this would equate to a need for 4,700 more bed spaces to 2020/21 • Data provided by Bath Spa University (BSU) between March and July 2015 is in a different format to that presented by the UoB and lacks clarity in respect of future changes in actual students, their mode of study and accommodation needs arsing.
- In its representations at Options stage it stated that it aspired to grow from 6,632 FTEs (full time equivalents) in 2014/15 to 10,500 FTEs in 2020/21. This was broken down by year group but not mode of study. In response to the Council's request to back date FTEs figures to 2011/12 the University provided a figure of 6,060. Total aspired to FTE change for the current decade is therefore around 4,500. Clearly there is scope for a high proportion of this figure to be new full time students.
- HESA data from 2009/10 to 2013/14 (latest available) on actual numbers and mode of study (which is more useful to assess and forecast housing needs) shows full time enrolment being quite steady at around 6,000 but that part time enrolment has contracted sharply from 3,000 to 1,200. In 2013/14 the ratio was about 83/17. The increase in the full time share of students to this level has also been a feature of change at the University of Bath. If that is to be a new 'norm' then 83% of the increase in FTEs might be full timers (3,835) and the residual 675 FTEs would be made up of something more than that in terms of actual students (say double i.e. 1,350)

	 If that is so and if aspirations are achieved then full time registrations could increase from 6,000 in 2011/12 to around 9,835 and part time to 2,550. Total enrolment would therefore be around 12,385 (79% full time and thus less than 83% but of the same order of magnitude). 2011 total enrolment was 8,555 (HESA). Using full-time students as a proxy for students in need of accommodation (by proxy it means that some full time students won't contribute to needs e.g. they live at home or outside Bath but some part time students will contribute to needs estaying on in an HMO to do a postgraduate graduate course), the
	 BSU signalled to the Council in December 2015 that part of its aspiration (Bath Spa Global programme) was potentially going to be scaled back. Being a generator of full-time students, that would have a notable effect on the net change in accommodation demand between 2011/12 and 2020/21. The Council would welcome further data from the University in HESA format related to this aspiration as stated in March/ July 2015 and in respect of any changes to that aspiration.
Para 228	Combined Picture of base demand and aspirations
	On the basis of the representations
	received at Options Stage (Jan-July 2015) it is prudent for the Development Plan to assume in total that: 1 aspired to enrolment would see numbers increase from around 22,500 to around 31,700 (+9,200) to 2020/21 2 accommodation needs would increase from 16,300 to 24,800 (+8,500) 3 that these figures are only to 2020/21 and that if they are not achieved by then, that they may be achieved later in the Plan period. If they are achieved then further growth may be aspired to later in the plan period.
Para 229	Supply Side
	At December 2015, the Council has taken into account dedicated new supply (on and off campus) that has been built since 2011, is under construction or is permitted, and estimated additional capacity of not-more than 1,000 within specific areas-currently shown for accommodation-development in the UoB masterplan (2014 update). Exclusive use developments yield around 3, 000 bed spaces (1,700 to UoB ad 1,300 to BSU). A further 944 bedspaces that are built, under construction or permitted are currently or potentially available to any student. However, of these 944 bedrooms, 375 are permitted in outline within BWR on part of a BMW/Mini car showroom site that is no longer available. There is some scope to explore an alternative location elsewhere within the BMW site but at present the 375 cannot be seen as commitment as the permission will not be implemented. The 'other commitments' figure is therefore more robustly viewed as being 569 and it is assumed that each institution students claim a half share. Future property deals on these

	extra sites could change that assumption. This boosts total commitments and master planned on campus areas to
	3,569 (1,985 UoB and 1,585 for BSU) This leaves a residual need of around 4,900 bedrooms (around 2,700 for UoB and
	2,300 for BSU) in relation to 2020/21 aspirations. That is equivalent to a need for:
	around 1,225 HMOs to September 2020,
	or if that is to be avoided
	around 11 more city centre type Green Park House developments (461 beds in 13,500m2. i.e. 148,500 sq.m. overall) or,
	 around 15 more out of centre type Twerton Mill Developments (327 beds on 8,700m2. i.e. 130,000m2. overall)
	 that is an opportunity cost of around 1,700–1950 normal apartments or 60,000 sq. m of office space and 900–1,150 apartments, and the affordable housing component which could be secured within that.
Para 230	These numbers would of course increase significantly if the trajectory of aspiration to 2021 was achieved and continued
	to 2029. As an illustration, for the UoB alone, if the long term annual rate of growth of around 4% is projected forward,
	it-would increase needs by a further-5,500 bedspaces (1,375 HMOs-or a further 12 Green Park House-Developments)
Para 231	Policy Update
	The Council still seeks to enable, as far as possible, the continued success of The UoB and BSU and the contribution
	they make to the city's identity, profile and employment base, and their a wider contribution to the UK skilled
	workforce and GVA. The provision of student accommodation is a high priority for the Universities and the Council also
	understands that each institution aspires to invest in and spread its academic and administrative estate in order to
	continue to provide high standards, in what is becoming an increasingly competitive higher education market. The
	Council is also aware of the Government's Higher Education Green Paper (November 2015)
Para 232	However, in terms of town planning locally, their development requirements and aspirations form part of a whole suite
	of demands on a highly constrained city, which is a relatively small as a host for two universities and which has a limited
	land supply for meeting all development needs in full. Thus, difficult choices need to be made and the completion of the
	review of the Development Plan has highlighted such matters and site specific and detailed topic based polices have
	come under the spotlight. For example elsewhere in this Plan the Council has determined that it cannot meet the need
	for identified longer term retailing capacity without impacting on other objectives that it is has prioritised.
Para 233	The development of new academic space and student accommodation are clearly matters that require policy direction in
	the Local Plan at a strategic and site specific level. The Council is mindful that the growth in student numbers has not
	been accompanied by sufficient on campus study bedrooms but that the associated expansion of the student lettings

	market (which the PPG allows as part of the solution to student housing issues) has diminished the 'normal' housing stock of the city, cancelling out, in part, gross additions to the stock. Whilst a student HMO sector is a common feature of University towns, its current size in relation to Bath is already a cause for concern and the idea of it increasing further exacerbates this concern for interest groups including residents associations and those seeking to secure a house to rent or buy. The issues relate to the retention of mixed neighbourhoods in the city and also the maintenance of the conventional stock of residential properties from a strategic perspective
Para 234	Some stakeholders have requested a dedicated student accommodation strategy to inform planning policy. In the Council's view the reality for Bath is that the approach to this issue cannot stand alone outside of an overall integrated suite of planning policies for the whole city that considers and balances all uses and all issues. The approach to higher education and student accommodation can only make sense against the background of the full spatial planning context and its drivers. The Council cannot direct the Universities not to aspire to grow. It can only look to achieve the full scope of all needs /requirements/ aspirations affecting the city and seek to meet them in a sustainable way within its unique collection of environmental constraints. In a place such as Bath that may also involve a scheme of prioritisation of uses. The choices that are made affecting this issue are intimately interlinked with the choices that are made for others. The statutory Development Plan and the plan-making process is the place to set out and test polices affecting this issue and this is what the Plan does.
Para 235	Should any interested party view the approach as unsound then detailed modifications will need to be suggested to the examining Planning Inspector.
Para 236	The implication of the Plans-polices and associated tools-such as the Article 4 Direction (and accompanying SPD) is that aspirations may not necessarily turn-into outcomes unless, for example-the UoB begins to utilise its non green-belt estate for follow-on-accommodation and that one or both-institutions supplement what has already been secured in the city, with-limited further windfall potential sites-and solutions elsewhere. However, the effect of the Plan will be to contain to a significant degree the level of further in city sites.
Para 237	The Council has considered additional measures/policies such as refusing teaching space when dedicated accommodation supply is generating a need for more than a certain number of HMO bedrooms. Such an approach is in place in Oxford, but it is not considered to be a tool to be deployed yet in Bath as new teaching space is not only about enabling growth but improving existing conditions, there is not an equivalent B5 policy in Oxford, and both Oxford Universities have more land ownership options. Such a mechanism will though remain an option for future plan reviews.
Para 238	In presenting the following analysis it is crucial to understand that the District's housing requirement of 13,000 and the

	quantum that is to be delivered at Bath (7,000) relates to non student dwellings only. Whilst the PPG states that student housing can count towards a housing requirement, that is only logically the case, as recognised by the Core Strategy Inspector, when that requirement itself includes a component of student housing (as a bed space equivalent). In B&NES that is not the case. Student housing needs are a separate component of specialist demand in the form of bedspaces and on the evidence above are clearly volatile —hence why they are assessed separately.
Para 239	In-City Student Accommodation Blocks
	Whilst the PPG also states that student accommodation can be counted based on the amount of housing that is released, this only holds true if the Universities are not growing and not using that new accommodation to achieve that growth. Where this is the case, new accommodation to enable more recruitment can simply 'fan the flames' of the HMO housing market by generating ever increasing demands for follow on accommodation (i.e. more demand for HMOs or further accommodation blocks). Whilst short term boosts to supply recently achieved by BSU can have a short term positive effect, in the longer term once fully occupied with first years they will create further downstream demands. Neither University has historically had an eye to investing in land for follow-on demands. It is clear from BSU representations on the Options document that the space it has secured is to enable the growth in first year intake.
Para 240	There will always be an opportunity cost of allowing student accommodation blocks with the city. Up to a point this cost is manageable as it will not impact upon the achievement of the city's overall development programme as set out in Policy B1 of the Core Strategy. However, beyond a certain point, the opportunity cost of developing too much land in the city for student accommodation or teaching space becomes harmful to the realisation of objectives for housing, affordable housing and employment space. Whilst a number of in-city private sector accommodation projects have been permitted since 2011, this was prior to the adoption of Core Strategy Policy B5, when its 'controls' were not in place. However, having regard to monitoring data those developments have not put at risk the objectives to which B5 relates – but they increase the scarcity value of the land that is left to achieve those objectives.
Para 241	The risk identified is not helped by the fact that student accommodation is currently one of the most the most lucrative forms of real estate investment and is therefore often the most commercially attractive option to landowners. There is a risk that without a suitable planning-policy framework, this sector will-squeeze out the achievement of other requirements and that change-in Bath will become focused too-much on housing a transitory-learning population (not all of which-will go on to use their skills in the-city, sub-region or even within the-UK economy) than housing a more permanent and working population and achieving employment space and affordable housing outcomes. Further-even if a new accommodation block-did measurably (as opposed to in-theory) release some HMOs back-to the stock this would not be a release of affordable housing, and-the affordable housing that could-have been provided on the student

	accommodation site will have been forgone.
Para 242	In the Council's analysis there is not the land within the city ('city' does not include on-campus land) to enable the aspirations of the Universities (even if these were curtailed somewhat) without significant negative effects on other priorities – hence the approach set out in Policy B5 of the Core Strategy. This is not a blanket moratorium on further student accommodation blocks within parts of the city to which it relates, but these will be limited to windfall sites that are not identified for other uses in the HELAA or allocated in the site allocations section of the plan. The site allocations section of the Plan identifies a number of sites that will change during the plan period within and outside Policy B5. None of the site allocations policies identify student accommodation as part of the land use mix – and where windfall sites do become available other interested parties as well as the Universities. The LPA cannot control who within the same planning use class secures the land. Due to the scale of the development challenge the Council has earmarked much of the land that is available / developable for specific uses. The scope for windfall potential is limited.
Para 243	This policy framework of prioritising the achievement of targets for other land uses in key areas of the city will implicitly result in significant containment effects in respect of student accommodation blocks. It will likely direct even more attention to the further growth in student HMO market as a source of supply and to on-campus options. However, that too is constrained.
Para 244	Houses in Multiple Occupation
	Relative to other places the proportion of the housing stock that has already been converted to student Houses in Multiple Occupation (HMOs) is very high, higher even than in Oxford. The proliferation of HMOs in Victorian terraces in the Oldfield Park/ Westmoreland area is the most visible consequence of the mismatch between the growth in students and dedicated on-campus and off-campus accommodation development.
Para 245	In July 2013 in recognition of this proliferation an Article 4 Direction was made to require a planning application for the change of use of a C3 dwelling to a C4 HMO in Bath. An accompanying SPD currently applies a 25% threshold for streets/ neighbourhoods in the city, after which permission will be refused. The existing concentration of HMOs in the Oldfield Park area has now reached that threshold (in many cases the threshold was already significantly breached prior to the Article 4 Direction being made). Variations to the SPD can be made outside the full plan-making process to loosen or tighten the application of the Article 4 Direction in a targeted or city-wide way. However, the Council is aware that HMOs play a role beyond housing students and is mindful of this role. Whilst there are HMOs in other parts of the city it is not clear whether landlords can/will increase their portfolios at the rate required to enable the Universities aspirations to be met. It seems unlikely that the unprecedented rate of increase that the Universities would require would-take place given that the hotspot (Oldfield Park area) has no further headroom for growth and when it would require the market

	to colonise areas with housing type profiles and asking prices that are very different to the Oldfield Park area. Some further HMOs can though be expected to be permitted. There have been 78 more HMOs permitted in the 29 months from July 2013 (32 per annum). That is far below the rate that would enable HMOs to exclusively meet the Universities residual needs relating to their aspirations to 2020. The conversion of a C3 dwelling to a (Class 'N' Council tax exempt) C4 HMO is to be counted as a loss of a C3 dwelling housing in respect of monitoring net additional housing supply for the plan period and in respect of 5 year housing land supply, and these losses will require corrective action at plan review if the 7,000 net dwellings target for the city is at risk. The SPD can be varied to manage the extent of change and the risk of that happening.
Para 246	A significant increase in student HMOs in Bath to 2020/21 or beyond would put the achievement of 7,000 net additional dwellings at risk and put considerable pressure on 5 year housing land supply for the District. The Council would not view it as sustainable to make corrective action for a further 1,200 HMOs. It does not see any options for corrective action on the edge of Bath, not solely for Green Belt reasons but in respect of the significance of the World Heritage Site by virtue of impacts on its setting. Further, making corrective action for that level of development further afield is significantly less sustainable than retaining that supply within the city itself. The situation will be monitored and the SPD for the Article 4 Direction reviewed and amended as deemed necessary.
Para 247	On-campus Development Whilst it might be supposed that on-campus land would/should be the first /preferred planning policy option for follow- on accommodation space, it has in reality been the last. This is not sustainable for the city as a whole. Each campus has different constraints that affect the provision of follow-on space.
Para 248	Site allocations polices have been made for the UoB campus at Claverton Down (including the Sulis Club) and for BSU campus Newton Park (but not including Sion Hill for which generic development management policies will be used to manage change). The Bubo's and BSU's work in preparing and consulting on estate and campus masterplans demonstrates the value of proceeding on a strategic basis and has provided part of the evidence base to inform planning policy for future development.
Para 249	The UoB has the scope to utilise land that was removed from the Green Belt in 2007, together with land within the core parts of the campus to enable it to achieve its aspirations for growth (in terms both of student accommodation and academic space). In respect of student accommodation, beyond that which has been identified in the masterplan, the site allocations policy enables significant change, but it is for the University itself to determine the balance it wants to achieve between non-green belt playing pitch provision and aspired to growth, and the rate of growth.

Para 250	BSU has less control over its future in respect of securing net additional student accommodation at Newton Park for the
	reasons set out in the site allocations policy. Further net additions to accommodation supply (to that built since 2011) i
	unlikely although older stock can be replaced within the confines of NPPF: 89. Whilst BSU has secured much of the
	purpose built housing that developers have had permitted in the city, this will not fully accommodate the growth
	envisaged for all year groups. No site specific deliverable solutions to enable further increases in housing supply
	specifically for BSU can be identified in the Development Plan at this time. Any proposals would be dealt with on their
	merits via generic development management policies in association with Policy B5 (if the site is within the affected area
	Other (new) campus locations that do not have an opportunity cost for the city may be needed either within or outside B&NES.
Para 251	No alterations to the Green Belt boundary beyond that previously made in the Local Plan are envisaged during the Cord
	Strategy period. However, the nature of exceptional or very special circumstances is that they cannot be predicted ar
	the Council will need to consider such circumstances, on their merits, at the time they are presented
Para 252	Summary
	The approach of the Local Plan is to enable the realisation of a sustainable balance between the aspirations of each
	university, private colleges, the concerns of communities and the overall functioning, performance and environmental
	quality of the city and its setting. The city currently over performs as a host to higher education yet under performs in
	relation to employment space and conventional housing. These are the Plans priority land uses for the key areas of the city where most change will take place
Para 253	The overall strategy of the Development Plan is to enable the universities and private colleges to fulfil their ambitions,
	far as possible, without those ambitions having a negative impact on the realisation of the Council's wider strategic
	planning requirements for the city, nor an unacceptable impact on the University campuses or their environs, or on th
	existing normal housing stock of the city. Whilst a number of in-city accommodation blocks have been permitted since
	2011, the residual supply of land to 2029 dictates that further supply must be controlled in specific parts of the city
	where necessary, otherwise the housing, affordable housing and economic strategies will not be deliverable. This also applies to teaching space.
Para 253	Bath is a compact city and there a few places that can be regarded as unsuitable in transport terms in respect of windf
	student accommodation beyond the Enterprise Area and Central Area (albeit these are the most sustainable areas and
	opportunity further afield would be limited in number and scale). There will be some further increase in HMOs within
	city, and as a consequence of this, if the target of 7,000 dwellings for the city is put at risk, compensatory housing

	provision would be needed at full Plan Review (2019/20) based on actual recorded changes in the stock of HMOs. The SPD accompanying the Article 4 Direction can be used to manage the growth of HMOs.
Para 2.36	Reinstate the adopted Core Strategy paras 2.36 to 2.41.
	The Council seeks to enable the continued success of The University of Bath and Bath Spa University and the contribution they make to the city's identity and profile.
Para 2.37	The development of new academic space and student accommodation are matters that require policy direction in the
	Core Strategy. The Council is mindful that the growth in student numbers during the last decade has not been
	accompanied by sufficient on-campus study bedrooms and that the associated expansion of the student lettings market
	has diminished the 'normal' housing stock of the city. This is particularly significant given the relatively small size of Bath
	as a host city for two universities. The proliferation of Houses in Multiple Occupation (HMOs) in the Oldfield
	Park/Westmoreland area is the most visible consequence of the mismatch between the growth in students and on-
	<u>campus development.</u>
Para 2.38	The Council also understands that each institution needs to invest in its academic estate in order to continue to provide
	high standards. The approach of the Core Strategy is to enable the realisation of a better balance between the
	aspirations of each university, the concerns of communities and the overall functioning, performance and environmental
	quality of the city and its setting. The University of Bath's and Bath Spa University's work in preparing and consulting on
	estate and campus masterplans demonstrates the value of proceeding on a strategic basis and provides a framework for
	future development. The Information Paper on student numbers and accommodation considers the issues in more
	detail, provides a full assessment of the evidence that has led to the following policy approach and its likely impact.
Para 2.39	It is anticipated that this policy will enable the delivery of new on-campus study bedrooms to 2020/21 at a rate which
	broadly matches the growth of the student population. Based on estimated forecasts of growth, it will enable a modest
	increase in the student population (compared to rates experienced since 1997), enable all first years to be offered a
	place in managed accommodation, and potentially lead to a small contraction of the student lettings market - subject to
	accommodation preferences. To achieve a more significant contraction in the student lettings market would require
	significant amounts of valuable land within the city to be developed for student accommodation. In order for the vision
	for Bath to be realised this land will be needed for 'normal' housing and other commercial uses.
Para 2.40	It is envisaged that this approach could mean that 2012/13 levels of HMOs will represent the high water mark within the
	city. The Council has declared an Article 4 direction in relation to HMOs to manage the student lettings market in the
	southwest part of the city and elsewhere. The Council cannot apply HMO powers retrospectively.

Para 2.41	Growth beyond 2020 will require additional on and off campus capacity to be identified. No alterations to the Green Belt
	boundary beyond that previously made in the Local Plan are envisaged during the Core Strategy period. However, the
	nature of exceptional or very special circumstances is that they cannot be predicted and the Council will need to consider
	such circumstances, on their merits, at the time they are presented.
Para 2.41A	After Core Strategy paras 2.41 add the text below.
	At the time of preparation of the Placemaking Plan, the Council received updated growth plans from both Universities.
	They are summarised in the separate Information Paper: Student Numbers and Accommodation requirements in Bath
	Update (May 2016). New private educational institutions e.g. language schools have also signalled a desire to increase
	their presence in the city.
Para 2.41B	The issues relating to the revised growth aspirations of both universities and private colleges and the resultant additional
	pressures on the housing market are considered to be strategic matters that will be assessed and responded to as part o
	the wider housing requirement through the future Local Plan review.
Policy B5, p.118	POLICY B5 - STRATEGIC POLICY FOR BATH'S UNIVERSITIES, PRIVATE COLLEGES AND THEIR IMPACTS
	Overall Approach
	Planning decisions should enable, as far as possible, the aspirations of the University of Bath and Bath Spa University to
	be met, within the context of environmental sustainability and the need to deliver the full spectrum of other
	development requirements for the city, in the city.
	University of Bath – Claverton Down Campus
	With regards to the The development and expansion of the University of Bath the strategy seeks, in accordance with
	saved Local Plan Policy GDS.1/B11 the development of about 2,000 study bedrooms and 45,000 sq.m. of academic space
	at the Claverton campus site allocations
	Bath Spa University – Newton Park Campus
	Within the context of a strategic framework for the University's entire estate the strategy seeks the redevelopment and
	intensification of the Newton Park campus to provide additional study bedrooms and academic space. Through the
	Placemaking Plan the Council will be reviewing whether the Campus should continue to be designated as a MEDS and, if
	so, its boundary.
	Proposals should accord with the NPPF, paragraph 89 and future local planning policy in the Placemaking Plan and seek
	to optimise opportunities for educational use and student accommodation within the current boundary of the campus of

		 boundary of the MEDS if so defined in the Placemaking Plan before seeking to justify very special circumstances for development beyond them or a change to the development boundaries. In all circumstances regard should be had to the sites environmental capacity, the significance of heritage assets and the optimum development of the campus in this regard. Off Campus Student Accommodation and Teaching Space Proposals for off-campus student accommodation (whether in the form, C2, C4 or sui generis residential units) or teaching space will be refused within the Central Area, and the Enterprise Area and on MoD land where this would adversely affect the realisation of other aspects of the vision and spatial strategy for the city in relation to for- delivering housing, and economic development (in respect of office, industrial, retail and hotel space).
		Housing Market Impacts
		Between 2011 and full Plan review the number of C3 dwellings permitted to convert to (Class 'N' Council tax exempt) C4 Houses in Multiple Occupation will be monitored and compensatory provision will be made if the achievement for 7,000 net additional dwellings for the city is at risk.
MM32	Para 267, p.122	Policy SB19 provides a clear steer for the development of the campus by identifying zones within which development can take placeis designed to be largely self-sufficient in enabling planning applications to be determined. It does not require a comprehensive supporting master plan to show where all individual future development projects can take place. The Development Framework plan of Policy SB19 It also provides clear criteria for consideration of specific development schemes within different parts of the campus provides a clear steer for and supporting development framework will provide a sufficient steer for that purpose. However, The undeveloped land within the AONB (to the north of the Avenue) is a special case and here applications for development, at least an outline application setting out a plan and for the integration of this area will be integrated in to the main body of the University campus, and to ensure impacts on the wider AONB are understood and to establish how the impacts will be moderated. how effects on the AONB will be moderated, will be need to be permitted before individual projects can be determined.
	267A, p.122	The amount of development previously assessed in the preparation of the 2007 B&NES Local Plan is set out in Policy B5. Whilst some of this has been delivered, it is not necessarily a cap on the quantum of development that could be achieved on campus. The Council is aware that the University has aspirations for development beyond these figures, however if this is to be pursued, then the University will need to undertake a comprehensive study that explores how and whether any additional development could be taken forward within the planning policy framework as set out in Policy SB19. It would need to respond to the environmental context of the whole campus, and how the enhancement of its

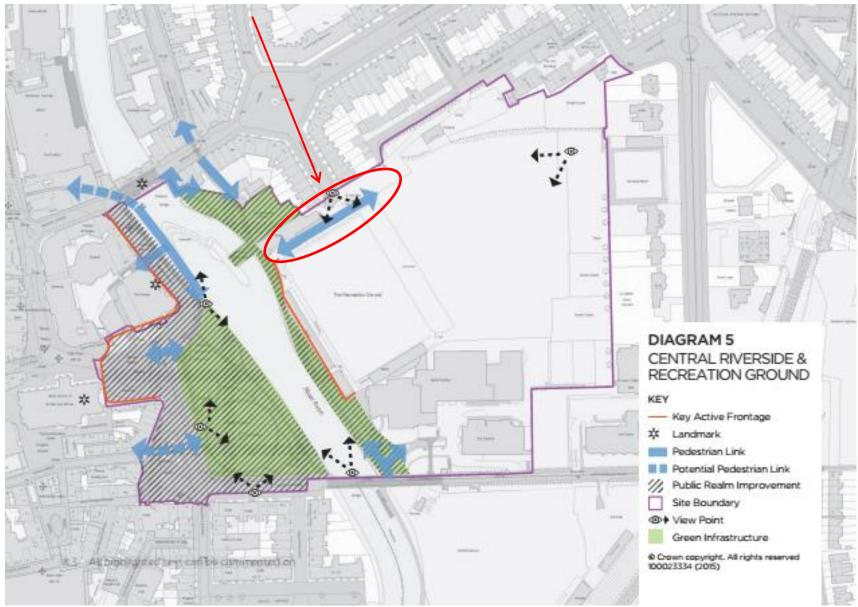
	Policy SB19, p. 119	 environmental assets will be achieved. This process would need thorough stakeholder engagement and be informed by a robust evidence base. It could then inform the future planning policy position of the campus at plan review stage. POLICY SB19 - UNIVERSITY OF BATH AT CLAVERTON DOWN Sulis Club
VOLUME	4 - SOMER VALLEY	 General Development Principles g) In all circumstances As part of a campus wide strategy and to implement its Travel Plan all development proposals should enable sustainable transport choices to be made including bus use travelling to and from the campus/estate and pedestrian and cyclist circulation to, from and within the campus/estate. This includes retaining but not increasing an operational level of car parking of not more than 2,200 spaces so as not to harm the patronage of sustainable transport modes, their viability, or cause additional car trips to and from the campus.
MM33	Diagrams 2 and	Remove the Paulton House site from the Primary Industrial Estate.

	3, p.10-11	See maps at Annex 1, pp. 32-33.	
MM34	Policy SV1, p.13	POLICY SV1 - SOMER VALLEY SPATIAL STRATEGY 4. Housing Enable around 2,470 new homes to be built at Midsomer Norton, Radstock, Westfield, Paulton and Peasedown St John within the housing development boundary. <u>Residential development on previously developed sites falling within the</u> <u>scope of Policy ED2B adjoining and closely related to the housing development boundary will be acceptable if the</u> <u>requirements of Policy ED2B and other relevant policies are met.</u> Residential development on sites outside the Housing Development Boundary will <u>also</u> be acceptable only if identified in an adopted Neighbourhood Plan. This will include affordable housing, providing more choices of housing to meet the needs of the local communities. (Policies RA1 and RA2 are applicable to the other settlements in Somer Valley.)	
MM35	New para 80A	LCR3 (5) Land at Silver Street (Midsomer Norton) is safeguarded for Norton Hill School, following the approval by the Education Funding Agency for primary school provision managed by Norton Hill School. This new primary school (630 places) will serve Midsomer Norton and surrounding areas. The safeguarded land could facilitate Norton Hill School to make more efficient use of their existing site for example by relocating playing pitches to the land at Silver Street to facilitate provision of the primary school. However, should a primary school be implemented and opened elsewhere to meet the needs of primary education of Midsomer Norton and surrounding areas the safeguarded land will no longer be needed.	
MM36	Policy SSV4 Former Welton Manufacturing Site	 POLICY SSV4 - FORMER WELTON MANUFACTURING SITE Amend criterion 3 (other criteria to remain unchanged): 3. Enhance the Conservation Area and its setting including the retention and reuse of the former brewery building, with a strong presumption in favour of its physical preservation, subject to robust economic viability testing measured against the value of the whole development allocation, and taking full account of the heritage value and wider possible uses of the former brewery building. 	
VOLUME	VOLUME 5 - RURAL AREAS		
MM37	Policy SR5, point 2, p.27	POLICY SR5 - PINKERS FARM Delete point 2 as this was superseded by point 3 and should have been deleted. Renumber the remaining principles.	

MM38	Policy SR14 (map), p.45	POLICY SR14 - WHEELERS MANUFACTURING BLOCK WORKS Amend site allocation boundary shown on map for site SR14 so that it excludes residential properties immediately to the south of the allocation. See map at Annex 1, p.34
MM39	Policy SR15, principle 7, p.47	POLICY SR15 - LAND TO THE EAST OF THE ST MARY'S SCHOOL 7. The strong eastern landscape buffer to the eastern edge should be retained and the existing hedgerows and trees improved to create a strong countryside edge. 7. A strong landscape buffer to the eastern edge of the development should be created with trees and hedgerows to create a strong countryside edge.
MM40	Policy SR2, Point 7, p.53	POLICY SR2 - LEAFIELD 7. Development of any kind including gardens and garden boundaries should be kept at least 15m away from the centre line of the eastern and southern boundaries. 7. The paddock should be kept as open space.
VOLUME	6 - APPENDICES	
MM41	Policy SV1 Housing Development Boundaries, p.62	Amend the HDB for Paulton to correctly include the area that has planning permission for residential development at the Former Paulton Printing factory site. See map at Annex 1, p.35 .
MM42	Policy SV1, HDB for Somer Valley (p.66)	Amend the housing development boundary shown for the Somer Valley so that it includes the site allocated at Former St Nicholas Primary School in Radstock (site SSV20). See map at Annex 1, p.36 .
MM43	Policy RA1, HDB for West Harptree, (p. 68)	Amend the Housing Development Boundary for West Harptree so that it includes the site allocated at Leacroft, Bristol Road (SR2). See map at Annex 1, p.37.

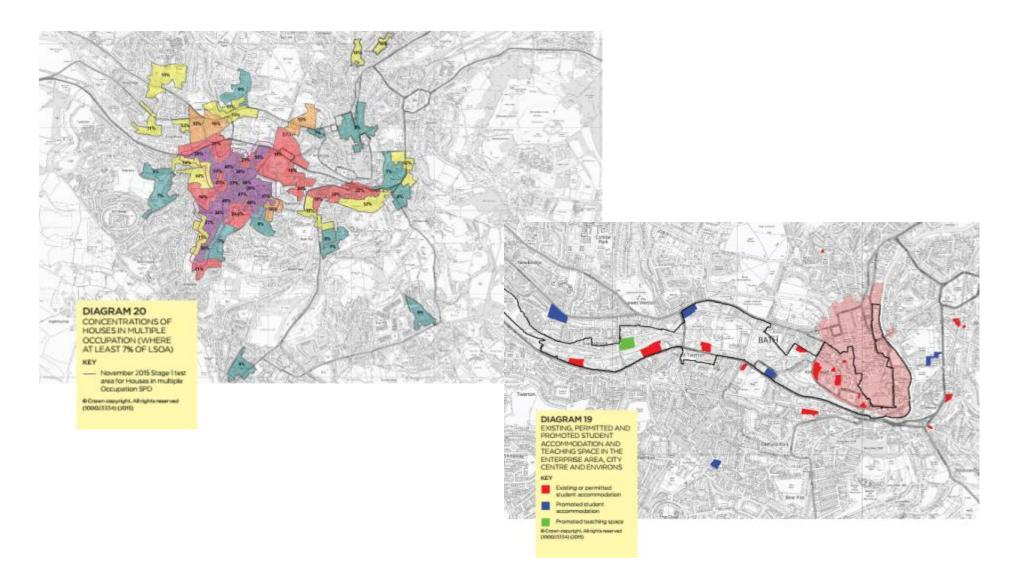
MM44	Policy LCR5 (Policies Map revision) p.72	Amend Policies Map showing protected recreational open space (Policy LCR5) – to correct the error relating to land at Manor Road, Saltford (exclude land that is not part of Saltford Golf Course). See map at Annex 1, p.38 .
MM45	Policy LCR6A, Local Green Spaces in Bath (p.85)	Amend map for Policy LCR6A (Local Green Spaces in Bath) by removing the Proposed Local Green Space LGB5 (allotments at Combe Down) See map at Annex 1, p.39 .
MM46	Policy NE2A (Policies Map revision) p.87	Policies Map showing Landscape Setting of Settlements (Policy NE2A) to be updated to be consistent with the online version which is the correct map. See map at Annex 1, p.40 .
MM47	Policy NE5 (Policies Map revision) p.88	Policies Map showing Ecological Network (Policy NE5) to be updated to show changes to Local BAP Habitat (Post Industrial Sites) and B&NES BAP Post Industrial Sites See map at Annex 1, p.41 .
MM48	Policy RA2, New map for Compton Martin HDB	Add map showing amendment to the Housing Development Boundary for Compton Martin so that it includes the site allocated at The Former Orchard (SR17) See map at Annex 1, p.42 .
MM49	Policy RA2, New map for East Harptree HDB	Add map showing amendment to the Housing Development Boundary for East Harptree so that it includes the site allocated at Pinkers Farm (SR5) See map at Annex 1, p.43 .
MM50	Policy RA1, New map for Timsbury HDB	Add map showing amendment to the Housing Development Boundary for Timsbury so that it includes the site allocated at Wheelers Manufacturing Block Works (SR14) and Land to east of St Mary's Primary School (site SR15). See map at Annex 1, p.44 .

Change 'Pedestrian Link' (solid blue line) adjacent to the club house to 'Potential Pedestrian Link' (hatched blue line) (Volume 2 Bath)

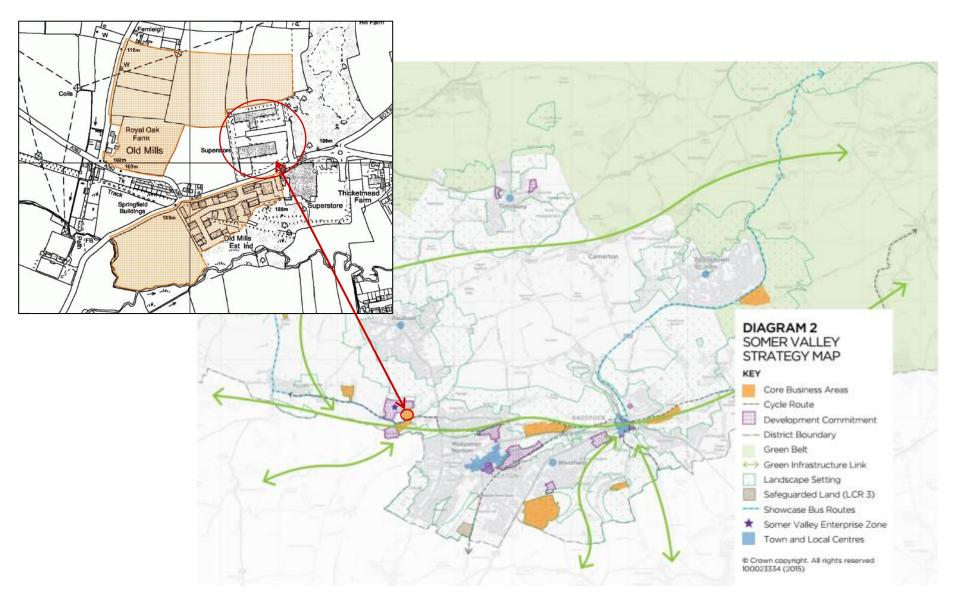


Schedule of Main Modifications to the Submitted Placemaking Plan - January 2017

Delete Diagrams 19 and 20 (Volume 2 Bath)



Remove the Paulton House site from the Primary Industrial Estate on Diagram 2 (Volume 4 Somer Valley)



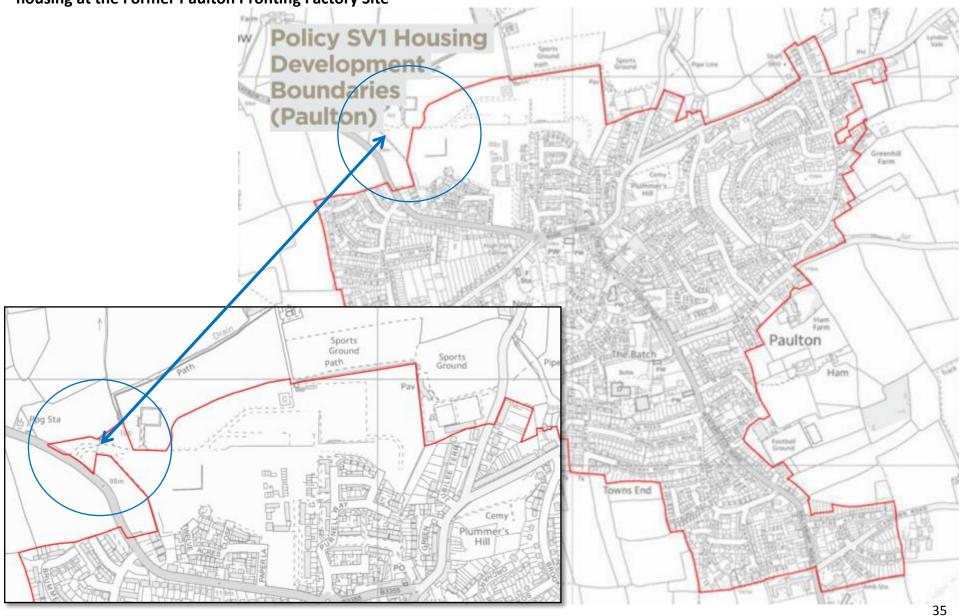
Remove the Paulton House site from the Primary Industrial Estate on Diagram 3 (Volume 4 Somer Valley)



Amend site allocation boundary for site SR14 (Wheelers Manufacturing Block Works) so that it excludes residential properties immediately to the south of the allocation (Volume 5, Rural Areas)

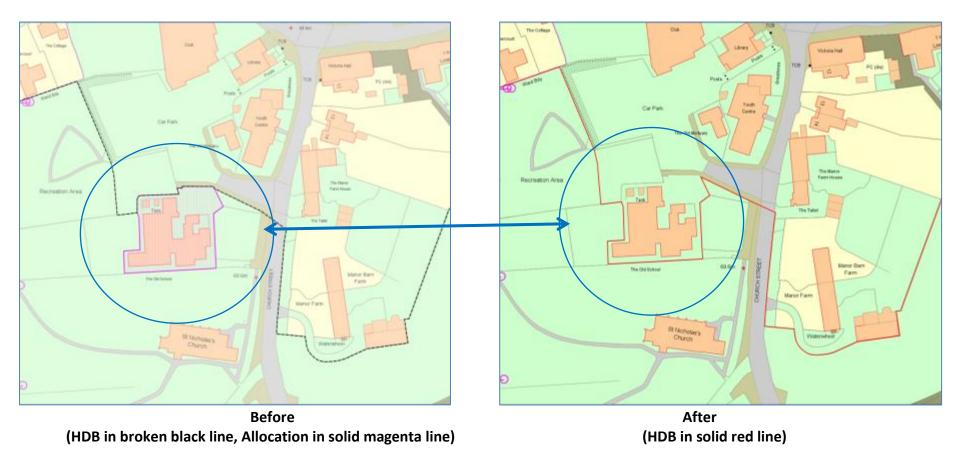


Amend the Housing Development Boundary for Paulton to correctly indicate the area of land that has planning permission for housing at the Former Paulton Pronting Factory Site

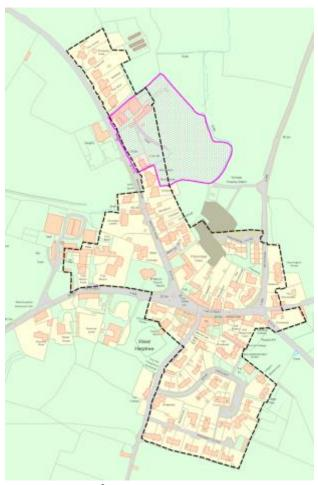


Schedule of Main Modifications to the Submitted Placemaking Plan - January 2017

Amend the Housing Development Boundary shown for the Somer Valley so that it includes the site allocated at Former St Nicholas Primary School in Radstock (site SSV20).



Amendment to the Housing Development Boundary for West Harptree so that it includes the site allocated adjacent to Bristol Road (SR2)



Before (HDB in broken black line, Allocation in solid magenta line)

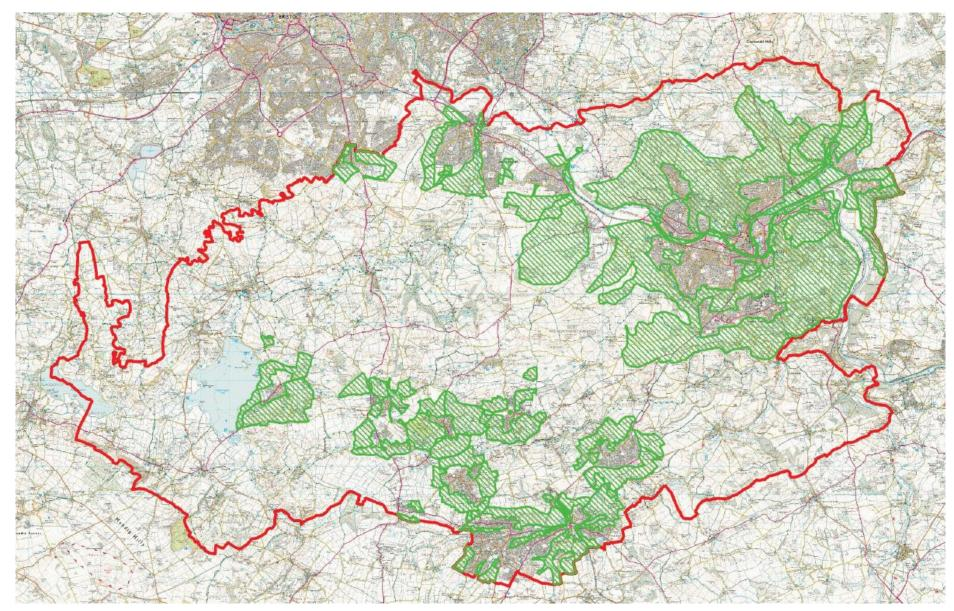


After (HDB in solid red line)

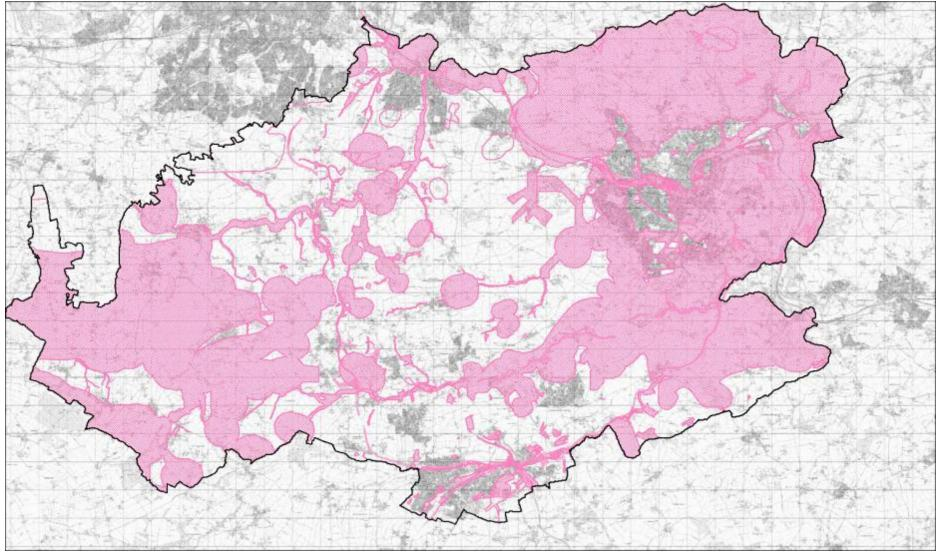


Amend map for Policy LCR6A (Local Green Spaces in Bath) by removing the Proposed Local Green Space LGB5 (allotments at Combe Down).





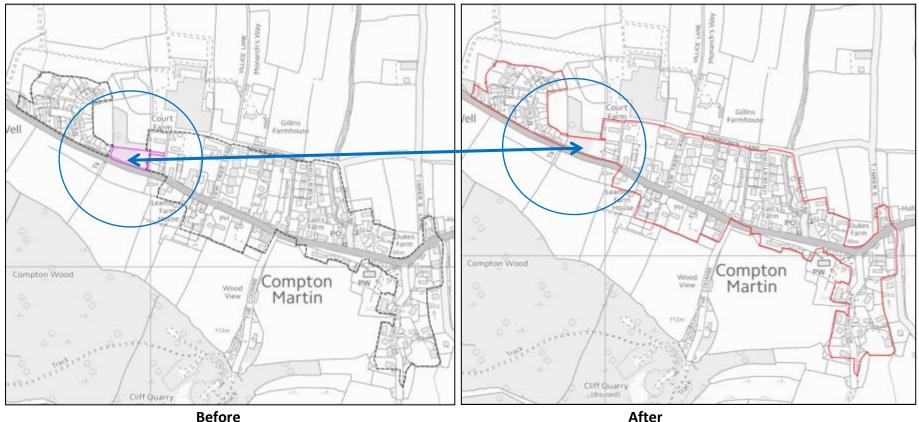
Corrected Map showing Landscape Setting of Settlements (Policy NE2A)



Corrected Map showing Ecological Network (Policy NE5)

Add new map to Volume 6 showing amendment to the Housing Development Boundary for Compton Martin so that it includes the site allocated at The Former Orchard (SR17)

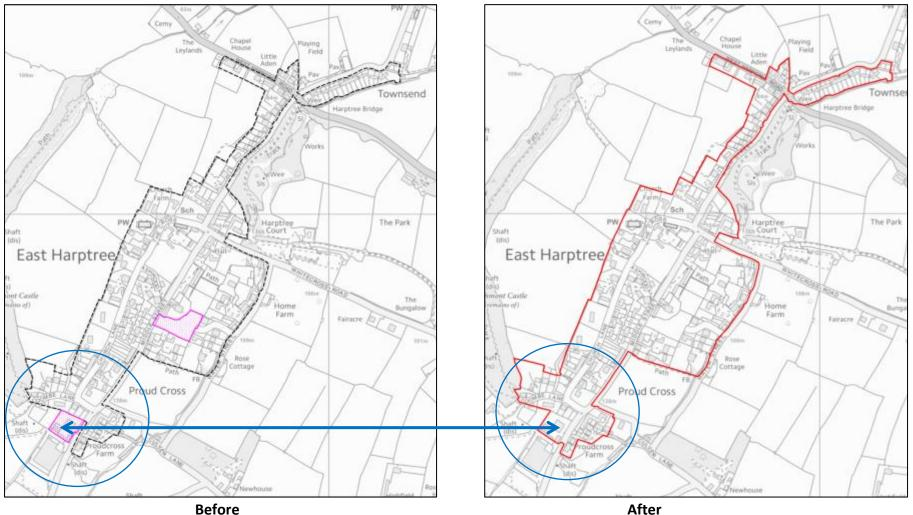
Add new map to Volume 6 showing amendment to the Housing Development Boundary for Compton Martin so that it includes the site allocated at The Former Orchard (SR17)



(HDB in broken black line, Allocation in solid magenta line)

After (HDB in solid red line)

Add new map to Volume 6 showing amendment to the Housing Development Boundary for East Harptree so that it includes the site allocated at Pinkers Farm (SR5)



(HDB in broken black line, Allocation in solid magenta line)

After (HDB in solid red line)

Add new map to Volume 6 showing amendment to the Housing Development Boundary for Timsbury so that it includes the site allocated at Wheelers Manufacturing Block Works (SR14) and Land to east of St Mary's Primary School (site SR15).

