Bath and North East Somerset

Annex to Schedule of Inspector's Recommended Main Modifications to the Submitted Core Strategy

# **Diagrams and Maps**

**June 2014** 

# Index

# **Main Modifications to the Core Strategy Diagrams**

Diagram	Change Ref	Proposed Change	Annex Page
		Remove all Policy RA1 notation and amend the key	
		Amend the housing and employment figures for Bath, Keynsham, the Somer Valley and the Rural Areas	-
Diagram 4 (Key Diagram)	MM19	Amend urban area of Bath/Green Belt in the vicinity of Odd Down so that it more accurately illustrates the general extent of the Green Belt (to show the park & ride site and adjoining land within the Green Belt)	- 1 -
		Show the general extent of the Green Belt as proposed to be amended and indicate the strategic site locations at Bath, Keynsham and Whitchurch	
		Update to only include the three "District Heating Priority Areas" – Bath Central, Bath Riverside and Keynsham Town Centre	
Diagram 5 Bath Spatial Strategy	MM22	Indicate the strategic site location at Odd Down, Bath.	- - 2 -
		Bath's Neighbourhoods label to be amended to reflect revised policy wording.	
		Amend the area of search for location of flood storage facility to extend westwards following the line of the river.	
		Amend Central Area boundary so that it follows the riverside walk along the eastern riverside walk (outer bend) of the River Avon (between North Parade and Pulteney Bridge, rather than encompassing the Recreation Ground/North Parade Road.	
Diagram 6 The Central Area and Western Corridor	MM25	Amend Central Area boundary so that it follows the riverside walk along the eastern riverside walk (outer bend) of the River Avon (between North Parade and Pulteney Bridge, rather than encompassing the Recreation Ground/North Parade Road.	3
Diagram 7 General Extent of the Central Area	MM27	Amend notation Central Area – City Centre ( <u>indicative boundary only - detailed boundary is shown on the Proposals Map</u>	<del>-</del> 4
		Amend Central Area boundary so that it follows the riverside walk along the eastern riverside walk (outer bend) of the River Avon (between North Parade and Pulteney Bridge, rather than encompassing the Recreation Ground/North Parade Road.	

Main Modifications - Diagrams and Maps (updated May 2014)

# Index

Change Ref	Proposed Change	Annex Page
MM30	Amend the heading for Diagram 8 as follows: The Central Area of <del>2026</del> - <u>2031</u>	5
	Amend Central Area boundary so that it follows the riverside walk along the eastern riverside walk (outer bend) of the River Avon (between North Parade and Pulteney Bridge, rather than encompassing the Recreation Ground/North Parade Road.	
MM35	Not used	-
MM40	Include Concept Diagram to accompany Policy B3A Land adjoining Odd Down	6
MM43	Not used	-
MM44	Not used	-
MM62	Indicate the strategic site locations at the East and South West of Keynsham	7
MM68	Include Concept Diagram to accompany Policy KE3 Land adjoining East Keynsham	8
MM72	Include Concept Diagram to accompany Policy KE4 Land adjoining South West Keynsham	9
MM78	Remove all Policy RA1 notation and amend the key	10
MM84	Remove all Policy RA1 notation and amend the key	11
	Amend title to key on Diagram 18: Indicative Policy RA1 Villages Rural Villages	
MM96	Include Concept Diagram to accompany Policy RA5 Land at Whitchurch	12
MM104	Amend Diagram 19 to distinguish between 'Distinct Heating Priority Areas' (Bath Central, Bath Riverside and Keynsham Town Centre) and 'District Heating Opportunity	13
	MM30  MM35  MM40  MM43  MM44  MM62  MM68  MM72  MM78  MM84  MM96	Amend the heading for Diagram 8 as follows: The Central Area of 2026-2031  Amend Central Area boundary so that it follows the riverside walk along the eastern riverside walk (outer bend) of the River Avon (between North Parade and Pulteney Bridge, rather than encompassing the Recreation Ground/North Parade Road.  MM35 Not used  MM40 Include Concept Diagram to accompany Policy B3A Land adjoining Odd Down  MM41 Not used  MM62 Indicate the strategic site locations at the East and South West of Keynsham  MM68 Include Concept Diagram to accompany Policy KE3 Land adjoining East Keynsham  MM70 Include Concept Diagram to accompany Policy KE4 Land adjoining South West Keynsham  MM71 Remove all Policy RA1 notation and amend the key  MM84 Remove all Policy RA1 notation and amend the key  Amend title to key on Diagram 18: Indicative Policy RA1 Villages Rural Villages  MM96 Include Concept Diagram to accompany Policy RA5 Land at Whitchurch  MM104 Amend Diagram 19 to distinguish between 'Distinct Heating Priority Areas' (Bath

Main Modifications - Diagrams and Maps (updated May 2014)

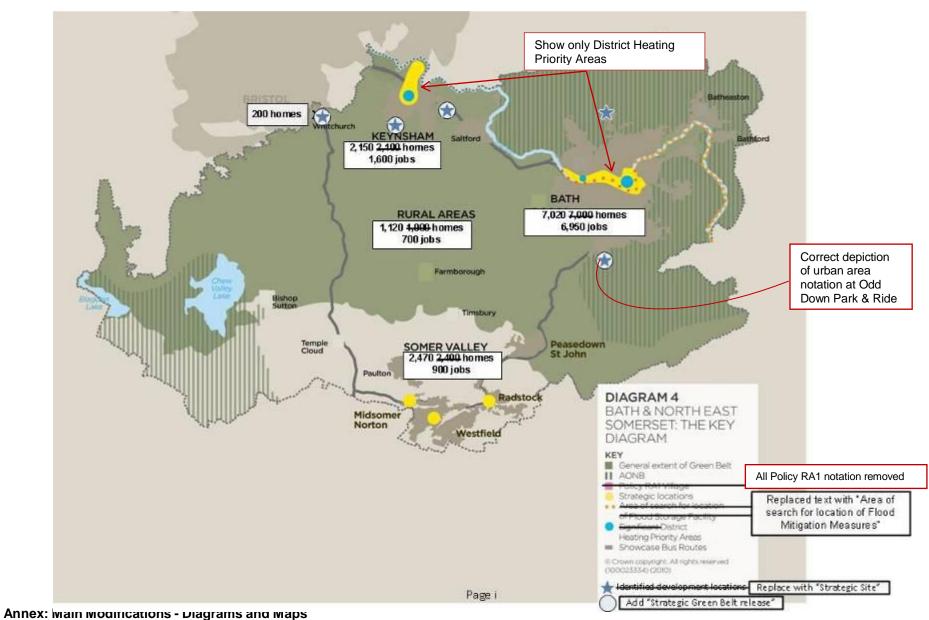
## Index

Diagram	Change Ref	Proposed Change	Annex Page
		Areas' and amend Key accordingly.	
Diagram 20a General extent of the surface coal Mineral Safeguarding Area	MM116	Include new Diagram 20a showing general extent of the surface coal Mineral Safeguarding Area.	14
Diagram 20b Geographic two-way split for affordable housing (indicative)	MM125	Include new Diagram 20b to show the geographic two-way split for affordable housing	15

# **Main Modifications to the Policies Map**

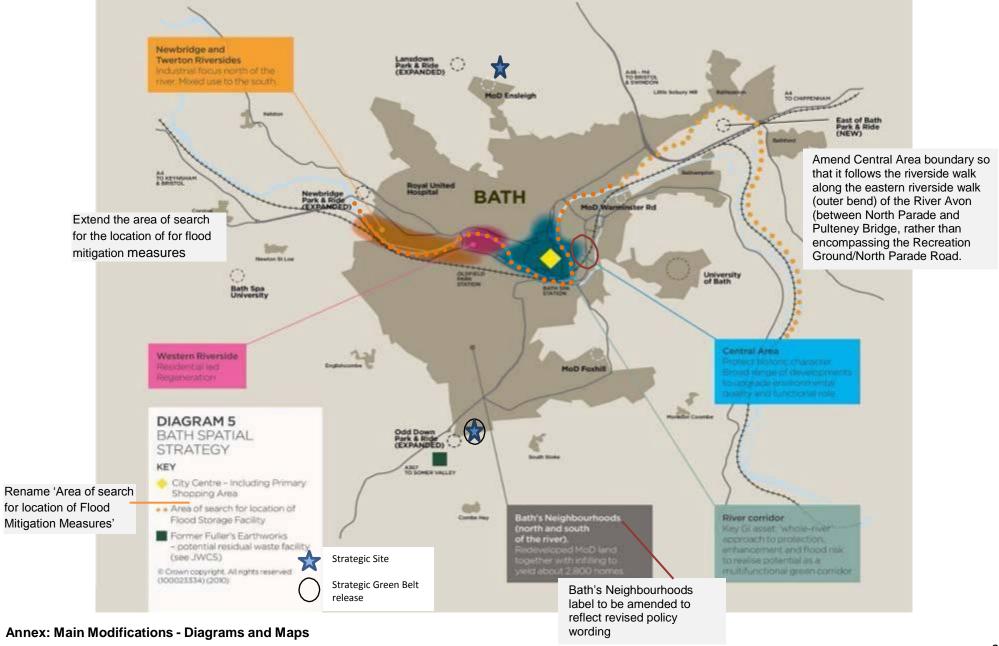
Change Ref	Proposed Change	Annex Page
MM41	Show the boundary of the strategic site allocation for Land adjoining Odd Down, Bath and the revised Green Belt boundary.	16
MM45	Not used	-
MM69	Show the boundary of the strategic site allocation for Land adjoining East Keynsham and the revised Green Belt boundary.	17
MM70	Not used	-
MM73	Show the boundary of the strategic site allocation for Land adjoining South West Keynsham and the revised Green Belt boundary	18
ММ97	Show the boundary of the strategic site allocation for Land at Whitchurch and the revised Green Belt boundary	19

#### **MM19** Diagram 4 (Key Diagram amendments)

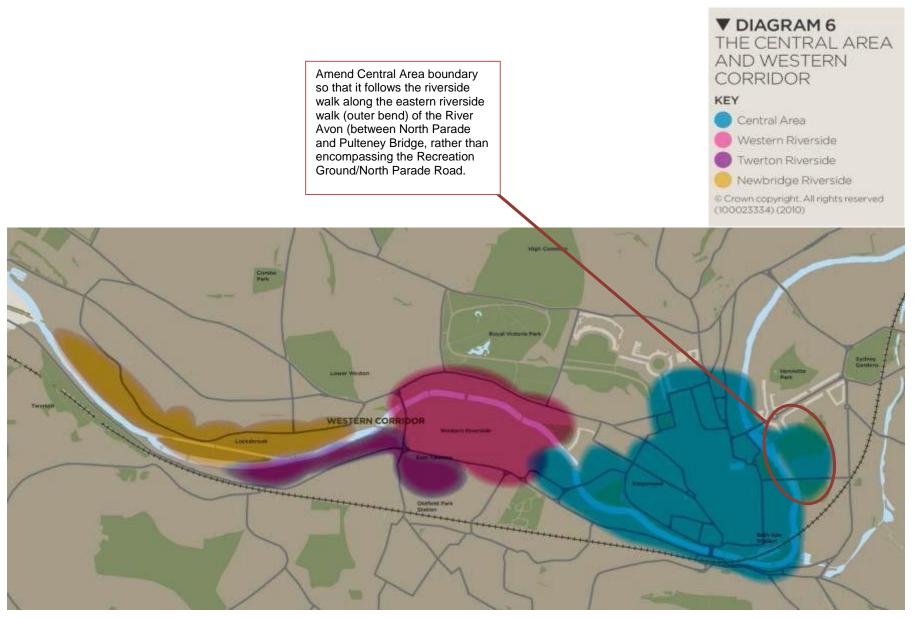


1

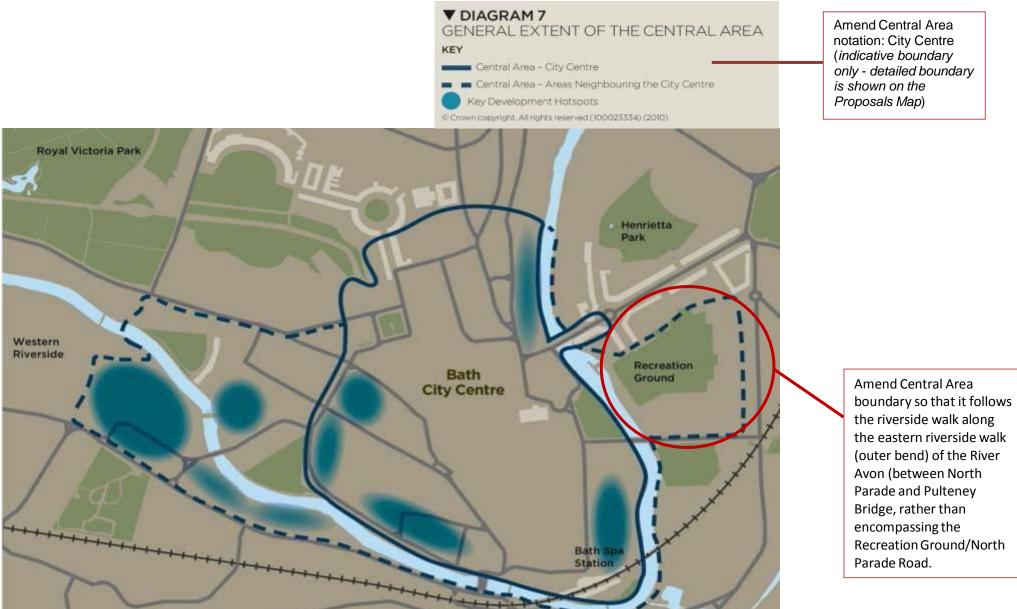
MM22 Diagram 5 amendments



#### MM25 Diagram 6 amendments



#### MM27 Diagram 7 amendments



#### MM30 Diagram 8 amendments

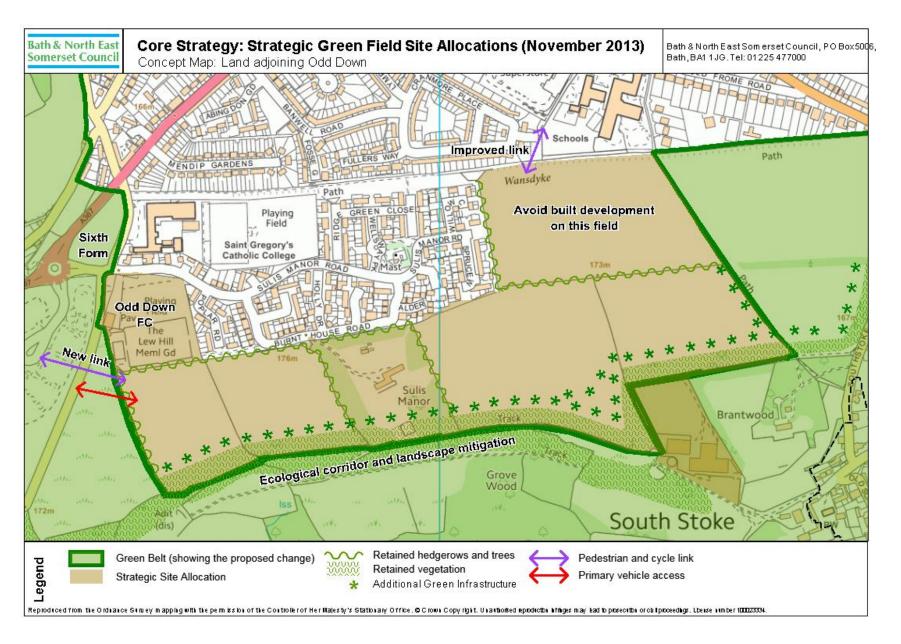
DIAGRAM 8 ▶

THE CENTRAL AREA OF 2026 (ADAPTED FROM THE PUBLIC REALM AND MOVEMENT STRATEGY)

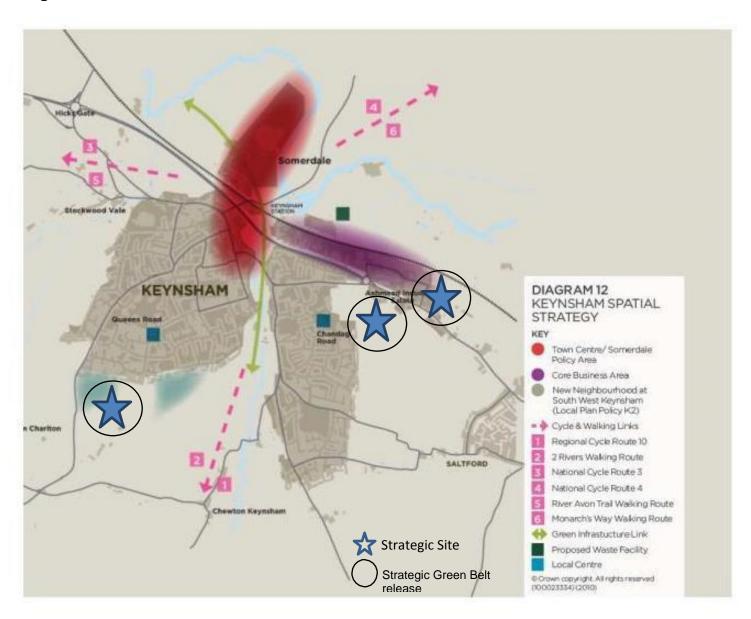
© Crown copyright. All rights reserved (100023334) (2010)

Amend Central Area boundary so that it follows the riverside walk along the eastern riverside walk (outer bend) of the River Avon (between North Parade and Pulteney Bridge, rather than encompassing the Recreation Ground/North Parade Road.

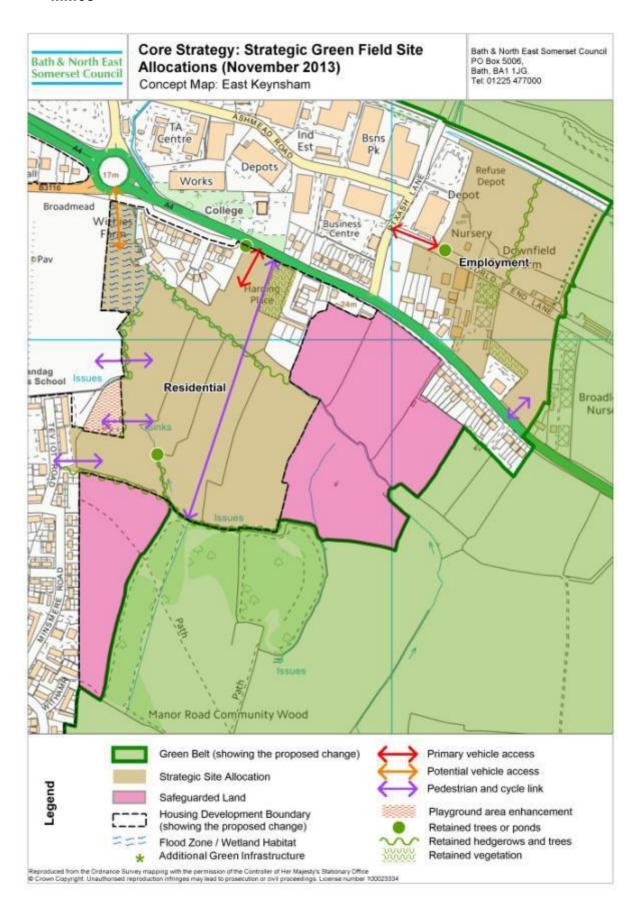


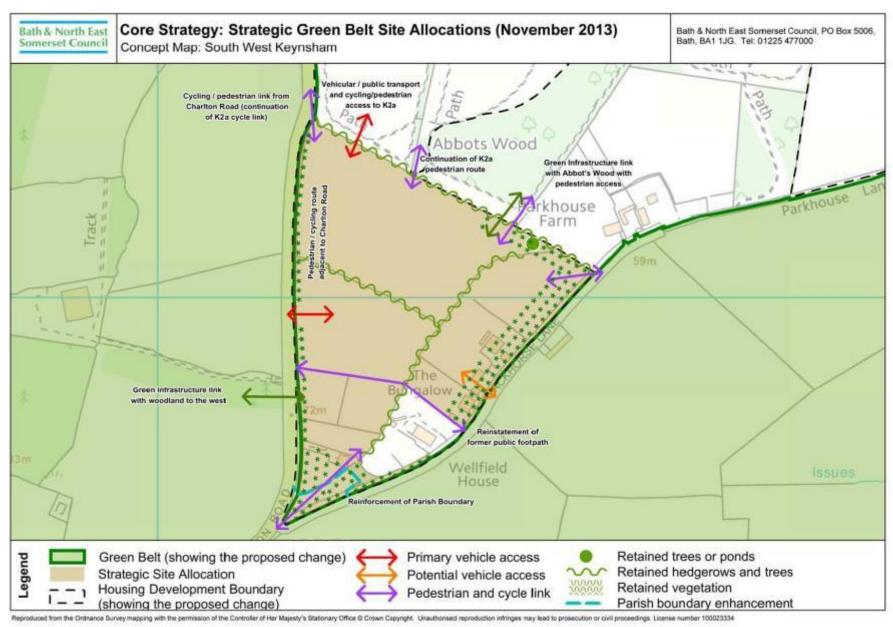


#### MM62 Diagram 12 amendments

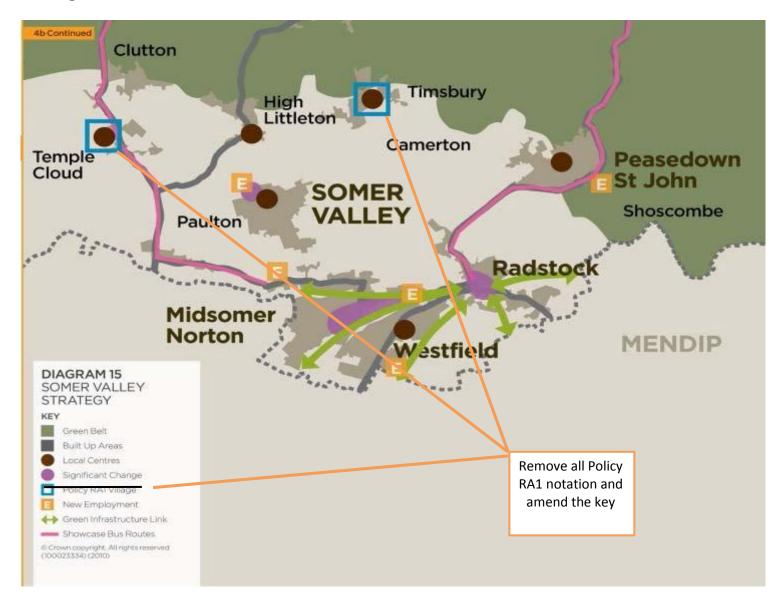


#### **MM68**

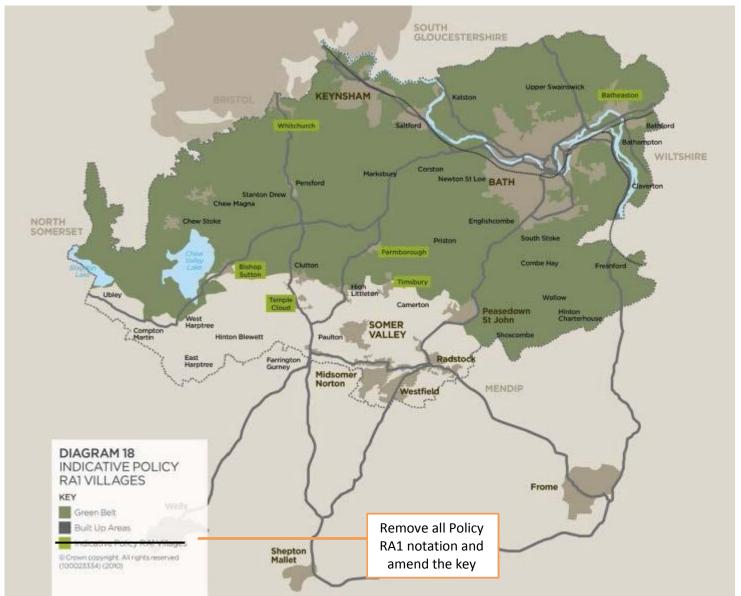




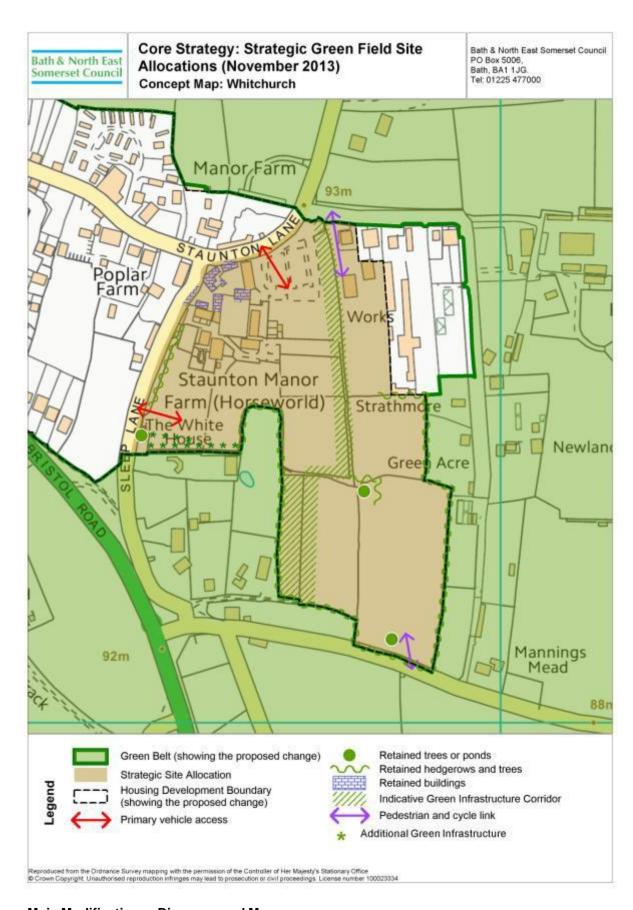
#### MM78 Diagram 15 amendments



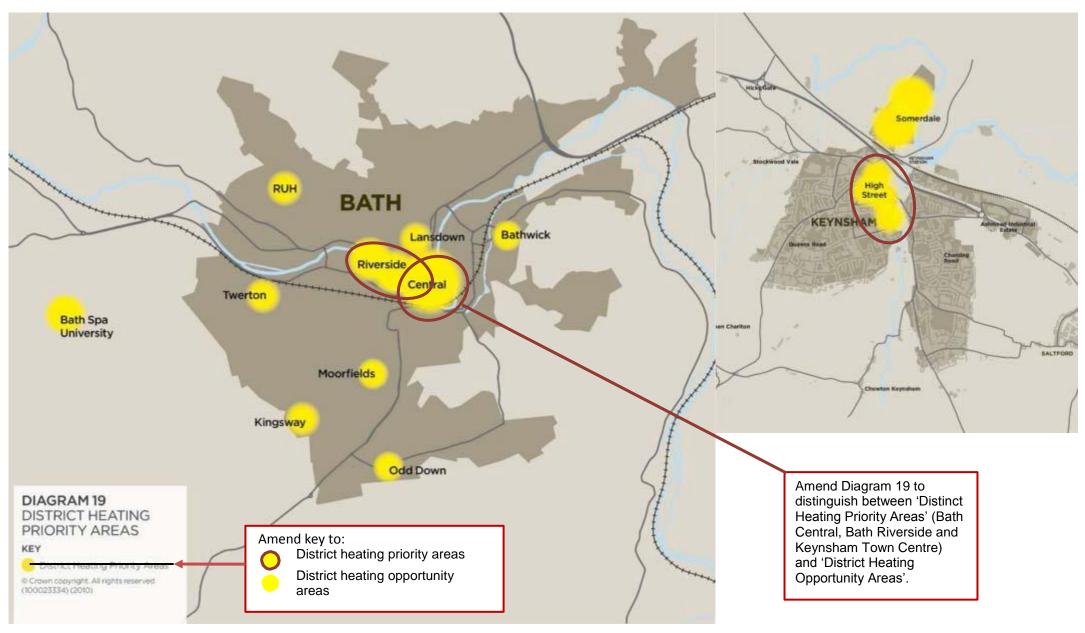
MM84 Diagram 18 amendments



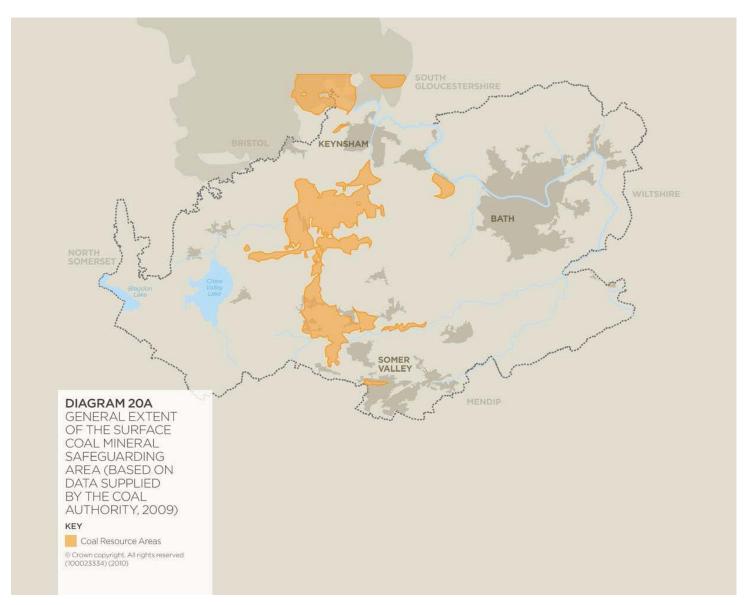
#### **MM96**



#### MM104 Diagram 19 amendments



#### MM116 New Diagram 20a



MM125 New Diagram 20b

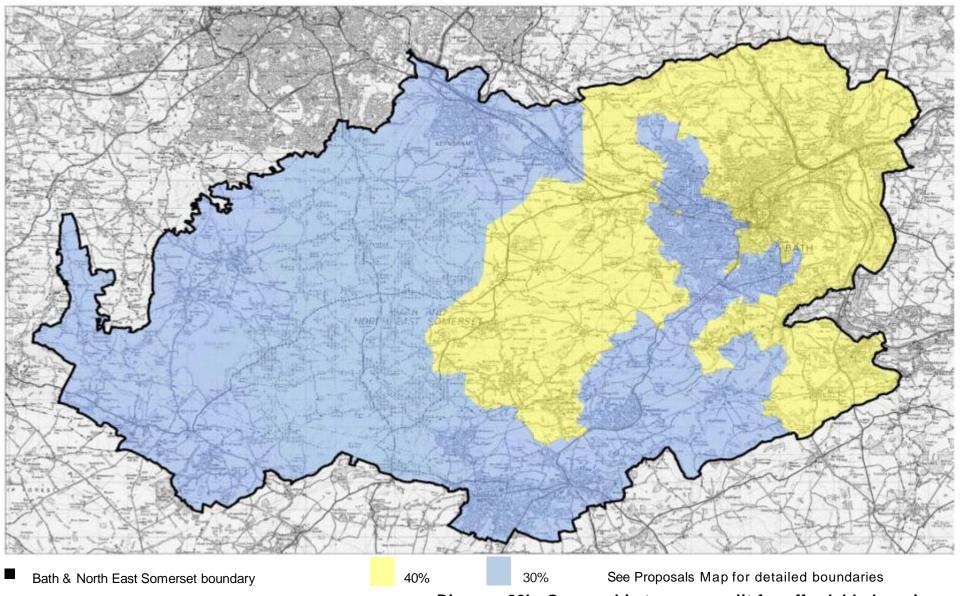
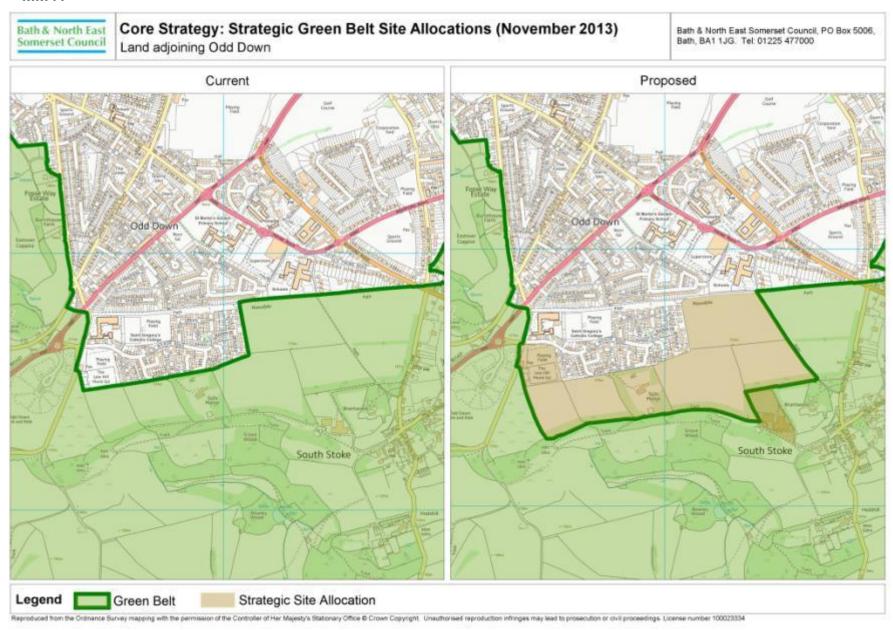


Diagram 20b: Geographic two-way split for affordable housing

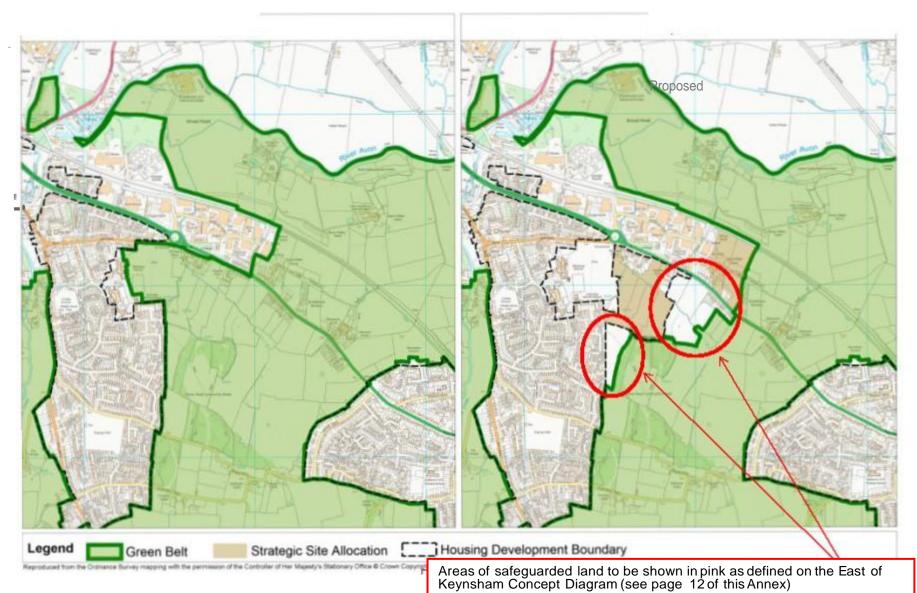
#### **Proposed amendments to the Policies Map**

#### **MM41**



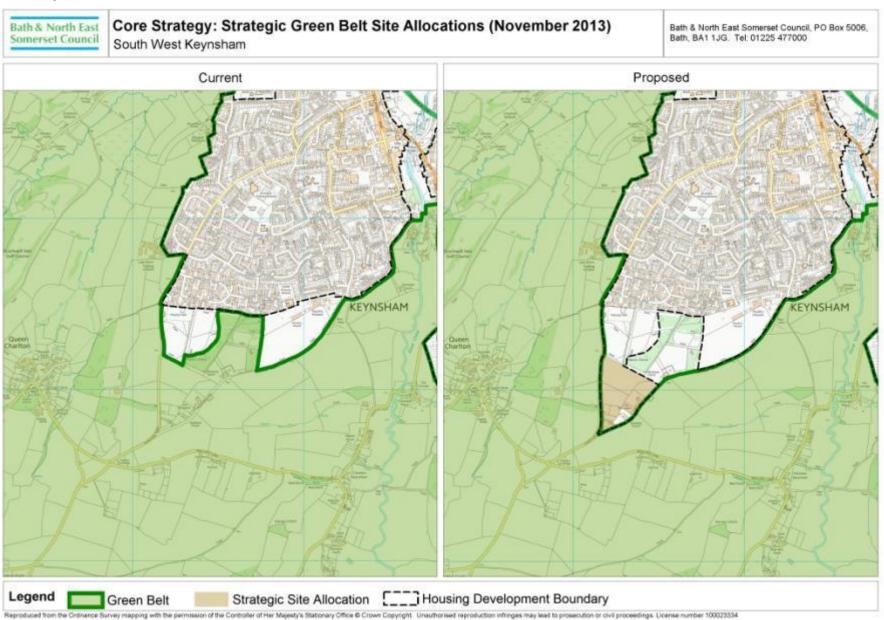
#### **Proposed amendments to the Policies Map**

#### **MM69**



#### **Proposed amendments to the Policies Map**

#### **MM73**



Annex: wain wodifications - טוagrams and waps

#### **MM97**

Bath & North East Somerset Council

# Core Strategy: Strategic Green Belt Site Allocations (November 2013) Land at Whitchurch

Bath & North East Somerset Council, PO Box 5006, Bath, BA1 1JG. Tel: 01225 477000

